

DEPARTMENT OF THE ARMY UNITED STATES ARMY INTELLIGENCE AND SECURITY COMMAND FREEDOM OF INFORMATION AND PRIVACY ACT OFFICE 2600 ERNIE PYLE STREET FORT MEADE, MD 20755-5995 tion/ April 15, 2025

Freedom of Information/ Privacy Office

Mr. John Greenewald Jr. The Black Vault Inc. 27305 West Live Oak Road Suite #1203 Castaic, California 91384

Dear Mr. Greenewald:

This is in further response to your Freedom of Information Act (FOIA) request of December 11, 2024 and supplements our letter of December 18, 2024.

Coordination with another element of our command has been completed and records returned to this office.

We have completed a declassification review in accordance with Executive Order (EO) 13526. As a result of our review, information has been sanitized from the records as it is currently and properly classified SECRET according to Sections 1.2(a)(2) and 1.4(c) of EO 13526. This information is exempt from the public disclosure provisions of the FOIA pursuant to Title 5 U.S. Code 552 (b)(1). A brief explanation of the applicable sections follows:

Section 1.2(a)(2) of EO 13526, provides that information shall be classified SECRET if its unauthorized disclosure reasonably could be expected to cause damage to the national security.

Section 1.4(c) of EO 13526, provides that information pertaining to intelligence activities, intelligence sources or methods, and cryptologic information shall be considered for classification protection.

Information has been withheld according to Title 5 U.S. Code 552 (b)(3) the statute invoked is 50 U.S.C. § 3024(i), which allows for the protection of intelligence sources and methods.

Information has been withheld that would result in an unwarranted invasion of the privacy rights of the individuals concerned. This information is exempt from public disclosure provisions of the FOIA pursuant to Title 5 U.S. Code 552 (b)(6) and (b)(7)(C).

In addition, information has been sanitized from the record that would reveal sensitive investigative methods and techniques. This information is exempt from public disclosure pursuant to Title 5 U.S. Code 552 (b)(7)(E) of the FOIA. The significant and legitimate governmental purpose to be served by withholding is that a viable and effective intelligence investigative capability's dependent upon protection of sensitive investigative methodologies.

The withholding of the information described above is a partial denial of your request. This denial is made on behalf of Major General Timothy D. Brown, Commanding, U.S. Army Intelligence and Security Command, who is the Initial Denial Authority for Army intelligence investigative and security records under the Freedom of Information Act and may be appealed to the Secretary of the Army. If you decide to appeal at this time, your appeal must be post marked no later than 90 calendar days from the date of our letter. After the 90-day period, the case may be considered closed; however, such closure does not preclude you from filing litigation in the courts. You should state the basis for your disagreement with the response and you should provide justification for reconsideration of the denial. An appeal may not serve as a request for additional or new information. An appeal may only address information denied in this response. Your appeal is to be made to this office to the listed address for forwarding, as appropriate, to the Secretary of the Army, Office of the General Counsel.

Commander

U.S. Army Intelligence and Security Command Freedom of Information/Privacy Office (APPEAL) 2600 Ernie Pyle Street, Room 3S02-B Fort George G. Meade, Maryland 20755-5995

There are no assessable FOIA fees for processing this request.

If you have any questions regarding this action, feel free to contact this office at 1-866-548-5651, or email the INSCOM FOIA office at:

usarmymeadeusacicmbxinscomfoiaservicecenter@army.mil and refer to case #0034F-25. You may also contact the Public Liaison, Ms. Andrica Dickerson, for any further assistance and to discuss any aspect of your request at (571) 515-0306 or at her email address:

<u>usarmy.belvoir.hqda-oaaahs.mbx.rmda-foia-public-liaison@army.mil</u>. Additionally, you may contact the Office of Government Information Services (OGIS) at the National Archives and Records Administration to inquire about the FOIA mediation services they offer. The contact information for OGIS is as follows: Office of Government Information Services, National Archives and Records Administration, 8601 Adelphi Road-OGIS, College Park, Maryland 20740-6001, email at <u>ogis@nara.gov</u>, telephone at 202-741-5700; toll free at 1-877-684-6448; or facsimile at 202-741-5769.

Sincerely,

HEATON.MICHAEL, Digitally signed by HEATON.MICHAEL.TODD.116092 TODD.1160922075 Date: 2025.04.15 10:42:44 -04'00'

Michael T. Heaton GG-15, Director Freedom of Information/Privacy Office

Enclosure

Explanation of FOIA/PA Exemptions

Subsections of Title 5, United States Code, Section 552

(b)(1) (A) Specifically authorized under criteria established by an Executive order to be kept secret in the interest of national defense or foreign policy and (B) are in fact properly classified to such Executive order;

(b)(2) Related solely to the internal personnel rules and practices of an agency;

(b)(3) Specifically exempted from disclosure by statute (other than section 552b of this title), provided that such statute(A) requires that the matters be withheld from the public in such a manner as to leave no discretion on issue, or (B) establishes particular criteria for withholding or refers to particular types of matters to be withheld;

(b)(4) Trade secrets and commercial or financial information obtained from a person and privileged or confidential; (b)(5) Inter-agency or intra-agency memorandums or letters which would not be available by law to a party other than an agency in litigation with the agency;

(b)(6) Personnel and medical files and similar files the disclosure of which would constitute a clearly unwarranted invasion of personal privacy;

(b)(7) records or information compiled for law enforcement purposes, but only to the extent that the production of such law enforcement records or information (A) could be reasonably be expected to interfere with enforcement proceedings, (B) would deprive a person of a right to a fair trial or an impartial adjudication, (C) could be reasonably expected to constitute an unwarranted invasion of personal privacy, (D) could reasonably be expected to disclose the identity of confidential source, including a State, local, or foreign agency or authority or any private institution which furnished information on a confidential basis, and, in the case of record or information compiled by a criminal law enforcement authority in the course of a criminal investigation, or by an agency conducting a lawful national security intelligence investigation, information furnished by a confidential source, (E) would disclose techniques and procedures for law enforcement investigations or prosecutions, or would disclose guidelines for law enforcement investigations or prosecutions, or would disclose guidelines for law enforcement investigations or prosecutions, or would disclose guidelines for law enforcement investigations or prosecutions, or would disclose guidelines for law enforcement investigations or prosecutions if such disclosure could reasonably be expected to risk circumvention of the law, or (F) could reasonably be expected to endanger the life or physical safety of any individual; (b)(8) contained in or related to examination, operating, or condition reports prepared by, on behalf of, or for the use of an agency responsible for the regulation or supervision of financial institutions; or

(b)(9) Geological and geophysical information and data, including maps, concerning wells.

Subsections of Title 5, United States Code, Section 552a

(d)(5) Information compiled in reasonable anticipation of a civil action proceeding;

(j)(2) Material reporting investigative efforts pertaining to the enforcement of criminal law including efforts to prevent, control, or reduce crime or apprehend criminals;

(k)(1) Information which is currently and properly classified pursuant to an Executive order in the interest of the national defense or foreign policy, for example, information involving intelligence sources or methods;

(k)(2) investigatory material compiled for law enforcement purposes, other than criminal, which did not result in loss of a right, benefit or privilege under Federal programs, or which would identify a source who furnished information pursuant to a promise that his/her identity would be held in confidence;

(k)(3) Material maintained in connection with providing protective services to the President of the United States or any other individual pursuant to the authority of Title 18, United States Code, Section 3056;

(k)(4) Required by statute to be maintained and used solely as statistical records;

(k)(5) Investigatory material compiled solely for the purpose of determining suitability, eligibility, or qualifications for Federal civilian employment or for access to classified information, the disclosure of which would reveal the identity of the person who furnished information pursuant to a promise that his/her identity would be held in confidence;

(k)(6) Testing or examination material used to determine individual qualifications for appointment or promotion in Federal Government service the release of which would compromise the testing or examination process;

(k)(7) Material used to determine potential for promotion in the armed services, the disclosure of which would reveal the identity of the person who furnished the material pursuant to a promise that his/her identity would be held in confidence.

This document is made available through the declassification efforts and research of John Greenewald, Jr., creator of:



The Black Vault is the largest online Freedom of Information Act (FOIA) document clearinghouse in the world. The research efforts here are responsible for the declassification of hundreds of thousands of pages released by the U.S. Government & Military.

Discover the Truth at: http://www.theblackvault.com

IT IS NOT REASONABLE TO SEGREGATE MEANINGFUL PORTIONS OF THE RECORD FOR RELEASE.

INFORMATION HAS BEEN WITHHELD IN ITS ENTIRETY IN ACCORDANCE WITH THE FOLLOWING EXEMPTIONS(S):

b1

b1 b3

4. (Field Comment) (U) Federal Aviation Administration (FAA) requires registration of all commercial UAS. The FAA also requires registration for all personal UAS weighing 250 grams or more. The Mavic Air 2 and the Phantom 4 Pro V2 weigh more than 250 grams. These sUAS maintain the capability of gathering video and signal data from a significant distance.



IT IS NOT REASONABLE TO SEGREGATE MEANINGFUL PORTIONS OF THE RECORD FOR RELEASE.

INFORMATION HAS BEEN WITHHELD IN ITS ENTIRETY IN ACCORDANCE WITH THE FOLLOWING EXEMPTIONS(S):

b1

IT IS NOT REASONABLE TO SEGREGATE MEANINGFUL PORTIONS OF THE RECORD FOR RELEASE.

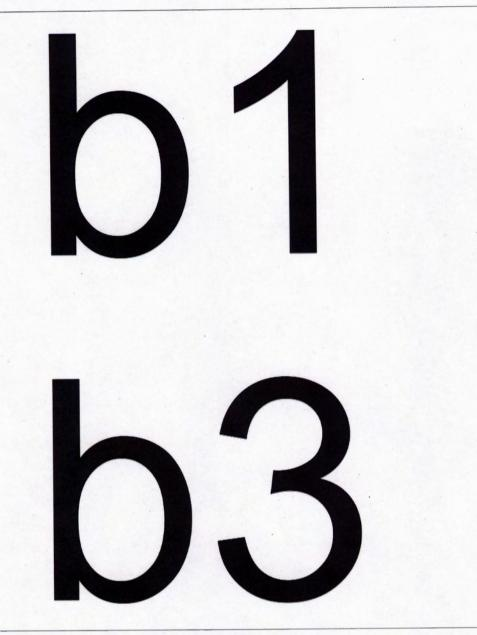
INFORMATION HAS BEEN WITHHELD IN ITS ENTIRETY IN ACCORDANCE WITH THE FOLLOWING EXEMPTIONS(S):

b3 ·

IT IS NOT REASONABLE TO SEGREGATE MEANINGFUL PORTIONS OF THE RECORD FOR RELEASE.

INFORMATION HAS BEEN WITHHELD IN ITS ENTIRETY IN ACCORDANCE WITH THE FOLLOWING EXEMPTIONS(S):

b1

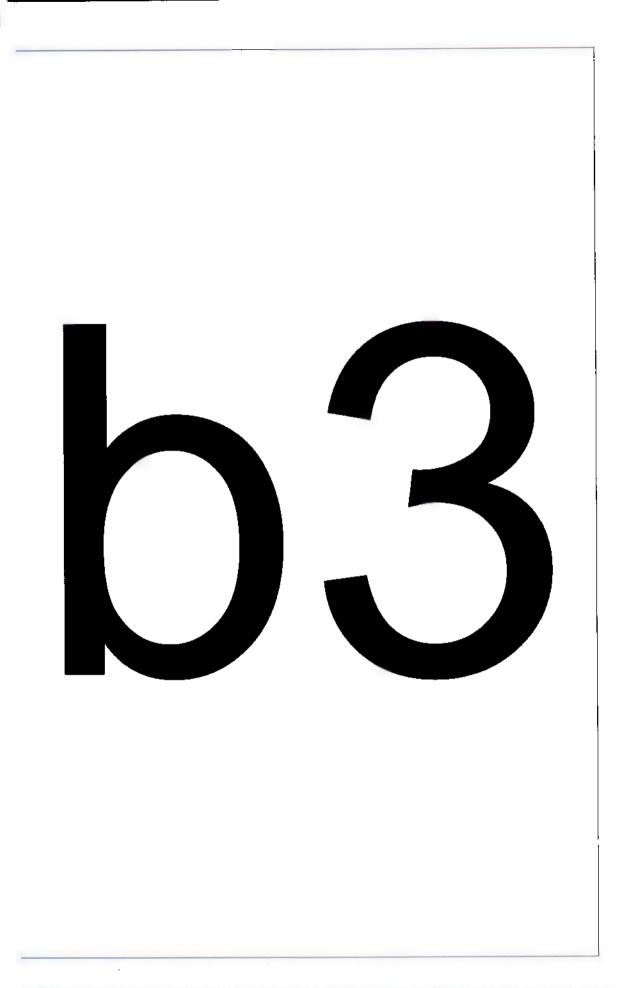


7. (U//FOUO) Federal Aviation Administration (FAA) requires registration of all commercial UAS. The FAA also requires registration for all personal UAS weighing 250 grams or more. The Mavic Air 2 and the Phantom 4 Pro V2, weigh more than 250 grams. These s-UAS maintain the capability of gathering video and signal data from a significant distance.

8. (U) Source A is available for recontact about information in this report.







WARNING: (U) THIS IS AN INFORMATION REPORT, NOT FINALLY EVALUATED

IT IS NOT REASONABLE TO SEGREGATE MEANINGFUL PORTIONS OF THE RECORD FOR RELEASE.

INFORMATION HAS BEEN WITHHELD IN ITS ENTIRETY IN ACCORDANCE WITH THE FOLLOWING EXEMPTIONS(S):

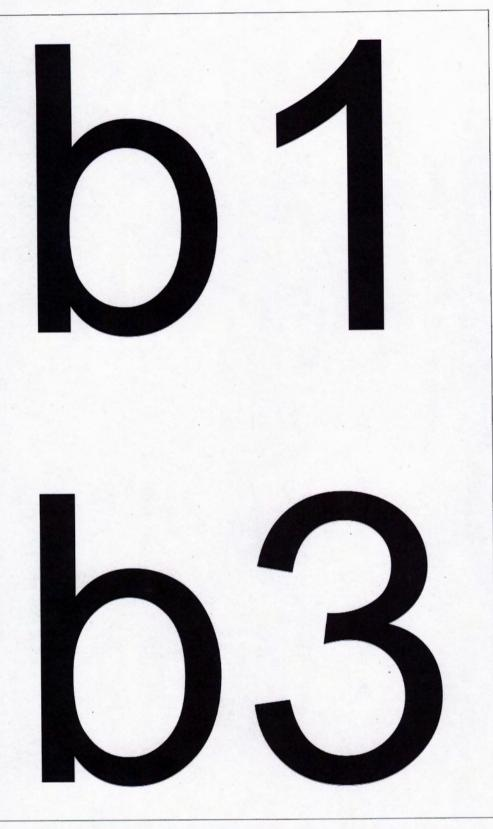
IT IS NOT REASONABLE TO SEGREGATE MEANINGFUL PORTIONS OF THE RECORD FOR RELEASE.

INFORMATION HAS BEEN WITHHELD IN ITS ENTIRETY IN ACCORDANCE WITH THE FOLLOWING EXEMPTIONS(S):

b1

b3

.



5. (U//FOUO) WVA is located within a 5-mile landing pattern of Albany International Airport requiring UAP operators to receive special permission for flying. Furthermore, WVA is designated as a National Security UAP Flight Restricted Zone, which prohibits the overflight of UAPs at any altitude between ground level and 400 feet. There is a recreational flyer fixed-site just north of WVA where hobbyists have permission to fly UAPs up to an altitude of 400 feet.

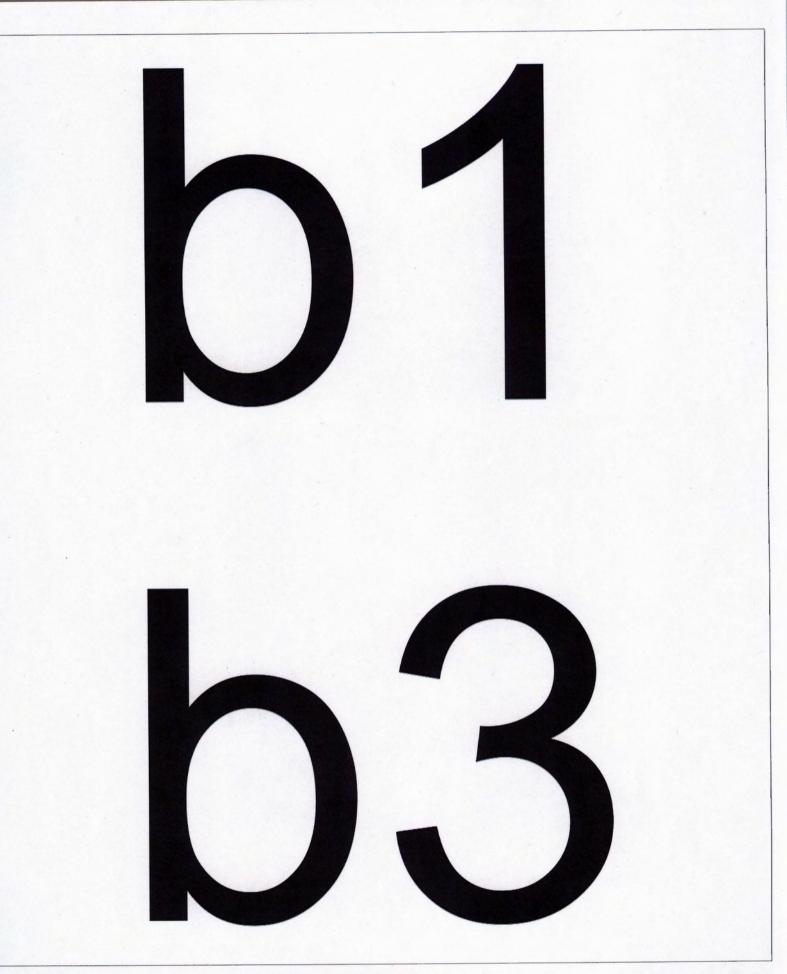
IT IS NOT REASONABLE TO SEGREGATE MEANINGFUL PORTIONS OF THE RECORD FOR RELEASE.

INFORMATION HAS BEEN WITHHELD IN ITS ENTIRETY IN ACCORDANCE WITH THE FOLLOWING EXEMPTIONS(S):

IT IS NOT REASONABLE TO SEGREGATE MEANINGFUL PORTIONS OF THE RECORD FOR RELEASE.

INFORMATION HAS BEEN WITHHELD IN ITS ENTIRETY IN ACCORDANCE WITH THE FOLLOWING EXEMPTIONS(S):

b1



4. (Field Comment) (U) According to publicly available information, the FBR is an unmoderated and unreflected cylindrical assembly of

IT IS NOT REASONABLE TO SEGREGATE MEANINGFUL PORTIONS OF THE RECORD FOR RELEASE.

INFORMATION HAS BEEN WITHHELD IN ITS ENTIRETY IN ACCORDANCE WITH THE FOLLOWING EXEMPTIONS(S):


b1

INSTR: (U) U.S. YES 1.

PREP: (U) 2C5789; 2C8826.

JOINT REP: (U) None.

DATE OF ACQUISITION: (U//FOUO) 20230210; USA, White Sands Missile Range



IT IS NOT REASONABLE TO SEGREGATE MEANINGFUL PORTIONS OF THE RECORD FOR RELEASE.

INFORMATION HAS BEEN WITHHELD IN ITS ENTIRETY IN ACCORDANCE WITH THE FOLLOWING EXEMPTIONS(S):

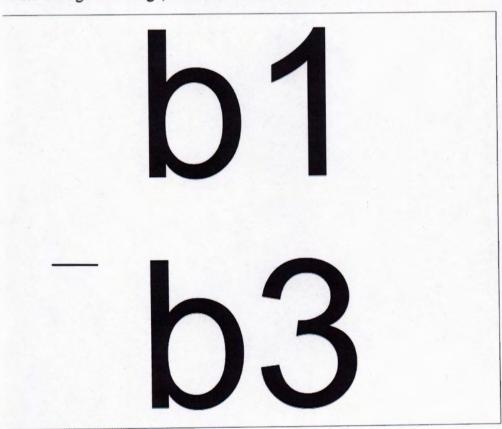
IT IS NOT REASONABLE TO SEGREGATE MEANINGFUL PORTIONS OF THE RECORD FOR RELEASE.

INFORMATION HAS BEEN WITHHELD IN ITS ENTIRETY IN ACCORDANCE WITH THE FOLLOWING EXEMPTIONS(S):

b1

n:3

5. (U//FOUO) The DJI Phantom 4 manual states that DJI products or applications may automatically or manually upload date to DJI servers. Such data includes flight telemetry logs, operational records, personal data, location, and device serial numbers. When combined, this data allows DJI to identify unique users and construct a digital footprint. the disclaimer and safety guidelines manual that ship with DJI products explained the DJI can disclose data to DJI agents and contractors who may use the data on DJI's behalf. For additional information reference DJI Disclaimer and Safety Guidelines Data Storage and Usage; Date of Publication: 2016-10-01.

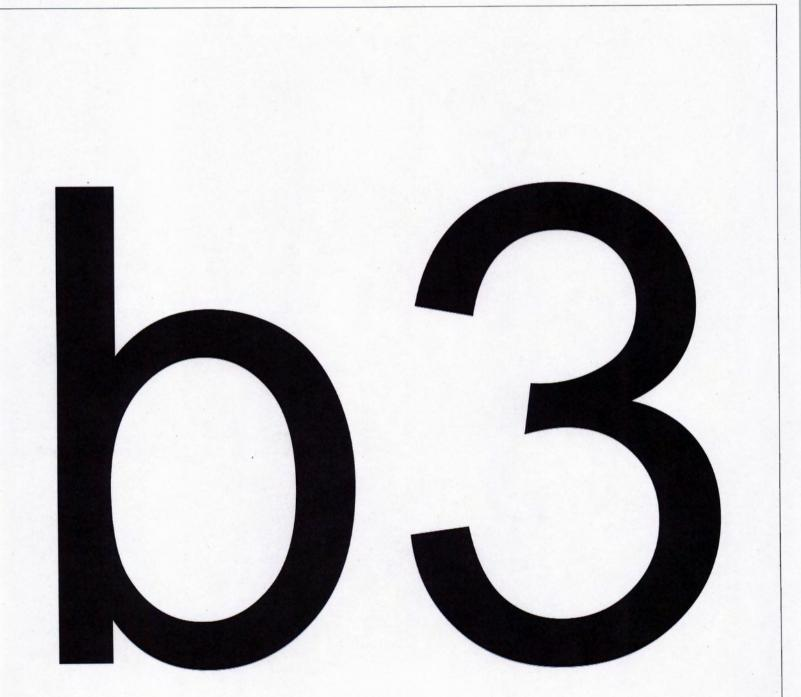


8. (U) The Federal Aviation Administration (FAA) requires registration of all commercial UAS. The FAA also requires registration for all personal UAS weighing in excess of 250 grams.

The DJI FPV UAS described in this report weighs 795 grams.

b3	
b3	
	b3

10. (U) b3 is available for recontact about information in this report.



IT IS NOT REASONABLE TO SEGREGATE MEANINGFUL PORTIONS OF THE RECORD FOR RELEASE.

INFORMATION HAS BEEN WITHHELD IN ITS ENTIRETY IN ACCORDANCE WITH THE FOLLOWING EXEMPTIONS(S):


IT IS NOT REASONABLE TO SEGREGATE MEANINGFUL PORTIONS OF THE RECORD FOR RELEASE.

INFORMATION HAS BEEN WITHHELD IN ITS ENTIRETY IN ACCORDANCE WITH THE FOLLOWING EXEMPTIONS(S):

b1



4. (U//FOUO) The DJI Phantom 4 manual states that DJI products or applications may automatically or manually upload data to DJI servers. Such data include flight telemetry logs, operational records, personal data, location, and device serial numbers, among others. When combined, this data allows DJI to identify unique users and construct a digital footprint. The disclaimer and safety guidelines manual that ship with DJI products explained that DJI can disclose the data to DJI agents and contractors who may use the data on DJI's behalf. For additional information reference the DJI Disclaimer and Safety Guidelines Data Storage and Usage; Date of Publication: 2016-10-01.



6. (U//FOUO) WSMR utilizes the Windtalker UAS Sensor and the Low Altitude Surveillance Platform (LASP) to detect UAS violations of WSMR airspace. The Windtalker UAS Sensor detects and locates UAS and their pilots within a range of 35+ kilometers. The LASP is an Aeroscope Da-Jiang Innovations (DJI); Da-Jiang is Chinese for "Great Frontier" sensor. The LASP only detects DJI brand UASs. The Aeroscope sensor WSMR utilizes has been retrofitted and firewalled to ensure data from the sensor is not shared through DJI firmware connections with nefarious sources. All UAS incursion data was derived from these systems; to include the provided MGRS.


7. (U) Federal Aviation Administration (FAA) requires registration of all commercial UAS. The FAA also requires registration for all personal UAS weighing 250 grams or more. The Mavic Air 2, the Phantom 4 Pro V2, and the weigh more than 250 grams. These UAS maintain the capability of gathering video and signal data from a significant distance.

8. (U//FOUO) R-5107B is an area of restricted air space controlled by the WSMR Senior Commander and not the Federal Aviation Administration. This airspace is marked as restricted on publicly available airspace maps.



10. (U//FOUO) All of the UAS incursions identified within the context of this report appeared to be self-piloted without the use of advanced software or GPS mapping tools.

11. (Field Comment) (U) b3 is available for recontact about information in this report.



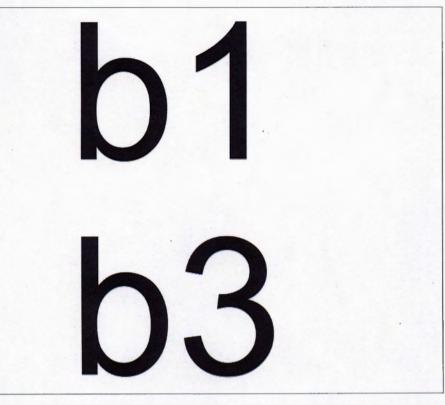
IT IS NOT REASONABLE TO SEGREGATE MEANINGFUL PORTIONS OF THE RECORD FOR RELEASE.

INFORMATION HAS BEEN WITHHELD IN ITS ENTIRETY IN ACCORDANCE WITH THE FOLLOWING EXEMPTIONS(S):

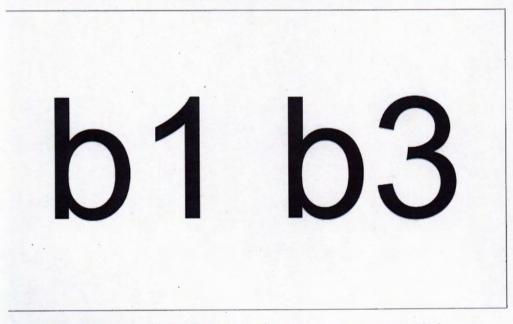
IT IS NOT REASONABLE TO SEGREGATE MEANINGFUL PORTIONS OF THE RECORD FOR RELEASE.

INFORMATION HAS BEEN WITHHELD IN ITS ENTIRETY IN ACCORDANCE WITH THE FOLLOWING EXEMPTIONS(S):

b1



2. (Field Comment) (U//FOUO) WSMR utilizes the Windtalker UAS Sensor and the Low Altitude Surveillance Platform (LASP) to detect UAS violations of WSMR airspace. The Windtalker UAS Sensor detects and locates UAS and their pilots within a range of 35+ kilometers. The LASP is an Aeroscope Da-Jiang Innovations (DJI); Da-Jiang is Chinese for "Great Frontier" sensor. The LASP only detects DJI brand UASs. The Aeroscope sensor WSMR utilizes has been retrofitted and firewalled to ensure data from the sensor is not shared through DJI firmware connections with nefarious sources. All UAS incursion data was derived from these systems; to include the provided MGRS.



6. (Field Comment) (U//FOUO) R-5107B is an area of restricted air space controlled by the WSMR Senior Commander and not the Federal Aviation Administration. This airspace is marked as restricted on publicly available airspace maps.

b1 b3

8. (U) Federal Aviation Administration (FAA) requires registration of all commercial UAS. The FAA also requires registration for all personal UAS weighing 250 grams or more. The Mavic Air 2, the Phantom 4 Pro V2, and the weigh more than 250 grams. These sUAS maintain the capability of gathering video and signal data from a significant distance.



10. (U//FOUO) The DJI Phantom 4 manual states that DJI products or applications may automatically or manually upload data to DJI servers. Such data include flight telemetry logs, operational records, personal data, location, and device serial numbers, among others. When combined, this data allows DJI to identify unique users and construct a digital footprint. The disclaimer and safety guidelines manual that ship with DJI products explained that DJI can disclose the data to DJI agents and contractors who may use the data on DJI's behalf. For additional information reference the DJI Disclaimer and Safety Guidelines Data Storage and Usage; Date of Publication: 2016-10-01.



12. (U) b3 is available for recontact about information in this report.

TOPIC: (U) CINT; FINT.

FUNCTIONAL CODE: (U) IFC200F; IFC200G; IFC200B; IFC200A.

IT IS NOT REASONABLE TO SEGREGATE MEANINGFUL PORTIONS OF THE RECORD FOR RELEASE.

INFORMATION HAS BEEN WITHHELD IN ITS ENTIRETY IN ACCORDANCE WITH THE FOLLOWING EXEMPTIONS(S):

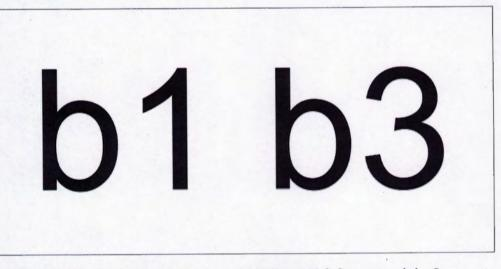
IT IS NOT REASONABLE TO SEGREGATE MEANINGFUL PORTIONS OF THE RECORD FOR RELEASE.

INFORMATION HAS BEEN WITHHELD IN ITS ENTIRETY IN ACCORDANCE WITH THE FOLLOWING EXEMPTIONS(S):

b1

b1 b3

3. (U//FOUO) The DJI Phantom 4 manual states that DJI products or applications may automatically or manually upload data to DJI servers. Such data include flight telemetry logs, operational records, personal data, location, and device serial numbers, among others. When combined, this data allows DJI to identify unique users and construct a digital footprint. The disclaimer and safety guidelines manual that ship with DJI products explained that DJI can disclose the data to DJI agents and contractors who may use the data on DJI's behalf. For additional information reference the DJI Disclaimer and Safety Guidelines Data Storage and Usage; Date of Publication: 2016-10-01.



5. (U//FOUO) WSMR utilizes the Windtalker UAS Sensor and the Low Altitude Surveillance Platform (LASP) to detect UAS violations of WSMR airspace. The Windtalker UAS Sensor detects and locates UAS and their pilots within a range of 35+ kilometers. The LASP is an Aeroscope Da-Jiang Innovations (DJI); Da-Jiang is Chinese for "Great Frontier" sensor. The LASP only detects DJI brand UASs. The Aeroscope sensor WSMR utilizes has been retrofitted and firewalled to ensure data from the sensor is not shared through DJI firmware connections with nefarious sources. All UAS incursion data was derived from these systems; to include the provided MGRS.

6. (U) Federal Aviation Administration (FAA) requires registration of all commercial UAS. The FAA also requires registration for all personal UAS weighing 250 grams or more. The Mavic Air 2, the Phantom 4 Pro V2, and the weigh more than 250 grams. These UAS maintain the capability of gathering video and signal data from a significant

D--- 10

distance.


7. (U//FOUO) R-5107B is an area of restricted air space controlled by the WSMR Senior Commander and not the Federal Aviation Administration. This airspace is marked as restricted on publicly available airspace maps.

8. (U//FOUO) The Bataan Memorial Death March is a recreational event which occurs annually at WSMR. The Bataan Memorial Death March is a 26.2 mile march created to memorialize the the personnel who were forced to march as a prisoner of war (POW) while defending the Philippines in World War II (WWII).

b1 b3

10. (U//FOUO) All of the UAS incursions identified within the context of this report appeared to be self-piloted without the use of advanced software or GPS mapping tools.

11. (Field Comment) (U) b3 is available for recontact about information in this report.



IT IS NOT REASONABLE TO SEGREGATE MEANINGFUL PORTIONS OF THE RECORD FOR RELEASE.

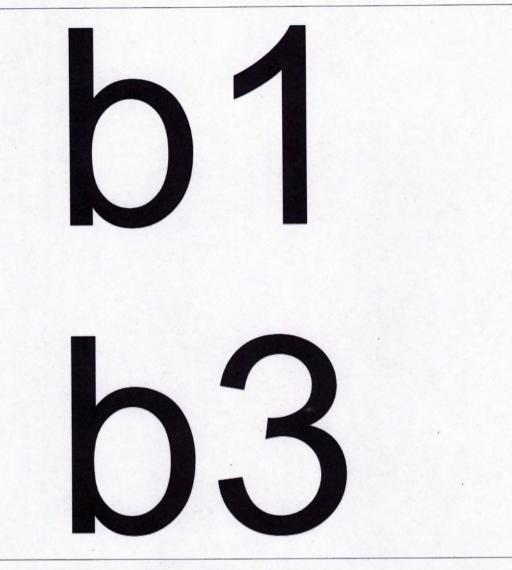
INFORMATION HAS BEEN WITHHELD IN ITS ENTIRETY IN ACCORDANCE WITH THE FOLLOWING EXEMPTIONS(S):

DELETED PAGES INFORMATION SHEET

IT IS NOT REASONABLE TO SEGREGATE MEANINGFUL PORTIONS OF THE RECORD FOR RELEASE.

INFORMATION HAS BEEN WITHHELD IN ITS ENTIRETY IN ACCORDANCE WITH THE FOLLOWING EXEMPTIONS(S):

b1



3. (Field Comment) (U//FOUO) The entirety of WSMR is restricted airspace for any and all air traffic. FAA compliant UASs will not enter FAA restricted air-space without modification to internal command and control programming.

4. (U) MGRS coordinates were provided by sources, in addition to Google Earth and Hawg-Ops.



DELETED PAGES INFORMATION SHEET

IT IS NOT REASONABLE TO SEGREGATE MEANINGFUL PORTIONS OF THE RECORD FOR RELEASE.

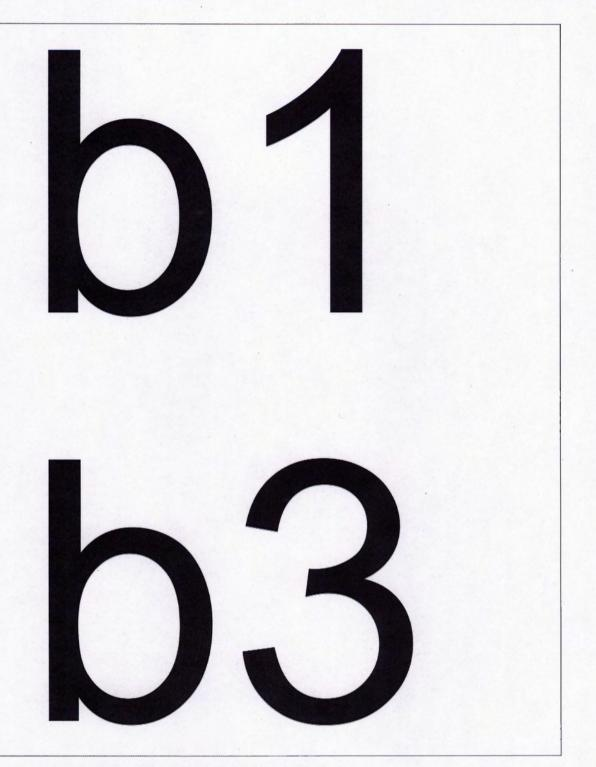
INFORMATION HAS BEEN WITHHELD IN ITS ENTIRETY IN ACCORDANCE WITH THE FOLLOWING EXEMPTIONS(S):

DELETED PAGES INFORMATION SHEET

IT IS NOT REASONABLE TO SEGREGATE MEANINGFUL PORTIONS OF THE RECORD FOR RELEASE.

INFORMATION HAS BEEN WITHHELD IN ITS ENTIRETY IN ACCORDANCE WITH THE FOLLOWING EXEMPTIONS(S):

b1



4. (U//FOUO) The DJI Phantom 4 manual states that DJI products or applications may automatically or manually upload data to DJI servers. Such data include flight telemetry logs, operational records, personal data, location, and device serial numbers, among others. When combined, this data allows DJI to identify unique users and construct a digital footprint. The disclaimer and safety guidelines manual that ship with DJI products explained that DJI can disclose the data to DJI agents and contractors who may use the data on DJI's behalf. For additional information reference the DJI Disclaimer and Safety Guidelines Data Storage and Usage; Date of Publication: 2016-10-01.


b1 b3

6. (U//FOUO) WSMR utilizes the Windtalker UAS Sensor and the Low Altitude Surveillance Platform (LASP) to detect UAS violations of WSMR airspace. The Windtalker UAS Sensor detects and locates UAS and their pilots within a range of 35+ kilometers. The LASP is an Aeroscope Da-Jiang Innovations (DJI); Da-Jiang is Chinese for "Great Frontier" sensor. The LASP only detects DJI brand UASs. The Aeroscope sensor WSMR utilizes has been retrofitted and firewalled to ensure data from the sensor is not shared through DJI firmware connections with nefarious sources. All UAS incursion data was derived from these systems; to include the provided MGRS.

7. (U) Federal Aviation Administration (FAA) requires registration of all commercial UAS. The FAA also requires registration for all personal UAS weighing 250 grams or more. The Mavic Air S, Mavic Air 2, the DJI manufactured FPV, weigh more than 250 grams. These UAS maintain the capability of gathering video and signal data from a significant distance.

8. (U//FOUO) R-5107B is an area of restricted air space controlled by the WSMR Senior Commander and not the Federal Aviation Administration. This airspace is marked as restricted on publicly available airspace maps.

9. (U//FOUO) All of the UAS incursions identified within the context of this report appeared to be self-piloted without the use of advanced software or GPS mapping tools.



DELETED PAGES INFORMATION SHEET

IT IS NOT REASONABLE TO SEGREGATE MEANINGFUL PORTIONS OF THE RECORD FOR RELEASE.

INFORMATION HAS BEEN WITHHELD IN ITS ENTIRETY IN ACCORDANCE WITH THE FOLLOWING EXEMPTIONS(S):



DEPARTMENT OF THE ARMY UNITED STATES COUNTERINTELLIGENCE COMMAND 2600 ERNIE PYLE STREET FORT GEORGE G. MEADE, MARYLAND 20755

ARMY COUNTERINTELLIGENCE CAP ACTIVITY REPORT (ACOP GENERATED)

(U) REPORT BY: (b)(6) & (b)(7)(c)	(U) DATE: 26 Sep 23
(U) PREPARER UNIT: GREAT LAKES FO (BDT)	(U) REPORT NO: (b)(6) & (b)(7)(c)
(U) CAP FILE NO: (b)(6) & (b)(7)(c)	(U) TOTAL CONTACTS (BY CAP FILE): 1
(U) CUSTOMER TYPE: National Intell/LE Agency	(U) ORGANIZATIONAL TITLE: b3 b3
(U) LEAD UNIT: GREAT LAKES FO (BDT)	(U) COMPANY/OMT:
(U) COVERING AGENT: N/A	
4 JOUNT EVECUTIVE CUMMADY: On 21 S	eptember 2023, Army Counterintelligence (ACI)

2. (U) ADMINISTRATIVE AND FINANCES:

Special Agents (SA) from the Great Lakes Field Office (GLFO), met with

a. (U) EVENT DATE, TYPE, AND POC INFO:

 Date: 21 Sep 23; Contact Type: CI Support to Critical Infrastructure (CISCI), Liaison; POC

 Name:
 (b)(6) & (b)(7)(c)

 POC Position or Occupation: ; POC Organization:
 b3

 POC Email Address: ; POC Phone: ; POC Address: ; POC Time in Position: .

b1

b3

b. (U) NO OF TARP PARTICIPANTS:

N/A; COMMENTS:

c. (U) MANHOURS: ACI Agents: 02; Meeting Hours Per Person: 03; Travel Hours Per Person: 06; Total Manhours: 18

CLASSIFIED BY: (b)(6) & (b)(7)(c) DERIVED FROM: US Army SCG dated 20170601 DECLASSIFY ON: 20481121

> Page 1 of 5 SECRET//ORCON/NOFORN b3 NATO

(U) REPORT NO: (b)(6) & (b)(7)(c)

d. (U) ESTIMATED TDY EXPENSES: TDY Expended Per Person: 0.00 USD; Total TDY Expended: 0.00 USD.

e. (U) ICF EXPENDED: N/A

3. (U) PRODUCTION: N/A

CIR: 000 IIR: 000 OPS LEADS/REFERRALS: 000 EXSUM: 000 OTHER: 000

4. (U) REPORT DETAILS:

STATUS:	TYPE:	DATE OF REPORT:	REPORT ID:	COMMENTS:

5. (S//NF) TARGET ISSUE/OPERATION: Unidentified Aerial Phenomena (UAP); CI Liaison

6. (SHNF) TAR	GET: b	1	b3	
---------------	--------	---	----	--

7. (U) TYPE OF TECHNOLOGY: b3

8. (U) MEETING PARTICIPANTS: GLFO: (b)(6) & (b)(7)(c) b3

9. (S//NF) TOPICS/ISSUES DISCUSSED: (S//NF) On 21 September 2023, Army Counterintelligence (ACI) Special Agents (SA) from the Great Lakes Field Office (GLFO), met

with		b3			
		(b)(7)(E) b1 b3	3		
	b1	unidentified aerial phenomena (UAP) b1		b1	and
future joint op	erations.				
(SHANF)	(b)(6) 8	& (b)(7)(c) b1	b3		
<u> </u>	(~/(~/~		relayed th	e informatio	on
previously pro	vided by	b3	(b)(6) & (b)(7)(c)	informed	them
of Army's con		b1	giver	their proxi	
		ly traveling through the	(b)(6) & (b)(7)(c) (b)(7)(E) b1 b3	said he	would
follow up with	particular in the second	b3	for further information.	(b)(6) & (b)(7)(c)	told
(b)(6) & (b)(7)(c)	there have	(h)/6) & (b)(7)(()	
receives the c	rew manifest	0)(0)		0)	
		Page 2 of 5			

SECRET //ORCON/NOFORN b3 NATO

bout those vessels in the past.
there was high LIAP activity detected over
anore was high or a dounty detected or of
(c) b3
asked to be notified if they received any lots in the area.
(7)(c) b3
up an upcoming joint operation focused on
)(c) b1
ation brief and determine if ACI would like to
ation brief and determine if ACI would like to he would talk with (b)(6) & (b)(7)(c) about coming
ation brief and determine if ACI would like to
ation brief and determine if ACI would like to
ation brief and determine if ACI would like to
ation brief and determine if ACI would like to

State University Army ROTC in the past, and recommended ACI talk with the head of the program. (b)(6) & (b)(7)(c) thanked (b)(6) & (b)(7)(c) for the information, and asked for a good point of contact.

10. (GUI) REMARKS/CONCERNS/REQUESTS MADE: GLFO requested to be notified of any UAP activity occurring within Ohio or Michigan.

11. (S/NF) PROMISES MADE: (b)(6) & (b)(7)(c) promised to attend a joint operation brief with (b)(6) & (b)(7)(c)

U 12. (S//NF) NEXT MEETING ARRANGEMENTS: TBD Comments: Next meeting will be the operation brief.

13. (U) AGENT COMMENTS: None.


14. (X//XX) TEAM CHIEF/OPS OFFICER COMMENTS:

Page 3 of 5 SECRET//ORCON/NOFORN b3 NATO

UNCLASSIFIED SECRET//ORCON/NOFORN b3 NATO

(U) REPORT NO: (b)(6) & (b)(7)(c)

15. (X//XX) SAIC/CDR COMMENTS:




Regraded UNCLASSIFIED on | 2/25/2025 by USAINSCOM FOI/PA Auth Encl 5, para 1-d, DOD 5200-01-V

UNCLASSIFIED SECRET//ORCON/NOFORN DB NATO

(U) REPORT NO: (b)(6) & (b)(7)(c)

16. (U) Attachments:



Regraded UNCLASSIFIED on | 2/25/2025 by USAINSCOM FOI/PA Auth Encl 5, para 1-d, DOD 5200-01-V1



DEPARTMENT OF THE ARMY UNITED STATES COUNTERINTELLIGENCE COMMAND 2600 ERNIE PYLE STREET FORT GEORGE G. MEADE, MARYLAND 20755

ARMY COUNTERINTELLIGENCE CAP ACTIVITY REPORT (ACOP GENERATED)

(U) REPORT BY: (b)(6) & (b)(7)(c)	(U) DATE: 12 Sep 23
(U) PREPARER UNIT: MOUNTAIN WEST (BSC)	RA (U) REPORT NO: (b)(6) & (b)(7)(c)
(U) CAP FILE NO: (b)(6) & (b)(7)(c)	(U) TOTAL CONTACTS (BY CAP FILE): 1
(U) CUSTOMER TYPE: Event	(U) ORGANIZATIONAL TITLE: Unidentified Anomalous Phenomenon
(U) LEAD UNIT: MOUNTAIN WEST RA (B	SC) (U) COMPANY/OMT: REGION 3 (NWR)
(U) COVERING AGENT: N/A	
1. (SUMF) EXECUTIVE SUMMARY:	E) b1 b3

2. (U) ADMINISTRATIVE AND FINANCES:

a. (U) EVENT DATE, TYPE, AND POC INFO:

b6

CLASSIFIED BY: 00(6) & (9)(7)(7) DERIVED FROM: US Army SCG dated 20170601 DECLASSIFY ON: 20481121

> Page 1 of 7 SECRET//ORCON/NOFORN 63 NATO

(U) REPORT NO: (b)(6) & (b)(7)(c)

b. (U) NO OF TARP PARTICIPANTS: N/A; COMMENTS:

c. (U) MANHOURS: ACI Agents: 02; Meeting Hours Per Person: 02; Travel Hours Per Person: 02; Total Manhours: 08

d. (U) ESTIMATED TDY EXPENSES: TDY Expended Per Person: 0.00 USD; Total TDY Expended: 0.00 USD.

e. (U) ICF EXPENDED: N/A

3. (X//XX) PRODUCTION:

CIR: 000 IIR: 000 OPS LEADS/REFERRALS: 000 EXSUM: 000 OTHER: 000 4. (U) REPORT DETAILS:

STATUS:	TYPE:	DATE OF REPORT:	REPORT ID:	COMMENTS:

5. (CUI) TARGET ISSUE/OPERATION: Unidentified Aerial Phenomena (UAP); b3 b3

6. (CUI) TARGET: None

7. (U) TYPE OF TECHNOLOGY: Not Applicable

8. (U) MEETING PARTICIPANTS: 1. (U) b6 UTTR b3

2. (U) (b)(6) & (b)(7)(c) MWRA

3. (U) (b)(6) & (b)(7)(c) MWRA

9. (SHNF) TOPICS/ISSUES DISCUSSED: a. (S	6//NF) b6	provided	MWRA historical
context of why UTTR b3 is involved in UAP identi	fication efforts.	b6	explained UTTR
b3 has been involved in UAP identification efforts		b1	and has
significantly increased their capability. Through the	use of	b3	they maintain

Page 2 of 7 SECRET//ORCON/NOFORN b3 NATO

(U) REPORT NO: (b)(6) & (b)(7)(c)

an overview o	of all airs	pace in		b3	This is p	rincipally do	ne for safety
reasons to	b3	- bernari	ions at	(b)(7)(E) b3	b3	i. Tha	t said, due
to increased	UAP sigh	ntings by		b3			team has
taken on the	mission	of suppor	ting UAP	identification efforts.	b6	is the prin	ciple point
of contact for	UAP eff	orts for t	53				

(1) (S4NF) Since beginning UAP identification efforts out of (b)(7)(C) b3 b6 noted they have discovered there is a large amount of "airborne" debris b1

(b)(7)(E) b1 b3 b6

(3) (CUI) b1 b3 are incapable of identifying elevation and can only provide a location. b1 b3 are able to somewhat provide a velocity of the item, but this is calculated based off an educated guess as to how fast the item is moving across the screen and not an actual data output of the radar system.

(4) (CUI)

D--- 00

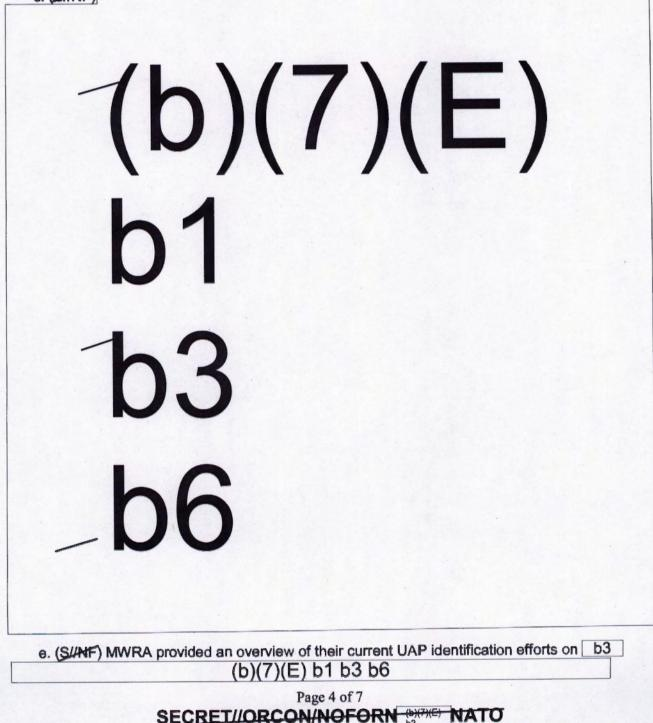
SECRET//ORCON/NOFORN

(U) REPORT NO: (b)(6) & (b)(7)(c)

(b)(7)(E) b3 where aircraft are involved in flight over the weekend or nighttime hours during testing. Data is not collected at periods in which the radar is not operational.

(5) (CHT) b6 is only able to observe and track objects within the range of their radars. The radar range includes b3 While Mr. Gardner can see a substantial range, they are unable to track point of origin or point of destinations for long range items that enter or exit his coverage area from the border. (Agent's Comment: MWRA requested a range map from b6 and is still pending receipt).

C. (SHAF)



(U) REPORT NO: (b)(6) & (b)(7)(c)
(b)(7)(E) b1 b3 MWRA identified they were looking to increase their capability of UAP identification efforts (b)(7)(E) b1 b3 (b)(7)(E) b1 b3 b6 identified he believed this was a great idea and would provide additional data points regarding UAP events.
f. (S//NF) MWRA asked what the best way was to coordinate with b3 regarding UAP activity. b6 offered himself as the primary point of contact and provided MWRA his b3 b6 identified (b)(7)(E) b1 b3 b6
provided MWRA the b3 supervisor desk number, b6 and identified MWRA should contact that if they were unable to get ahold of b6 MWRA asked if they could share this contact information with the b3 who would be on DPG from 14 to 24 September 2023 to support a test. b6 identified that was fine. He requested that MWRA or b3 provide the following information for any suspected UAP events:
(1) (U) Location: Lat/Long or MGRS.
(2) (U) Bearing or direction of travel.
(3) (U) Altitude if known.(4) (U) Time of sighting.
10. (U) REMARKS/CONCERNS/REQUESTS MADE: N/A
11. (U) PROMISES MADE: N/A
12. (CUI) NEXT MEETING ARRANGEMENTS: TBD Comments: MWRA will initiate contact with b6 as necessary to support UAP identification efforts.
13. (SUNF) AGENT COMMENTS: a. (SUNF) (b)(7)(E) b1 b3
/
Page 5 of 7

	SECRET//ORCON/NOFORN b3 NATO	
(U) REPORT NO:	(b)(6) & (b)(7)(c)	

(b)(7)(E) b1 b3

14. (X//XX) TEAM CHIEF/OPS OFFICER COMMENTS:


15. (X//XX) SAIC/CDR COMMENTS:

Page 6 of 7 SECRET//ORCON/NOFORN b3 NATO

UNCLASSIFIED SECRET//ORCON/NOFORN BY NATO

(U) REPORT NO: (b)(6) & (b)(7)(c)

16. (U) Attachments:



Regraded UNCLASSIFIED on | 2/25/2025 by USAINSCOM FOI/PA Auth Encl 5, para 1-d, DOD 5200-01-V

SECRET //ORCON/NOFORN



DEPARTMENT OF THE ARMY UNITED STATES COUNTERINTELLIGENCE COMMAND 2600 ERNIE PYLE STREET FORT GEORGE G. MEADE, MARYLAND 20755

ARMY COUNTERINTELLIGENCE CAP ACTIVITY REPORT (ACOP GENERATED)

(U) REPORT BY: (b)(6) & (b)(7)(c)	(U) DATE: 01 Jun 23
(U) PREPARER UNIT: MOUNTAIN WEST RA (BSC)	(U) REPORT NO: (b)(6) & (b)(7)(c)
(U) CAP FILE NO: (b)(6) & (b)(7)(c)	(U) TOTAL CONTACTS (BY CAP FILE): 3
(U) CUSTOMER TYPE: National Intell/LE Agency	(U) ORGANIZATIONAL TITLE: b3
(U) LEAD UNIT: MOUNTAIN WEST RA (BSC)	(U) COMPANY/OMT: MOUNTAIN WEST RA (BSC)
(U) COVERING AGENT: (b)(6) & (b)(7)(c)	

1. (SUNF) EXECUTIVE SUMMARY: (S//NF) On 18 May 2023, Mountain West Resident

Agency (MV)	VRA) met wi	in		D3			
		b3		•	to disc	cuss MWRA's intent	to
leverage Du	gway Provin	g Ground (DPG)	b1			Unidentified Aerial	
Phenomeno	n (UAP) ide	ntification during a b3	exercise	schedule	ed from	4 to 16 June 2023 a	nd
identify addi	tional areas	of mutual collaboration		b3		are both interested	in
results of	b1	in support of this ea	xercise.	b	3	and MWRA	
agreed that	due to a	b1	occu	rring on		b3	
b3	in Augus	t 2023, this would provi	de a good	venue te	o congr	egate resources to	
support UAF	^P identificatio	on efforts. Production: N	lone. Req	uired Fol	low-Up:	Establish a meeting	3
to review res	sults of	b1 for June :	2023 b3	testing	event a	nd establish a month	ly
working grou	up to plan fo	r collaborative UAP ide	ntification	efforts in	Augus	t 2023. Issues: None	•

2. (U) ADMINISTRATIVE AND FINANCES:

a. (U) EVENT DATE, TYPE, AND POC INFO:

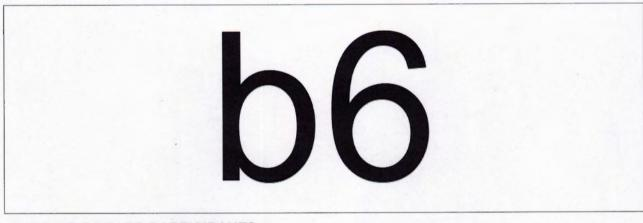
CLASSIFIED BY: (DH0) & (DH7Xc)

CLASSIFIED BY: (1978) DERIVED FROM: US Army SCG dated 20170601 DECLASSIFY ON: 20481121

> Page 1 of 5 SECRET//ORCON/NOFORN b3 NATO

UNCLASSIFIED SECRET//ORCON/NOFORN b3 NATO

(U) REPORT NO: (b)(6) & (b)(7)(c)



b. (U) NO OF TARP PARTICIPANTS: N/A; COMMENTS:

N/A; COMMENTS:

N/A; COMMENTS:

c. (U) MANHOURS: ACI Agents: 02; Meeting Hours Per Person: 02; Travel Hours Per Person: 00; Total Manhours: 04

d. (U) ESTIMATED TDY EXPENSES: TDY Expended Per Person: 0.00 USD; Total TDY Expended: 0.00 USD.


e. (U) ICF EXPENDED: N/A

3. (X//XX) PRODUCTION:

CIR: 000 IIR: 000 OPS LEADS/REFERRALS: 000 EXSUM: 000 OTHER: 000 4. (U) REPORT DETAILS:

STATUS:	TYPE:	DATE OF REPORT:	REPORT ID:	COMMENTS:

5. (X//XX) TARGET ISSUE/OPERATION: Unidentified Aerial Phenomena (UAP)



Regraded UNCLASSIFIED on | 2/25/2025 by USAINSCOM FOI/PA Auth Encl 5, para 1-d, DOD 5200-01-\

(U) REPORT NO: (b)(6) & (b)(7)(c)

6. (X//XX) TARGET: None

7. (U) TYPE OF TECHNOLOGY: Not Applicable

8. (U) MEETING PARTICIPANTS: 1. (U) (b)(6) & (b)(7)(c) WMD-DT Special Agent, b3 b3

2. (U)		
3. (U)	(b)(6) & (b)(7)(c)	
4. (U)	b3	
5. (U)		

9. (SUNF) TOPICS/ISSUES DISCUSSED: 1. (SUNF) MWRA initiated the brief to b3 and b3 with an explanation of MWRAs Concept of Operations for Counterintelligence for two different test events at DPG: Research Project (CIRP): b1 b1 b1 Field Exercise occurring in late August. MWRA b1 explained the tentative plan to leverage **b1** b1 b3 to engage with the **b**6 and assist in utilizing the b1 b3 before, during, and after the test events for the purpose of Due to the limited preparation time for b1 b3 will occur. MWRA intends on leveraging additional capabilities in support of b1 b3 b3 identified they were working to leverage for future UAP 2. (SUAP) identification efforts and were interested in seeing the results of b3 involvement on also identified they would engage with their b3 to identify potential avenues b3 in which FBI could leverage resources to support UAP identification. It was determined the ultimate goal was to identify a way to obtain visual observation of a UAP and then correlate this b1 A correlation of visual identification and b1visual sighting to would significantly increase the capability to identify and characterize the UAP. discussed their future operational plan for sensitive testing at b3 in 3. (SHAF) **b**3 August 2023. b1 Due to this exercise occurring directly before b1 b3 recommended a congregation of interagency resources to support both the b3 exercise in mid-August 2023 and the b1 b3 exercise in late August 2023. MWRA recommended the establishment of a monthly planning meeting between b3 MWRA, and any other pertinent partners as identified to develop a plan of exercise for each event. b3 and both agreed this would be a valuable effort. MWRA recommended conducting the first b3 iteration after b1 b3 as MWRA will have a better idea of b1 b3

Page 3 of 5 SECRET//ORCON/NOFORN (64(7)(E) NATO

(U) REPORT NO: (b)(6) & (b)(7)(c)

capabilities after this exercise. The first planning meeting is tentatively scheduled for the end of June 2023.

4. (SUNF) b3 discussed the All-domain Anomaly Resolution Office (AARO) and their coordination with them regarding UAP activities. AARO is the Department of Defense appointed office to investigate UAP incidents. b3 maintains direct communications with AARO regarding UAP identification efforts at the UTTR and recommended MWRA establish a line of communication. MWRA identified they would like to do so in the future,

(b)(1) (b)(3)

identified

they would broker the introduction to AARO at the request of MWRA.

10. (X//XX) REMARKS/CONCERNS/REQUESTS MADE: N/A

11. (X//XX) PROMISES MADE: N/A

12. (GUI) NEXT MEETING ARRANGEMENTS: TBD

Comments: MWRA will coordinate another joint meeting with b3 and b3 in late June 2023 to discuss the spectrum analyzer findings from b3

13. (SUNF) AGENT COMMENTS:

(b)(7)(E) b1 b3

14. (X//XX) TEAM CHIEF/OPS OFFICER COMMENTS:

15. (X//XX) SAIC/CDR COMMENTS:

UNCLASSIFIED SECRET//ORCON/NOFORN D3 NATO

(U) REPORT NO: (b)(6) & (b)(7)(c)

16. (U) Attachments:



Regraded UNCLASSIFIED on | 2/25/2025 by USAINSCOM FOI/PA Auth Encl 5, para 1-d, DOD 5200-01-V



DEPARTMENT OF THE ARMY UNITED STATES COUNTERINTELLIGENCE COMMAND 2600 ERNIE PYLE STREET FORT GEORGE G. MEADE, MARYLAND 20755

ARMY COUNTERINTELLIGENCE CAP ACTIVITY REPORT (ACOP GENERATED)

(U) REPORT BY: (b)(6) & (b)(7)(c)	(U) DATE: 06 Sep 23
(U) PREPARER UNIT: MOUNTAIN WEST R (BSC)	A (U) REPORT NO: (b)(6) & (b)(7)(c)
(U) CAP FILE NO: (b)(6) & (b)(7)(c)	(U) TOTAL CONTACTS (BY CAP FILE): 3
(U) CUSTOMER TYPE: Air Force - Active	(U) ORGANIZATIONAL TITLE: b3 b3
(U) LEAD UNIT: MOUNTAIN WEST RA (BS	C) (U) COMPANY/OMT:
(U) COVERING AGENT: N/A	
	b3 to discuss
(CDC) in b3 concurred with MWRA	AP) identification efforts, the Hypersonic and overall support to cleared defense contractors
D	

2. (U) ADMINISTRATIVE AND FINANCES:

a. (U) EVENT DATE, TYPE, AND POC INFO:



CLASSIFIED BY: [btt(b) & (btt(7kc)] DERIVED FROM: US Army SCG dated 20170601 DECLASSIFY ON: 20481121

> Page 1 of 5 SECRET//ORCON/NOFORN 63 NATO

UNCLASSIFIED SECRET//ORCON/NOFORN B3 NATO

(U) REPORT NO: (b)(6) & (b)(7)(c)

b6

b. (U) NO OF TARP PARTICIPANTS: N/A; COMMENTS:

N/A; COMMENTS:

N/A; COMMENTS:

c. (U) MANHOURS: ACI Agents: 02; Meeting Hours Per Person: 01; Travel Hours Per Person: 02; Total Manhours: 06

d. (U) ESTIMATED TDY EXPENSES: TDY Expended Per Person: 0.00 USD; Total TDY Expended: 0.00 USD.

e. (U) ICF EXPENDED: N/A

3. (X//XX) PRODUCTION:

CIR: 000 IIR: 000 OPS LEADS/REFERRALS: 000 EXSUM: 000 OTHER: 000


4. (U) REPORT DETAILS:

STATUS:	TYPE:	DATE OF REPORT:	REPORT ID:	COMMENTS:

5. (CUI) TARGET ISSUE/OPERATION: Unidentified Aerial Phenomena (UAP)

6. (GUI) TARGET: None

7. (U) TYPE OF TECHNOLOGY: Not Applicable



Regraded UNCLASSIFIED on | 2/25/2025 by USAINSCOM FOI/PA Auth Encl 5, para 1-d, DOD 5200-01

(U) REPORT NO: (b)(6) & (b)(7)(c)

8. (U) MEETING PARTICIPANTS: N/A

9. (SHAF) TOPICS/ISSUES DISCUSSED: a. (S//NF) MWRA informed b3 of MWRA's concurred with MWRA's plan to meeting with b3 b6 b6 during UAP identification operations during the b1 exercise. b3 directly contact occurring invited MWRA to an upcoming visit from the b3 on 23 October 2023. The b3 is visiting to discuss UAP operations in the area. MWRA stated there is a mandatory training week during the visit, so ACIC will not be able to attend. and potentially the (b)(7)(E) stated in March 2024, the b3 b3 would be doing a proof of concept exercise to identify UAP's in a (b)(7)(E) b3 controlled setting. b3 did not have further information on the matter; however, b3 promised to keep MWRA informed as they gain more fidelity on the exercise.

b. (CUI) MWRA asked if b3 is supporting the 2023 HTSC. b3 stated (b)(6) & (b)(7)(c) and (b)(6) & (b)(7)(c) would be the b3 lead for supporting the conference. b3 are still in very early stages of planning to support HTSC; however agrees to begin coordination for the conference as the Defense Counterintelligence and Security Agency will not be able to provide dedicated support to the conference. MWRA and b3 will schedule a meeting to further discuss support to HTSC in the near future.

c. (CUI) MWRA inquired if	b3 had a good	d point of co	ntact at	b3	
b3	(b)(6)	& (b)(7)(c)			relationship
with SDL and advised MWI	RA to contact	The col	nversation tran		o CI support to
CDCs within Utah. MWRA	deconflicted a rec	ent report fr			ling foreign
internet protocol addresses		b3	and a second sec		b3 despite
having the b3 cont					
primary point of contact and		rmed if any			
technologies or contracts b	e forwarded to	b3	mentioned sin		
reporting from	b3				s with Army
contracts. b3 will keep	MWRA informed	of any repor	ting concerning	Army co	ontracts and/or
technologies.					

10. (X//XX) REMARKS/CONCERNS/REQUESTS MADE: N/A

11. (X//XX) PROMISES MADE: N/A

12. (CUI) NEXT MEETING ARRANGEMENTS: TBD

Comments: Continue to coordinate with b3 regarding UAP efforts and support to HTSC.

13. (U) AGENT COMMENTS:

Page 3 of 5 SECRET//ORCON/NOFORN D3 NATO

UNCLASSIFIED

(U) REPORT NO: (b)(6) & (b)(7)(c)

14. (X//XX) TEAM CHIEF/OPS OFFICER COMMENTS:

15. (X//XX) SAIC/CDR COMMENTS:

Page 4 of 5 SECRET//ORCON/NOFORN (D)(7)(E) NATO UNCLASSIFIED Regraded UNCLASSIFIED on | 2/25/2025 by USAINSCOM FOI/PA Auth Encl 5, para 1-d, DOD 5200-01-

UNCLASSIFIED SECRET//ORCON/NOFORN b3 NATO (U) REPORT NO: (b)(6) & (b)(7)(c)

16. (U) Attachments:

Page 5 of 5 SECRET//ORCON/NOFORN b3 NATO UNCLASSIFIED Regraded UNCLASSIFIED on | 2/25/2025 by USAINSCOM FOI/PA Auth Encl 5, para 1-d, DOD 5200-01-V DELETED PAGES INFORMATION SHEET

IT IS NOT REASONABLE TO SEGREGATE MEANINGFUL PORTIONS OF THE RECORD FOR RELEASE.

INFORMATION HAS BEEN WITHHELD IN ITS ENTIRETY IN ACCORDANCE WITH THE FOLLOWING EXEMPTIONS(S):

(b) (7) (C)

b3

DELETED PAGES INFORMATION SHEET

IT IS NOT REASONABLE TO SEGREGATE MEANINGFUL PORTIONS OF THE RECORD FOR RELEASE.

INFORMATION HAS BEEN WITHHELD IN ITS ENTIRETY IN ACCORDANCE WITH THE FOLLOWING EXEMPTIONS(S):

(b) (7) (E)

b1



DEPARTMENT OF THE ARMY UNITED STATES COUNTERINTELLIGENCE COMMAND 2600 ERNIE PYLE STREET FORT GEORGE G. MEADE, MARYLAND 20755

ARMY COUNTERINTELLIGENCE CAP ACTIVITY REPORT (ACOP GENERATED)

(U) REPORT BY: (b)(6) & (b)(7)(c)	(U) DATE: 17 Jul 23
(U) PREPARER UNIT: FOSWA-SAUDI ARABIA (SRO)	(U) REPORT NO: (b)(6) & (b)(7)(c)
(U) CAP FILE NO: (b)(6) & (b)(7)(c)	(U) TOTAL CONTACTS (BY CAP FILE): 1
(U) CUSTOMER TYPE: Air Force - Active	(U) ORGANIZATIONAL TITLE: b3 b3
(U) LEAD UNIT: FOSWA-SAUDI ARABIA (SRO)	(U) COMPANY/OMT: FOSWA
(U) COVERING AGENT: (b)(6) & (b)(7)(c)	

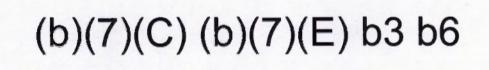
 1. (SUMF) EXECUTIVE SUMMARY: On 17JUL23, SRO conducted a CAP meeting with b3 to speak about issues with the
 b3
 not reporting possible UAV or UAP

 sightings and tracks near
 b1
 Follow on meeting will occur on 18JUL23 a

 1300 AST.

2. (U) ADMINISTRATIVE AND FINANCES:

a. (U) EVENT DATE, TYPE, AND POC INFO:



b. (U) NO OF TARP PARTICIPANTS: N/A; COMMENTS: N/A

CLASSIFIED BY: (b)(8) & (b)(7)(0) DERIVED FROM: US ARMY SCG dated 20170601 DECLASSIFY ON: 20481121

> Page 1 of 4 SECRET//ORCON/NOFORN b3 NATO

SECRET // ORCON/NOFORN (5)(7)(E) NATO

(U) REPORT NO: (b)(6) & (b)(7)(c)

c. (U) MANHOURS: ACI Agents: 01; Meeting Hours Per Person: 01; Travel Hours Per Person: 01; Total Manhours: 02

d. (U) ESTIMATED TDY EXPENSES: TDY Expended Per Person: 0.00 USD; Total TDY Expended: 0.00 USD.

e. (U) ICF EXPENDED: N/A

3. (U) PRODUCTION: None.

CIR: 000 IIR: 000 OPS LEADS/REFERRALS: 000 EXSUM: 000 OTHER: 000 4. (U) REPORT DETAILS:

4. (0) REPORT DETAILO.

STATUS:	TYPE:	DATE OF REPORT:	REPORT ID:	COMMENTS:

5. (CUI) TARGET ISSUE/OPERATION: Unmanned Ariel Phenomena (UAP)

6. (CUI) TARGET: Saudi Arabia

7. (U) TYPE OF TECHNOLOGY: UAV

8. (U) MEETING PARTICIPANTS: (b)(6) & (b)(7)(c) SRO, ACI; (b)(6) & (b)(7)(c) b3

9. (SUNF) TOPICS/ISSUES DISCUSSED: SRO engaged with b3 to determine talking points and things to bring up in a meeting set for the following day. SRO and b3 spoke about issues with reporting channels and how they caused SRO to have backlogs in potential reports from Army Personnel regarding UAP and UAS near the b1 b3 SRO also spoke to b3 about waiting a week to receive compiled and potentially inaccurate PowerPoint slide shows about incidents. SRO and b3 planned how they would engage the Commander of the b3 in a respectful and well thought out manner to help create a better process for reporting, information discrimination, and how USSMs are reporting and tracking possible sightings.

10. (CUI) REMARKS/CONCERNS/REQUESTS MADE: None.

Page 2 of 4 SECRET//ORCON/NOFORN b3 NATO

UNCLASSIFIED SECRET//ORCON/NOFORN B3 NATO

(U) REPORT NO: (b)(6) & (b)(7)(c)


11. (CUI) PROMISES MADE: None.

12. (GUI) NEXT MEETING ARRANGEMENTS: Date Begin: 18 Jul 23 End: 18 Jul 23 Comments:

13. (CUI) AGENT COMMENTS: None.

14. (X//XX) TEAM CHIEF/OPS OFFICER COMMENTS:


15. (X//XX) SAIC/CDR COMMENTS:



Regraded UNCLASSIFIED on | 2/25/2025 by USAINSCOM FOI/PA Auth Encl 5, para 1-d, DOD 5200-01-\

UNCLASSIFIED -SECRET//ORCON/NOFORN (b)(7)(E) (U) REPORT NO: (b)(6) & (b)(7)(c)

16. (U) Attachments:



Regraded UNCLASSIFIED on 2/25/2025 by USAINSCOM FOI/PA Auth Encl 5, para 1-d, DOD 5200-01