/ SID

WORKING PAPER

P: 900**6** V: 095 D: 900224 T: 1315-1340

9: 01

SUMMARY OF INFORMATION

Target ship is currently (900226 1330EST) located out at sea of the coast of Canada at 51 deg North 130 deg West. The contraband will enter the US in San Diego, CA.

HANDLE VIA STIPPLE CHANNELS ONLY

Reviewed by NIMA/DoD

/ STD

This document is made available through the declassification efforts and research of John Greenewald, Jr., creator of:

The Black Vault



The Black Vault is the largest online Freedom of Information Act (FOIA) document clearinghouse in the world. The research efforts here are responsible for the declassification of hundreds of thousands of pages released by the U.S. Government & Military.

Discover the Truth at: http://www.theblackvault.com

SECRET NOFORI

WORKING PAPER

9006 900223 V: 079 * Our

SUMMARY OF INFORMATION

SG1A

A second destination for the drugs is at geographical coordinates 39 Degrees North 121 Degrees 30 Minutes West which is located in a vicinity northwest of Sacramento, California. A small aircraft may be involved in the transportation of the drugs in this second destination.

(Vecents g of the 50 m , sandy our.
Foresthill)

HANDLE VIA STIPPLE CHANNELS ONLY

SECRET NOFORN

CLASSIFIED BY: DIA (DT)
DECLASSIFY: OADR

WORKING PAPER

SG1A

Project: 9006 Date: 900228

Time:

0923-0950

Viewer:

018 Session: 01

SUMMARY OF INFORMATION:

- 1. (S/STD) Determine if the is carrying contraband in the form of drugs: Yes.
- 2. (S/STD) Describe the nature of the drugs: The drugs are thin, flat rectanglular "pieces" (approx. 5" X 2.5" X .5") of black, sticky-looking (shiny surfaced) material.
- (S/STD) Describe how the drugs are wrapped: The drugs are located inside a single heavy paper-board box which is dull black in color. The box is approximately 18" X 30" X 7" in size. The "pieces" are lined up neatly in the box in rows and layers (see Fig. 1). The "pieces" are not wrapped individually, but are simply placed into the box together.
- (S/STD) Where are they stored aboard ship?: The box of "pieces" are stored in a storage compartment in the prow of the boat (see Fig. 2). It is crammed into this area with clothes, suitcases, gear, etc. Within this area, it is sitting vertically toward the very front, and high in the pile of stuff, directly under the boards of the decking.

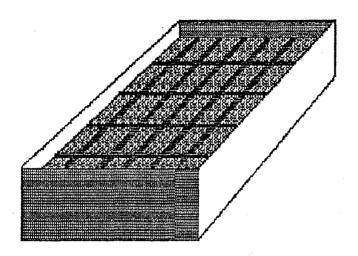


Fig. 1: Packaging of the drugs

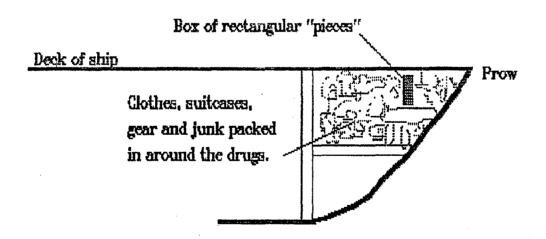


Fig. 2: Location of drugs on board

900226

V:032

START: 1300

S:01

END: 1420

P:9006

SUMMARY OF INFORMATION

The target ship is a masted vessel with a dark green almost black hull. The rigging on the vessel is white with white sails and a white band around the ship just below the hand railing.

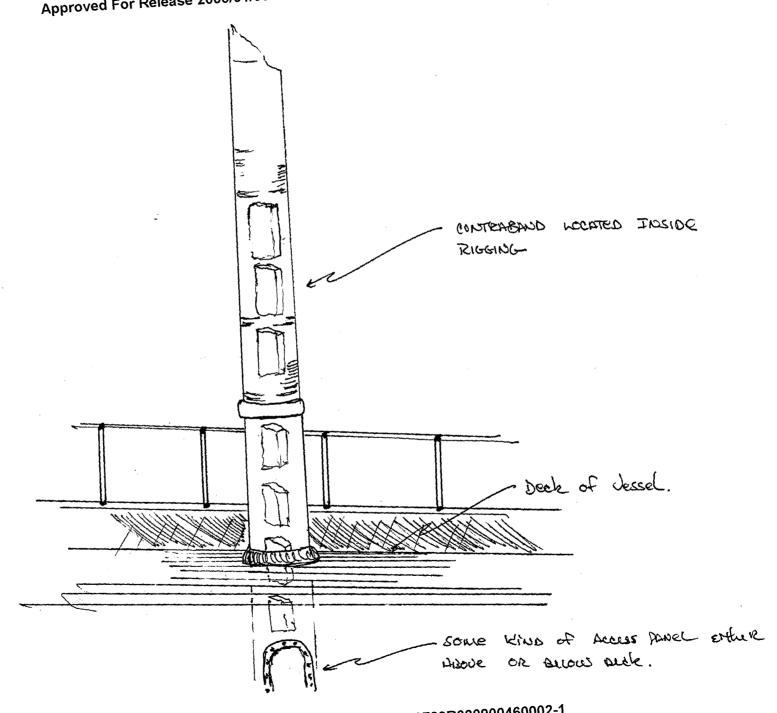
The ship was in for repairs recently and during that time the contraband was positioned. I perceived the contraband being positioned inside the masts — they are hollow and appear to made of metal. The drugs are not wrapped to offer any concealment they are simply in clear plastic.

The ship is presently located in the Atlantic (See tracing sketch).

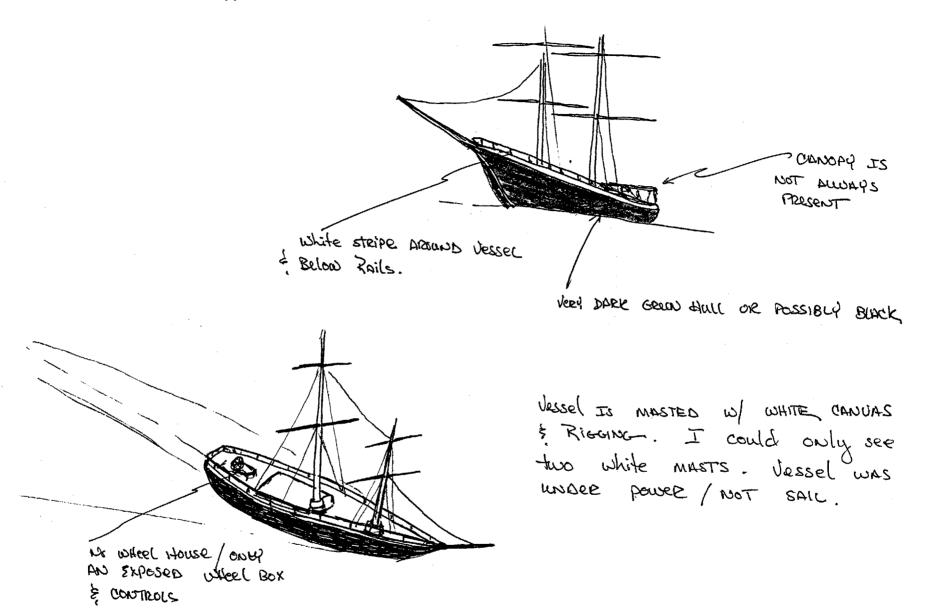
The ship has a control wheel (wheel box) to the rear of the vessel. It looks like an older wheel but the vessel reminds me of a more modern type. The design of the vessel's hull looks sleek, and looks like it is made of fiberglass. The vessel looks like it is 5 or 6 meters wide, with a fairly deep draft — due to the keel.

HANDLE VIA SKEET CHANNELS ONLY

5267



Approved For Release 2003/01/09 : CIA-RDP96-00789R000900460002-1



Working paper

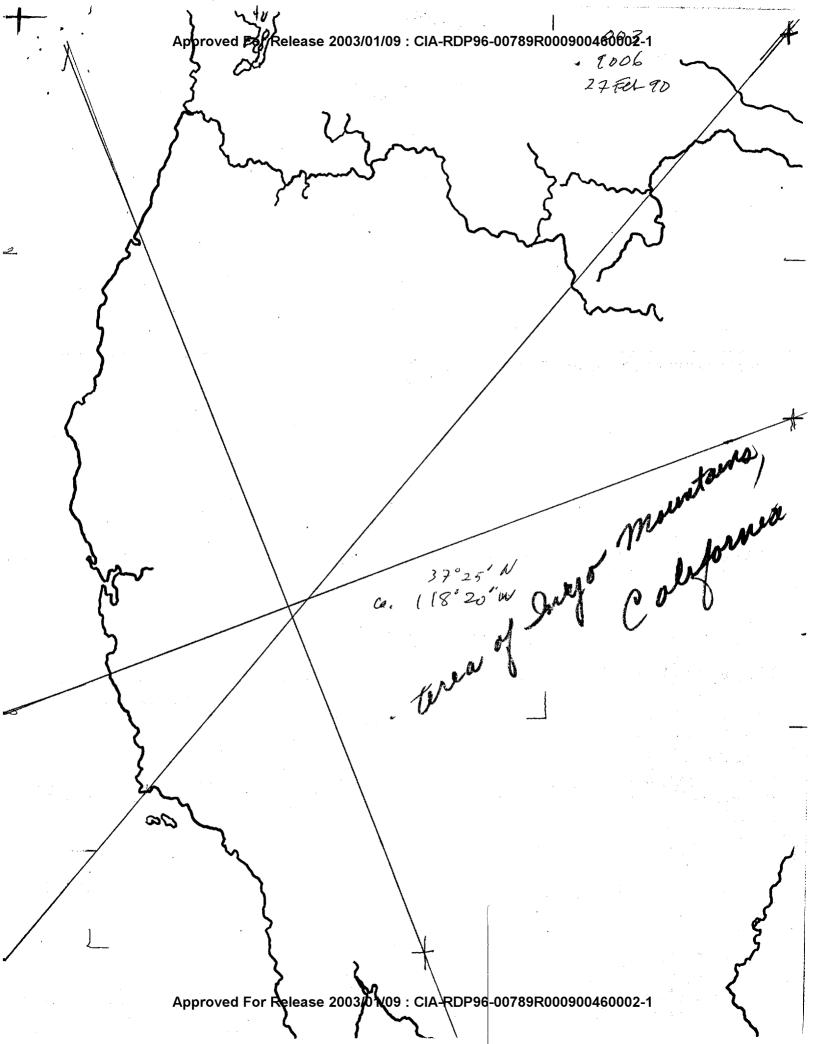
Proj. no: 9006
Date: 27 Feb 90
Viewer: 003
Session: 002
Monitor: Solo
Time: 0830

Summary of Information

Results of dowsing session produced site location vic 37 deg $25\,$ min N/ $118\,$ deg $20\,$ min W-approx $110\,$ mi. SE of Carson City, NV.

Handle Via STIPPLE channels Only

20 37



DEGRET/NOFORN

WORKING PAPER

9010 900330 V: 079 S: 01

SUMMARY OF INFORMATION

A vessel which has currently been lost by a federal agency is currently located at 24 Degrees North and 83 Degrees West.

This location is west of Nassau. See Map 1.

The name "Stubble/Stuble" phonetically surfaced in connection with this vessel.

This lost vessel may have originally started from Costa Rica.

HANDLE VIA STIPPLE CHANNELS ONLY

GEORGE NOFORN

CLASSIFIED BY: HQDA (DAMI-PO)

DECLASSIFY ON: OADR

9006 / 300 /400 900228 1:00-2:00 V: 025 S: 01 WRV SOLO

SUMMARY OF INFORMATION

The vessel is currently located at $17^{\circ}N-81^{\circ}30$ " W near Jamaica. The final destination is Port Arthur, Texas in the Gulf of Mexico. The vessel is carrying drugs and the boat itself is small, dirty, wide, and short. The drugs are held in the rear area.

HANDLE VIA STIPPLE CHANNELS ONLY

ZONOFORM

CLASSIFIED BY: HQDA (DAMI-PO)
DECLASSIFY ON: OADR



/ STD

WORKING PAPER

P# 9006

V: 095

D: 900301 T: 0715-0800

S: 02

SUMMARY OF INFORMATION

The vessel is a long, flat, black vessel with a boxy structure near the stern. The vessel is carrying medium sized, flat ended cylindrical containers. These are less than 2 feet high and less than 1.5 feet in diameter. The containers can only be opened once hence only a small fraction are checked by customs. The containers held a very thick liquid with solids (fist sized & smaller) suspended in it. The vessel is carrying a number of these containers which are arranged on rows on board. The contraband is hidden some of these containers. It is white, solid and in plastic bags the size of 2-5 lb sugar bags. these bags is in the bottom of a number of these cylindrical containers. Less than 1/3 of the containers have contraband in When looking at the arrangement of cylinders the second container from starboard in the second row from the bow has contraband in it. The containers containing contraband are (look, weight, labels, marks etc.) identical to those which don't. The only way anyone can tell which contains contraband is by how they are arranged on board.

HANDLE VIA STIPPLE CHANNELS ONLY

STD