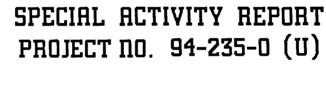
SECRET

PAG-TA-1076-SL



DEFENSE INTELLIGENCE AGENCY



22 APRIL 1994

NOFORN LIMDIS CECNET

STAR GATE

This document is made available through the declassification efforts and research of John Greenewald, Jr., creator of:

The Black Vault



The Black Vault is the largest online Freedom of Information Act (FOIA) document clearinghouse in the world. The research efforts here are responsible for the declassification of hundreds of thousands of pages released by the U.S. Government & Military.

Discover the Truth at: http://www.theblackvault.com

SPECIAL ACTIVITY REPORT

PROJECT NO. 94-235-0 (U)

SHORT TITLE: PAG-TA-1076-SL

This document was prepared by the
Technology Assessment and Support Activity
Office for Ground Forces
Directorate for Military Assessments
National Military Intelligence Production Center
Defense Intelligence Agency

Date of Project 18 April 1994

PRODUCTION REQUIRES
APPROVAL OF ORIGINATOR
OR HIGHER DOD AUTHORITY

FURTHER DISSEMINATION ONLY AS DIRECTED BY DIA/PAG OR HIGHER DOD AUTHORITY

LIMITED DISSEMINATION

CLASSIFIED BY MULTIPLE SOURCES DECLASSIFY ON OADR

SECRET
NOT RELEASABLE TO FOREIGN NATIONALS
STAR GAT

(U) PREFACE:

(S/NF/SG/LIMDIS) The Special Activity Report is the eighth in a series of reports which provides data in response to a request from Joint Task Force Five (JTF-5) in Alameda, California. The data provided in this report will be used by the J22 division in their assessment effort regarding their counterdrug mission. The information provided in this report was generated by PAG-TA employing remote viewing (RV) methodologies.

(S/NF/SG/LIMDIS) The data provided in this report is the eighth in a series of taskings. This project concentrated on the target The results were forwarded to JTF-5 by secure fax on 22 April 1994. The JTF-5 evaluation feedback is at Appendix B.

(S/NF/SG/LIMDIS) The methodology used in this activity is exploratory. Results should not be considered as stand-alone; but used or evaluated in conjunction with other proven data sources (HUMINT, SIGINT, IMAGERY, OPEN SOURCE, and/or MASINT). Generic data (e.g., general shapes) are more reliable than specific data (e.g. dimensions, names).

i SECRET NOT RELEASABLE TO FOREIGN NATIONALS LIMITED DISCEMINATION STAR CATE

Approved For Release 2003/01/09 : CIA-RDP96-00789R002700100001-1

CONTENTS

	PAG.				
PREFACE	i				
DATA SUMMARIES	1				
SKETCHES	3a				
APPENDICES					
APPENDIX A (Tasking Sheet)	A-1				
APPENDIX B (Evaluation Feedback)	B-1				

UNCLASSIFIED



SPECIAL ACTIVITY REPORT PROJECT NO. 94-235-0

(U) <u>DATA SUMMARIES</u>:

SG1A

SG1A

SG1A

SG₁A

(S/NF/SG/LIMDIS) Following are the perceived highlights from each source.

From each Boarde.
- (S/NF/SG/LIMDIS) Source A:
The term is associated with a small boat, a brown eyed man, and possibly green plants. The small boat is located ocean side and may be scheduled to meet with a small to medium white vessel with masts for a drug related activity. A transfer of contraband will occur in the near term.
- (S/NF/SG/LIMDIS) Source B:
The term refers to a location. The activity associated with "cigarette" has been given a window by the planners of 7 to 10 days to take place. This will occur between April 25 and May 6. However, an extreme natural process or phenomenon will interfere with the development and evolution of
Whatever is being dealt with, it will be brought into this location by air and will be taken away by air.
is a location within an area of extensive sand dunes (sketch a). These dunes, however, do not occur with what is normally considered a desert environment; they are an anomaly for the area. This location used to be commercially

exploited but is no longer viable. This commercial activity was

associated with the concept of a "sand mining" or "sand

REPRODUCTION REQUIRES APPROVAL OF ORIGINATOR OR HIGHER DOD AUTHORITY

processing" activity.

FURTHER DISSEMINATION ONLY AS DIRECTED BY DIA/PAG OR HIGHER DOD AUTHORITY

CLASSIFIED BY MULTIPLE SOURCES DECLASSIFY ON OADR

1

NOT RELEASABLE TO FOREIGN NATIONALS
STAR ATE
LIMDIA

SECRET

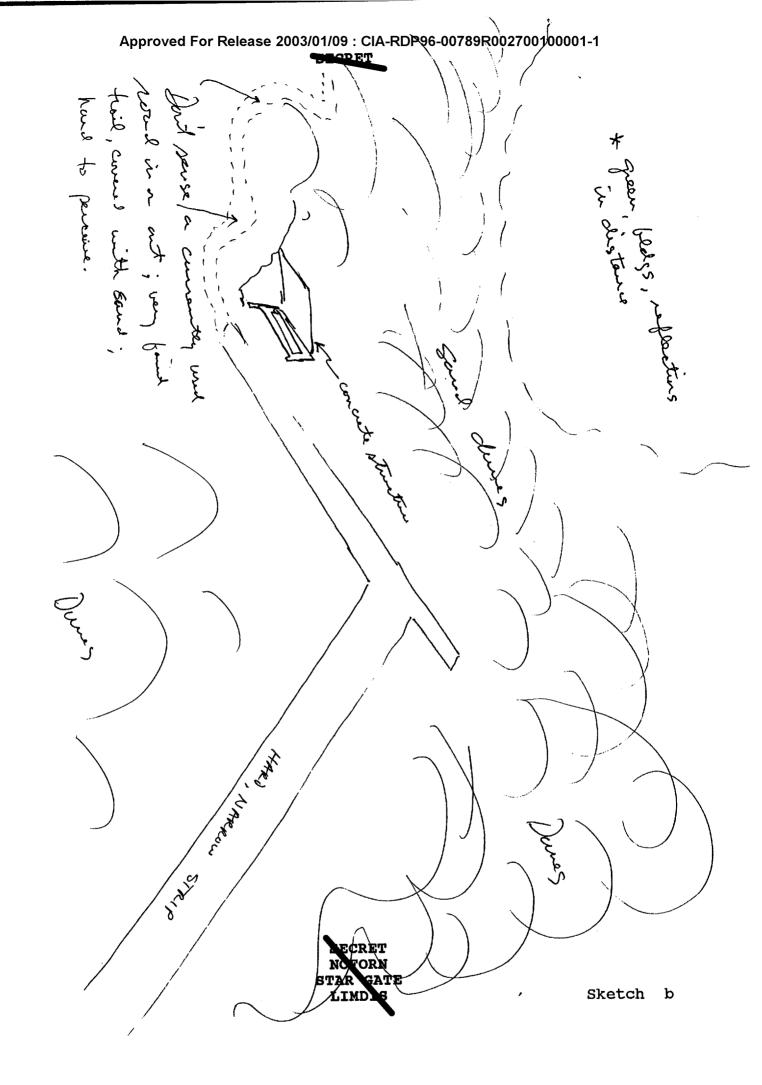
SG1A

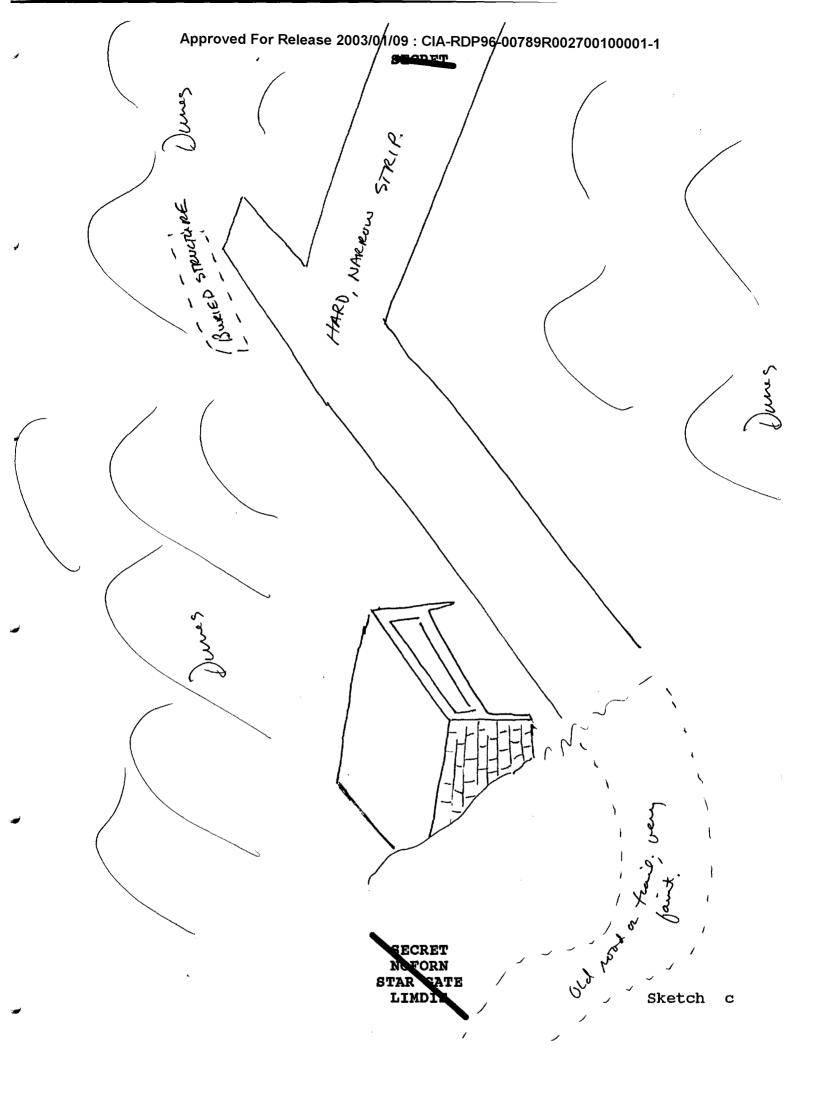
- -- Specifically, is located on the back side of the sand dunes. It is hidden from a large, developed area (i.e. city) which can be seen in the distance.
- -- This location contains a hard, narrow "L"-shaped feature reminiscent of a small landing strip (sketch b). This landing strip appears to disappear right into the dunes. However, the foot portion of the "L" runs in front of a large, open structure. This structure feels like an abandoned warehouse or storage facility. It is constructed of blocks reminiscent of cement or poured concrete (sketch c). There is a second structure present. It is tall, squarish and constructed of wood (sketch d). The exterior is faded and is appears very weathered.
- -- The faint outline of a road or trail may be perceived leading away from the larger structure (sketches a & c). It may have once been well used access, but is now covered over by sand. It is very hard to perceive.
- -- There are several sets of large power lines and a large suspension bridge associated with the developed area in the distance. There is a mountain range which separates this "city" from a body of water reminiscent of an ocean. The mountains in this particular vicinity are famous for a lot of fog.
- -- The terms "FLAT TOP" and "POT LID" were perceived as associated with this target.
- -- A cement reinforced trough-shape hole has been tunneled into the dunes (sketch e).
 - (S/NF/SG/LIMDIS) Source C:
- -- Activity consists of a man on a small vessel. This vessel is in shallow waters near land. It seems as though the man waits for a larger vessel to come in. I could see the man taking something off the smaller vessel and putting it on land. Overall, the activity is drug related and occurs at night.
- -- Coordinates 16 degrees north and 78 degrees west

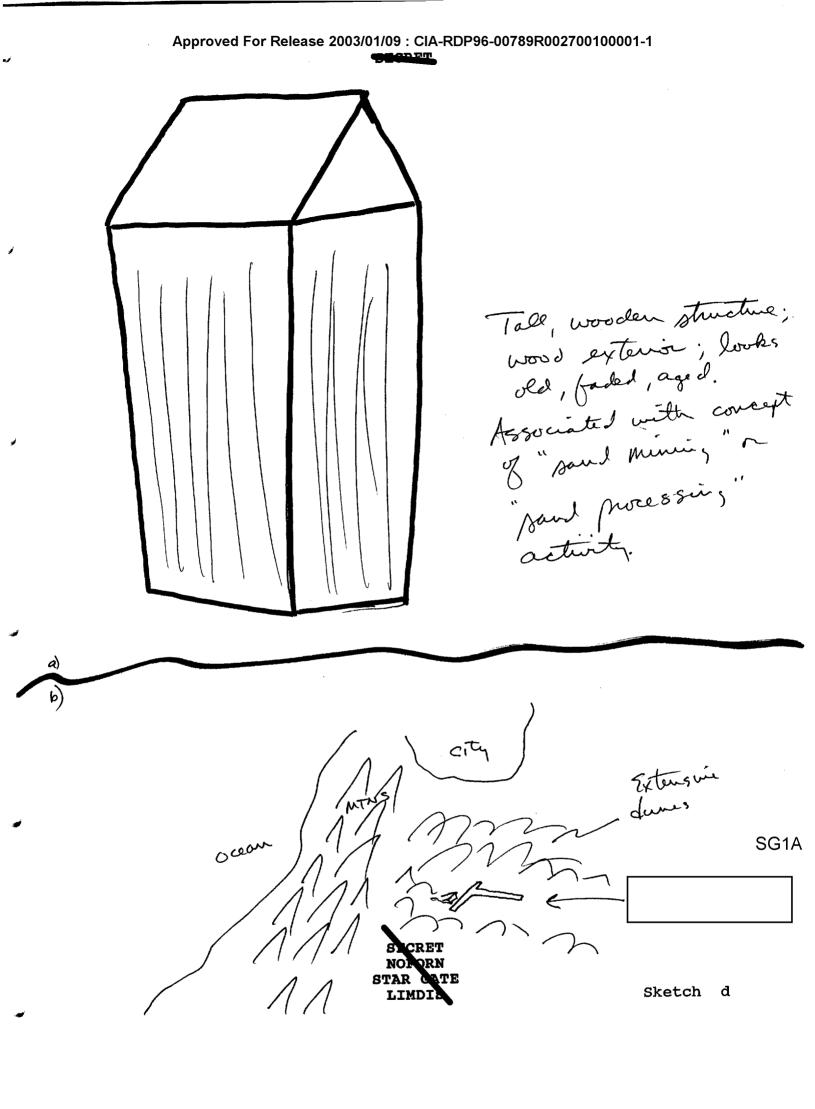
SG1A -- As far the significance of lacksquareas stated in SG1A the tasking, it probably relates to a type of boat in this scenario However, also relate to marijuana or it could be a codeword. As to SG1A whether or not assume that it is. is time-sensitive, one can easily

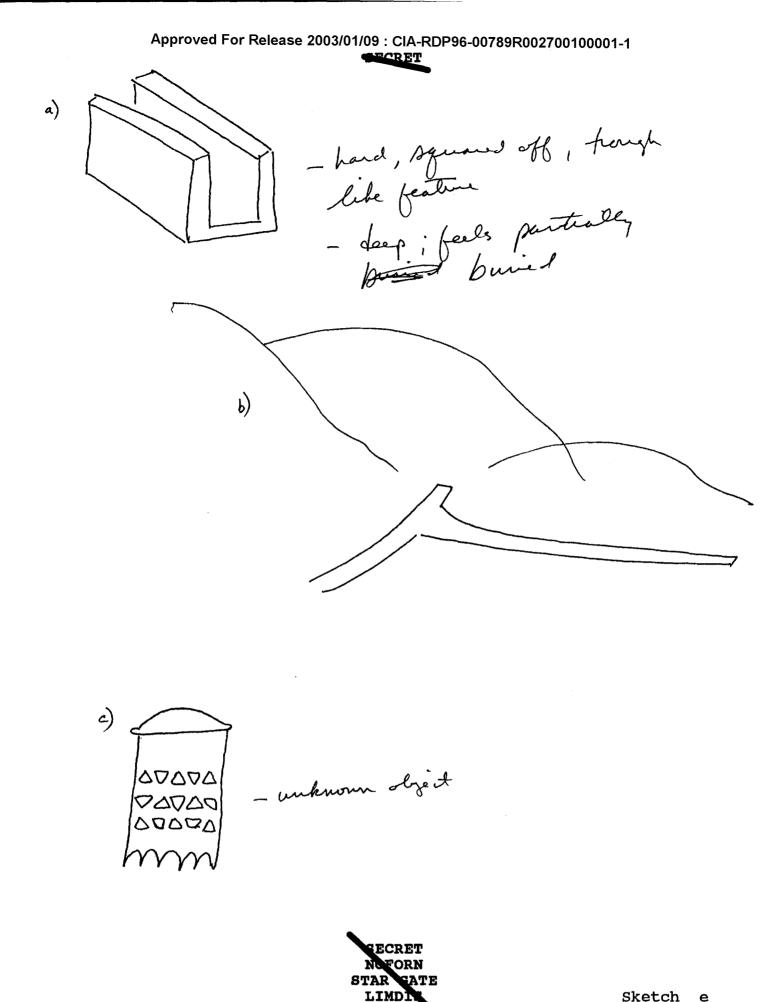
SG1A

CRET NOT RELEASABLE TO FOREIGN NATIONALS STAR LIMDI









APPENDIX A

TASKING SHEET

UNCLASSIFIED

TASKING SHEET

		SOURCE NO		
		DATE:	18 Apr 94	
		SUSPENSE:	19 Apr 94	
			1600 Hrs	
۱.	PROJECT NUMBER: 94-235-0			
2.	METHOD/TECHNIQUE: Method of Cho	ni ao		
	METHOD/TECHNIQUE: Method of the)TC6		
3.	BACKGROUND:			
				•
				•
				•
1.	ESSENTIAL ELEMENTS OF INFORMATION:			
	Identify significance of sensitive.		time-	. SG´
5 .	COMMENTS: Coordinates: 582910/7648	391		
				-

UNCLASSIFIED

Attachment A

APPENDIX B

EVALUATION FEEDBACK

UNCLASSIFIED

Approved For Release 2003/01/09 : CIA-RDP96-00789R002700100001-1

PROJECT MUNICIPALITY FEEDBACK

PROJECT	NO	94-235-0
DATE OF	PROJECT	

SG1J

The following is an evaluation form for the project you reviewed. Please complete this form and return to Chief, Tachnology Assessment and Support Activity.

A. Is the information accurate? (Circle response)

<u>Categories</u>	Source <u>A</u>	Source B	Source <u>£</u>
Yes (true)	(1)	(1)	(1)
May be true	(2)	(2)	(2)
Possibly true	(3)	(3)	(3)
Ио	(4)	(4)	(4)
Possibly not true	(5)	(5)	(5)
Unsure	(6)	(6)	(6)
B. What is value	of the Source(s)'	information? (Circle:	response)

Major significance	(1)	(1)	(1)
High value	(2)	(2)	(2)
of value possible	(3)	(3)	(3)
Low value	(4)	(4)	(4)
No value	(5)	(5)	(5)

UNCLASSIFIED WHEN BLANK

NOT RELEASABLE TO FOREIGN NATIONALS
LIMITED DISCEMINATION Attachment B STAR GARE