# Approved For Release 2003/09/01: A/A-RDP9--00799B-00700240002-7

UNITED STATES GOVERNMENT

# memorandum (Makung Papa)

11 APR 1990 REPLY TO ATTN OF: DT-S

SUBJECT: SUN STREAK Report - 9015

BRANCH CHIEF, DT-S

(S/NF/SK) On 09 April 1990, four remote viewers (# 018, 025, 032 and 079) conducted a total of four SOLO sessions in an effort to answer requirements against the probable narcotics mothership known by call sign This vessel was last known

\_ The vessel was believed to be heading to rendezvous with U/I associates to engage in a surface transfer and/or unload provisions. The customer provided the following EEI:

- a. Identify (name and description) the mothership.
- b c Is the mothership carrying contraband?
- If so, where on board is it located? (C. a
- Determine the date, time and location of the contraband transfer/off-loading point.
  - e. Identify (name and description) associated vessel(s).
- What is the route and speed of advance of the mothership from the last known location?
- 2. (S/STD/NF) 018 reported that the mothership's name approximates "REINA" or "PUNTA REINA." It has chipped dull yellow paint with a bright red symbol angled across the superstructure. There is a strange triangular opening low on the ship (above waterline, below deck level) through which one can see the horizon on the other side of the ship (see sketches included with viewer summary TAB B). The vessel is not The vessel is not currently (09 0930L APR 90) carrying contraband. It is currently (09 0930L APR 90) located at 16 30'N 74 30' W heading northward between Haiti and Cuba. A large shipment of contraband will be loaded onto this vessel on 12 SEP 90 at 11 22'N 73 21'W (northern coast of Colombia).
- (S/STD/NE) 025 reported that the mothership is carrying cocaine near the center of the vessel, midships near below deck near the level of the waterline (É-5 on notional ship grid). its last known location the vessel travelled in a southwesterly direction, then circled around Haiti to its current location of 21 N 73 W. The vessel is heading in the direction of the Caicos Islands to 22 N 68 W. At this location, in a matter of days the drugs will be off-loaded to a little ship. HANDLE VIA SKEET CHANNELS ONLY

CLASSIFIED BY HODA DECLASSIFY ON OADR

S E C R E T STIPPLED NOFORN SPECIAL ACCESS REQUIRED

OPTIONAL FORM NO. 10 (REV. 1-80) GSA FPMR (41 CFR) 101-11.6 5010-114

SG1A SG<sub>1</sub>A SG1A

This document is made available through the declassification efforts and research of John Greenewald, Jr., creator of:

# The Black Vault



The Black Vault is the largest online Freedom of Information Act (FOIA) document clearinghouse in the world. The research efforts here are responsible for the declassification of hundreds of thousands of pages released by the U.S. Government & Military.

**Discover the Truth at: http://www.theblackvault.com** 

# Approved For Release 2003/09/03: CIA-RDP96-00789R000700240002-7

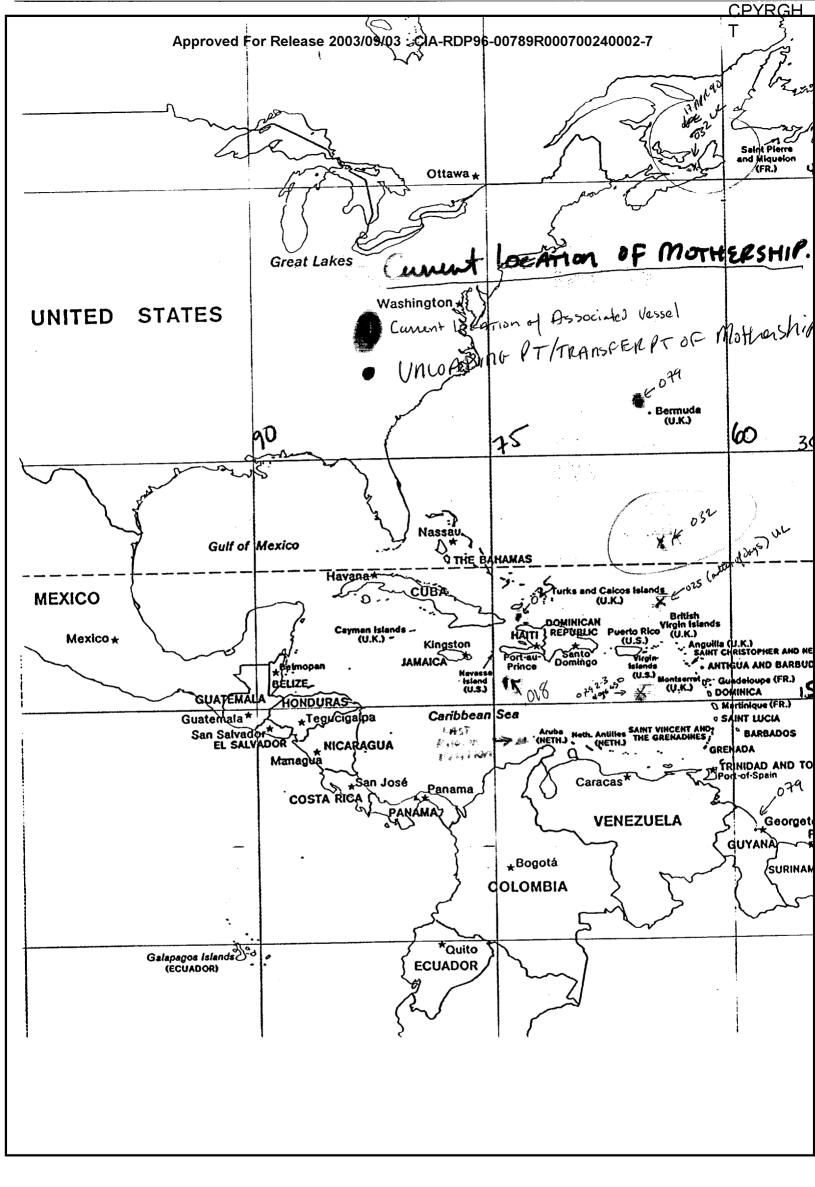
### S E C R E T STIPPLED NOFORN SPECIAL ACCESS REQUIRED

- 4. (S/STD/NF) 032 reported that the name of the mothership approximates "SANTA CARIBE" or "SANTA CARMEL." It carrying contraband narcotics located aft and on deck (B 8-9, G 8-9 on notional ship grid), sealed inside 6-12 plastic containers which are normally used as buoys or flotation devices. From its last known location the mothership is travelling 20-25 knots in a north, northeast (heading 022 degrees) direction. This is sporadic with numerous stops as small unobtrusive ports. The mothership is currently (09 1030L APR 90) located at 24 05′ N 64 05′ W. The vessel will transfer/off-load the contraband on 17 APR 90 under the cover of darkness at 46 02′N 62 05′ W.
- 5. (S/STD/NF) 079 reported that the mothership is not currently (09 0930L APR 90) carrying contraband. The mothership unloaded the contraband onto a smaller vessel 2-3 days ago (6-7 APR 90) at 15 26′ N 64 W. This smaller vessel is currently located northwest of Bermuda at 32 53′N 65 24′W. It will off-load the contraband at Savannah, GA. The ultimate destination of the contraband is Augusta, GA. After the transfer the mothership sailed south and is currently (09 0930L APR 90) at Georgetown, Guyana.

6.	(S/STD/NF)	Located	at T	AB A	is a	map	showi	.ng ai	ll th	ne po:	ints
and	approximate	routes	cof t	he vo	essel	(65) [	provid	ted by	ëa 1. 1.	vi.ew	977 SS
Loca	ited at TAB	8 are al	l the	vie	versi	95 @ 9	ssion	summa	ri es	and	EEI
repo	ort sheets.					_				1	
3 Er	closures										
TABS	3 A and ₿									ļ	
	_				I, I (	ojeć:	t Utta	.cer		J	

SG1J

S E C R E T STIPPLED NOFORN SPECIAL ACCESS REQUIRED



# 

### REPORT OF REQUESTED INFORMATION

 0903-0157L 9APR 90

 Source #
 018

 Revd. by Source
 09/09/90

 Returned to P.O.
 04/09/20

# ESSENTIAL ELEMENTS OF INFORMATION REQUESTED IN ORDER OF PRIORITY

		bable narcotics smuggling mothership
knownby call	sign	
RESPONSE:	PENCETUSO NAMES AS	"REINA"/"P. REINA". IMINOSSIONS OF
		onsmucruno (SEE FIG. 1). Some STAP
		w (see Fu.z)
Is the vesse	l carrying contraband? .	
RESPONSE:	REPEATUR ATTER	MPTS (0930-0945 AM, 9 APR 90)
TUNNOO	up No Onuls 11	rosontly ON BOARD.
If so, where	on the vessel is it locate	d?
RESPONSE:		( - 3)
	<del></del>	
ldentity (na	me and description) any ass	ociated vessel or vessels.
	· · · · · · · · · · · · · · · · · · ·	
RESPONSE:	NOT APPROSSOR	O DUE to DIME CONSTRAIN
RESPONSE:	NOT APPROSSOR	O DUE to DIME CONSTRAIN
RESPONSE:	NOT APPROSSOC	DUE to DIMS CONSTRAIN

S E C R E T STIPPLED NOFORN SPECIAL ACCESS REQUIRED Handle Via SKEET Channels Only

TRANSMITTED 9 HPR 90

SG1A

# Approved For Release 2003/09/03 CIA-RDP96-00789R000700240002-7 SPECIAL ACCESS REQUIRED

# REPORT OF REQUESTED INFORMATION

Source #

018

Requestor Task # <u>JT4-0006-90</u>

ACSI Task # 9015	Revd. by Source 64/09/90 Returned to P.O. 04/05/50
ESSENTIAL ELEMENTS OF INFORMATION I	REQUESTED IN ORDER OF PRIORITY Continued
. What is the route and speed of advanc	e of the mothership (last known location
was 12 06'N / 73 07' W between 0800-1	100 hours on 5 apr 90)?
RESPONSE: PROSONTLY	(9 APR 90) NONTHWAND BOTWOOD
HOITI + CUBA (SEE	MAP, FIG 3) PRESENT LOCATION
(0930 HUS, 9 APR 70) 15	+ 16°30N/74°30'W.
. Give the date and location of the tra	nsfer <del>// 1995 com r</del> y point.
RESPONSE: PENCOPTION OF	ONLOADING OF BARLE
DRUG SHIPMENT PR	ESENTLY SCHEDULED FOR
= SEPTEMBER 12. +	withen coast of Colombia
. at 110 22' N 730 21" W	
RESPONSE:	•
	·
DECDOVOR-	
. KEZPONSE:	
DATECT APPTORDIC CAMMENTS	
1.	SSENTIAL ELEMENTS OF INFORMATION IN What is the route and speed of advance was 12 06'N / 73 07' W between 0800-1 RESPONSE:  RESPONSE:  HALTI + CUBA (SEE (0930 HUS, 9 APR 90) IS  Give the date and location of the tra  RESPONSE:  PROPTION OF  DRUG SHIPMENT PROPULT OF SEPTEMBER 12, 4 YEAR 110 22'N 73° 21" W

#### S E C R E T STIPPLED NOFORN SPECIAL ACCESS REQUIRED

WORKING PAPER

Project: 9015 Date: 900409

Date: 900409 Time: 0903-0957

Viewer: 018 Session: 01

SUMMARY OF INFORMATION:

1. (S/STD) Identify and describe the probable narcotics smuggling mothership known by the callsign

SG1A

- a. Perceived name as (approximation of) "REINA" or "PUNTA REINA".
- b. Repeated indications of chipped, dull yellow paint, with a bright red (company symbol?) angled across the superstructure (see sketch, Fig. 1) There also appears to be a strange (to me) triangular open area underneath the ship out of which one can see the open water (see sketch, Fig. 2).
- 2. (S/STD) <u>Is the vessel carrying contraband?</u>: Repeated attempts to find contraband drugs turned up no drugs presently (0930-0945 9 APR 90) on board.
- 3. (S/STD) Where is the vessel located?: Present (0920 9 APR 90) location is approximately 16 deg. 30' N / 74 deg. 30' W.
- 4. (S/STD) <u>Identify any associated vessel(s)</u>: Cursory search did not reveal any. Detailed search not addressed in this session due to time constraints.
- 5. (S/STD) What is the route and speed of advance of the mothership?:

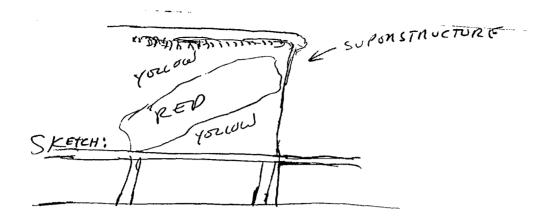
  Present (9 APR 90) route is northward from present location turning

  northwesterly to go between Haiti and Cuba (see arrowed line on Map, Fig 3).
- 6. (S/STD) Give the date and location of the transfer point: Search for

# Approved For Release 2003/09/03 : CIA-RDP96-00789R000700240002-7

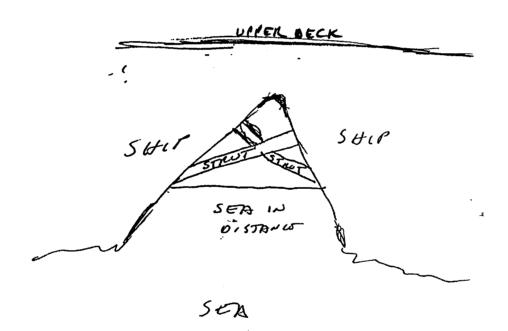
### S E C R E T STIPPLED NOFORN SPECIAL ACCESS REQUIRED

a transfer point turned up a scheduled on-loading of a very large amount of drugs, presently scheduled to happen on or about 12 SEP 90 on the northern coast of Columbia (see Map, Fig. 3).



SHIP BODY

F14. 1.



F14. 2

# Approved For Release 2003/99/03-1614-RDPR6100789R000700240002-7 SPECIAL ACCESS REQUIRED

# REPORT OF REQUESTED INFORMATION

0830-09306 9APR90

Reva. by Source	025	Source #	# 374-0006-90	Requestor Task
ACSI Task # Returned to P.O. 29	04/04/90	Rovd. by Source Returned to P.O.	9015	ACSI Task #

3. If so, where on the vessel is it located?  RESPONSE: At ES near the water line,  4. Identify (name and description) any associated vessel or vessels.	1.	Identify (name and description) the probable narcotics smuggling mothers known by call sign
RESPONSE:   Jest, Cocaine.  3. If so, where on the vessel is it located?  RESPONSE:   At Es near the water line.  4. Identify (name and description) any associated vessel or vessels.		
RESPONSE: JC, COCAINE.  3. If so, where on the vessel is it located?  RESPONSE: At ES Near the Water inc.  4. Identify (name and description) any associated vessel or vessels.	2.	Is the vessel carrying contraband?
3. If so, where on the vessel is it located?  RESPONSE: At ES Near the Water line.  4. Identify (name and description) any associated vessel or vessels.		
RESPONSE: At Esnearthe Water line.  4. Identify (name and description) any associated vessel or vessels.		
4. Identify (name and description) any associated vessel or vessels.	3.	If so, where on the vessel is it located?
4. Identify (name and description) any associated vessel or vessels.		RESPONSE: At Es near the water line.
4. Identify (name and description) any associated vessel or vessels.	er.	
RESPONSE:		RESPONSE:

# Approved For Release 2603/09/03 ተርኩት ይመን 98 መመሪ 89 R000700240002-7 SPECIAL ACCESS REQUIRED

# REPORT OF REQUESTED INFORMATION

Source #

Requestor Task # JT4-0006-90

	ACSI Task # 9015 Returned to P.O/_/_
E	SSENTIAL ELEMENTS OF INFORMATION REQUESTED IN ORDER OF PRIORITY Continue
51	. What is the route and speed of advance of the mothership (last known location
	was 12 06'N / 73 07' W between 0800-1100 hours on 5 apr 90)?
	RESPONSE: The vessel initially went in a
	Southwestern direction and then circled around
	Haiti to its current location of 21°N-73°W.
6.2	Give the date and location of the transfer/off-loading point.
	RESPONSE: The VESSEL is headed for the
	Caicos Islands to 22°N-68°W.
•	
7	
	RESPONSE: A transfer is involved to a little
	Ship at this location in amatter of days.
7	<del></del>
4	• •
	RESPONSE:
:	
P	ROJECT OFFICER'S COMMENTS

The vessel initially went in a southwestern direction and then circled around Haiti to its current location of 21°N - 73°W. It is moving fast, carrying cocaine, and is headed for the Caicos Islands to 22°N - 68°W. A transfer is involved to a little ship at this location in a matter of days. The drugs are aboard the main vessel at E5 near the water line.

TITUE TENERS TO THE TOTAL STREET

SG1A

HANDLE VIA STIPPLE CHANNELS ONLY

SECRET/NOFORN

CLASSIFIED BY: HQDA (DAMI-FO)
DECLASSIFY ON: OADR

2 3	BAppro	ved For Relea	se 2003/09/03	CIA-RDP96-0	0789R0007002	4000	4	
LOCATION OF CONTRAB								1
on Box	RO							Ta
								α)
								4
				×	. * *	4 1 A.	34 Av	5
						and the second of the second o		6
				·				7
					,			8
						1. 1. 1. 1. 1. 1. 1. 1. 1. 1. 1. 1. 1. 1		9
		in a second of the second of t					S. <b>¥</b> ¥89×111+ 11+ 11+ 11+ 11+ 11+ 11+ 11+ 11+ 11	10

# Approved For Release 2003/09/03: CIA-RDP96-00789R000700240002-7 SECRET STIPPLED NOFORN SPECIAL ACCESS REQUIRED

# REPORT OF REQUESTED INFORMATION

1000-1100 MS

Requestor Task # 374-0006-90	Source #
ACSI Task # 9015	Returned to P.O/_/_
ESSENTIAL ELEMENTS OF INFORMATION	REQUESTED IN ORDER OF PRIORITY
knownby call sign	probable narcotics smuggling mothership
RESPONSE: <u>Description</u> on s IS "Santa Baribe" or	ketch # 1 Name of ship santa caemer".
Is the vessel carrying contraband?	hes the vessel is carrying
CONTENCEND	
RESPONSE:	
	·
If so, where on the vessel is it loc	ated?
(See skutch # 2	
	scates Aft & on ouch. It Is
	NAMBE PLASTIC DOWNS, WHICH
	surs or flotation devices.
. Identify (name and description) any	
response: Nove available	
PROJECT OFFICER'S COMMENTS	
<del></del>	·

S E C R E T STIPPLED NOFORN SPECIAL ACCESS REQUIRED Handle Via SKEET Channels Only

TEAMINITED 4 APRIL

SG1A

# Approved For Release 2003/09/03: CIA-RDP96-00789R000700240002-7 STIPPLED NOFORN SPECIAL ACCESS REQUIRED

# REPORT OF REQUESTED INFORMATION

	/000	-11106 9APR90
Requestor Task # <u>JT4-0006-90</u> ACSI Task # 9015	Source # Rovd. by Source Returned to P.O.	032 04/09/90 04/09/90
nosi rasa w		DRIODITY Com

nat is the ro	oute and speed of advance of the mothership (last known locat
as 12 06'N /	73 07' W between 0800-1100 hours on 5 apr 90)?
RESPONSE: 20	0-25 knots North worth East (hading 022°)
this is	sporadie with numerous stops of
anall	un obtrusive porets-
ive th <b>e</b> date	and location of the transfer/off-loading point.
ESPONSE:	17 APRIL 90 at 46 02'N/62 05 W
during	y conver of darkness.
	Ž
What is THE	CURLENT LOCATION.
What is THE	CURRENT LOCATION?
	EURRENT LOCATION?  24 05'N/64 05'W (1070 EST GAMAGE
ESPONSE:	
RESPONSE:	
RESPONSE:	

B C Approved For Releas	2003/09/03 : QIA-R	DP96-00789	9R000700240	<sub>002-7</sub> G	H	
			LOCATI	on of	V:032	
			CONTRA	BAND VESSEL		1
					-	-
						- 1
						4
e e e e e e e e e e e e e e e e e e e		A				5
The state of the s		ў 2 да — А				6
					•	7
	6-17 - ORANCE ON	DRUM:	S_>/	£)		8
		Deck.		B		9
		1				K

# Approved For Release 2003/09/03: CIA-RDP96-00789R000700240002-7 SPECIAL ACCESS REQUIRED

### REPORT OF REQUESTED INFORMATION

Source #

Requestor Task # 374-0006-90

SG<sub>1</sub>A

SG1A

0900-1000 MS 9 APR 90

079

Rovd. by Source 091 9015 ACSI Task # Returned to P.O. ESSENTIAL ELEMENTS OF INFORMATION REQUESTED IN ORDER OF PRIORITY Identify (name and description) the probable narcotics smuggling mothership known by call sign RESPONSE: SG1A Is the vessel carrying contraband? 2. Current of FloaneD RESPONSE: Smaller See If so, where on the vessel is it located? DUND RESPONSE: Symo Identify (name and description) any associated vessel or vessels. **RESPONSE:** PROJECT OFFICER'S COMMENTS

Transmitted 9APR90

# Approved For Release 2003/09/03 CIA-RDP96-00789R000700240002-7 SPECIAL ACCESS REQUIRED

# REPORT OF REQUESTED INFORMATION

į	Requestor Task # JT4-0006-90   Source # 079 Revd. by Source 04/49/20	
[	ACSI Task # 9015 Returned to P.O/_/_	
E	SSENTIAL ELEMENTS OF INFORMATION REQUESTED IN ORDER OF PRIORITY Continued:	
51	. What is the route and speed of advance of the mothership (last known location	
	was 12 06'N / 73 07' W between 0800-1100 hours on 5 apr 90)?	).
•	RESPONSE:	
		SG1A
6.2	. Give the date and location of the transfer/off-loading point. The	] <sub>_</sub>
SG1/	A OFF-loaded its contraband outo a smaller	2
	RESPONSE: Vessel at grage compinates 15° 26" N	
	and byou. This Fransfer occurred 2-3 Days	
	ago. The smaller vessel is currently	<b>-</b> ·
	locateo at gros. coordinates 32053 N GHA	
	65024 W. The smaller vessel will OFF-load	
	RESPONSE: the contrabano at Savannah Grengia.	HEV!
	The oldinate Destination of the contrabans	5
'n	is Augusta Genara.	-
4	. After the transfer of Drugo, the	
SG1	A Sailed-South and is currently	roe
	RESPONSE: Located at Georgetime, Guyana.	ic H
		etd Pr
<del></del>		AMA
P	ROJE <del>CT OFFICER'S COMMENTS</del>	~

l⇒ <sub>Api</sub>	proved For Rele	ase 2003/09/	03 : CI <del>A-R</del> DP9			H 476	
					LATION OF PABAND BOARD VESSEL	V: 079	
	+				14 2		
	-		(1) (1) (1) (1) (1) (1) (1) (1) (1) (1)	1944 (1944) 1944 (1944)			6
				il Mary parties in			7
							2
				ja B <b>a</b> govinská a s			G
					化原金 医原体 化磨液蒸汽机 (1)	*	10