Approved For Release 2003/09/10 : CIA-RDP96-00788R000400370001-8

SECRET

INSCOM

GRILL FLAME

PROGRAM

SESSION REPORT

CLASSIFIED BY:MSG,DAMI-ISH
DATED: 051630ZJUL78
NOT RELEASABLE TO FOREIGN NATIONALS REVIEW ON:

CONTROLLED BY:MSG,DAMI-ISH
DATED: 051630ZJUL78
REVIEW ON:

CONTROLLED BY:MSG,DAMI-ISH
REVIEW ON:

CONTROLLED BY:MSG,DAMI-ISH
DATED: 051630ZJUL78
REVIEW ON:

CONTROLLED BY:MSG,DAMI-ISH
REVIEW ON:

CONTROL

This document is made available through the declassification efforts and research of John Greenewald, Jr., creator of:

The Black Vault



The Black Vault is the largest online Freedom of Information Act (FOIA) document clearinghouse in the world. The research efforts here are responsible for the declassification of hundreds of thousands of pages released by the U.S. Government & Military.

Discover the Truth at: http://www.theblackvault.com

-SECRET

SUMMARY ANALYSIS

REMOTE VIEWING (RV) SESSION D-25

SG1

1. (S/NOFORN)	This report documents a remote viewing session conducted in
compliance with	a request for information on a target of interest. The
mission was to	

- 2. (S/NOFORN) The remote viewer's impressions of the target are provided as raw intelligence data and as such have not been subjected to any intermediate analysis, evaluation or collation. Interpretation and use of the information provided is the responsibility of the requestor.
- 3. (S/NOFORN) The protocol used for this session is detailed in the document, Grill Flame Protocol, AMSAA Applied Remote Viewing Protocol (S), undated.
- 4. (S/NOFORN) Following is a trancript of the viewer's impressions during t remote viewing session. At TAB A are drawings made by the remote viewer reference his impressions of the target site. At TAB B is target cuing information provided the remote viewer.
- 5. (S/NOFORN) This session was conducted concurrently with Session D-24.



TRANSCRIPT

REMOTE VIEWING (RV) SESSION D-25

TJ	ME

#66: This will be a remote viewing session for 0830 hours, 4 September 1980.

Relax and concentrate now. Relax. Relax and focus your

SG1B

to me.

PAUSE

+08 #66: Describe the vehicles to me.

#10.5: They are...those that I've seen are...lorry types...having, uh, snub-nosed front ends and...moulded (phoenetic) uh, round fenders. They're entering a wadi or a gorge, shallow gorge... It's, um, grassy here though. There are, uh... short grasses along the road. It's like a...there are some mountains in the background, which is to the...I think it's to the northwest, and those mountains are very rugged and ...barren....

#56: Describe your position of perspective.

#10.5: Now I am...up and, uh, over the lip of the depression...
about, um, 100 feet and watching this curving convoy going
down this...cleft. They are proceeding down the...the
gap. They go down it, in a southeasterly direction, or
southern direction...more southern. If the mountains are
northwest this is more south. And they, uh.....

PAUSE

+12 #10.5: I saw one tactical vehicle earlier, but now all I'm seeing is...a string of these lorries. It is warm, and it is dry. They are proceeding...they move maybe, I don't know, it's

Approved For Release 2003 03/10 (CAR) 296-10788R000400370001-8

#10.5: maybe only a quarter of a mile down the—this gash in the terrain. And they climb out...and move on. In that, general southeasterly direction.

#66: At this time move your perspective even higher and describe where this is in the world.

PAUSE

#66: Okay, we'll stop the session.

#10.5: Okay, this thing is about...I've drawn it a lot narrower than it really should be in perspective so let me go over this. It's more like that fat, stubby, lorry type of vehicle. With a rounded top. Draw this thing again.

PAUSE

There, that's more like it. Love it, love it. Now that's more the size of the proportions of the thing. It's got the ro-, rounded, bulbous fenders, but it has a front that looks like the front of our old half track. It's the - wheet! (phoenetic). You know, it's very, very angular hood comes down in a triangle but it's got rounded fenders. I don't know if that's...you know. I know there's a goddamn fender here somehow.

#66: Now you say that you saw a, uh, convoy of these. And I eventually wanted to, when we, we're gonna get around to it in the session, to have you tell me about the size of this convoy. But we never did get around to-

#10.5: Yeah. I was playing with numbers all that while I was quiet. It did not appear to be a large...large convoy. This thing is, well, okay...let me see this is an OD lorry. That's one vehicle type that I saw. An OD lorry, ah, with hard sides and top. I had the feeling that this was similar to our radio van. Okay? You know, the kind that we have that ... on a five ton truck the sides pop out and you end up with a command post and radio facility inside it and everything. I had a feeling that this is like this. I, I thought of that when I saw this vehicle, because it was hard sides and had a curved roof. And st- it wasn't just canvas top, it was a hard top. And it, I thought...thought of... of our US five ton Command Signal van. Signal, uh...what do you call it? Command signal, uh, truck. Okay? That was the thought that occurred when I saw this thing. I'll call that one, and I'll go on and review that.

I had a feeling, in the very first part of the session which was un-talked about until later was, I had the feeling of a armored vehicle, like a...the old rounded top, and this was only seen from an angle on my left shoulder.

Approved For Release 2003(03) 0 : CIA RD 796-00788R000400370001-8

#10.5:

Okay. Anyway, here you are...Okay. This is the feeling, see. Like there was one tank like a...an old rounded turret, small...rounded turret tank. Like T-55 leading... uh, uh, like it was in the lead. Because when I was up above and I was looking at this string of vehicles, had the, just sort of the thing that, "Oh, well they got one tank up front, but it's not really part of the unit." You know, it's just an escort, you know, clearing the road or doing whatever comes naturally, why they have tanks, you know. Old, small rounded turret tank like T-55 leading... convoy. Okay. All right. So that's that.

And then there are other vehicles back here. Okay. And this is to the northwest, these are the rugged ...rugged barren...hills. Okay. And this is...short...brown... grasses. It was almost as though wheat had been cut, you know, it was that...stubby and hard, okay. It was not blowing elephant grasses or stuff like that. It was only like two or three inches and it was almost like it would been, had been mown. Because you know that's left when you mow a wheat or a hay field, is just the stubby hard diameter stalks. And it's very, very brittle and if you walked in it barefooted it's hurt your feet, because you'd be stepping on these pins. Okay. Short brown stubby... grasses, okay, were all around along the side of the road. And then this, between the barren hills and the edge of this thing that I called a wadi or a gorge or a cleft is just flat rolling plains.

All right. The ter-, the terms		and this funny
thing which I	don't know	how the hell
pronounce, to spell it is		
these things occurred to r	ne when I wa	as hovering over
the lip of this crack watching t	these vehic	les come down by
my right and go bump! and then g	go down into	this rather
slight, not really a steep gorge	e like the l	Rocky Mountains
or anything, just maybe a hundre	ed foot dite	ch, you know,
they go down in that. And these	e were just	occured spon-
taneously. UhOkay, and,	uh	

SG₁

SG1A

SG1A

#10.5: Well, anyway, here the trucks have to.....two wheels in the back. Okay. These thing have to go over and down the lip. It's okay, I know this is all irrelevant to you anyway. An' here in the background you can see the other, in places this wadi becomes steep, or whatever it is. The gorge, it's not really a gorge, it doesn't classify to be gorge. It's like a ditch, not, it's like a big ditch or a, uh...but it's natural, you know, it's ruggedly natural. It's not a manmade thing. Some places it's really steep and other places it's tapered. Anyway, and here's the horizon. Okay. Now the vehicles go down and they go down to what's the east, the west side, and then they would, are moving down sort of across the ditch, and then they were coming back up and then they were continuing on in that direction like this. Okay? Towards the horizon.

#66: Okay.

- #10.5: They're moving. And I had the feeling that they were moving some distance. You know, they were not like just going four miles. They were like going 50 miles or 75 miles towards this blank— and it is, just a blank horizon.
- Most the question that I had asked you just before we were stopped by the workmen outside, uh...was a high altitude shot, and where in the world this might be. And you were working on that for a considerable period of time and then we were interupted by the workmen outside pounding on the walls.
- #10.5: Yeah, you just can't win. Okay. Let me touch up this one here. Okay. The vehicles come over, they go down this edge then they go sort of quarter mile...down and across this, uh...cleft and then they climb back up a, a low spot. All right.

wadi, because that really was a descriptive term of it, having already had this weirdness of phonetically, and I know where the is. All these things occured spontaneously though. Uh...I...tried to do it as cleanly as I could, ag-, as a, as a clean shot at where the hell this place was. So, I, uh, envisioned a cer-, an, a rotating, a revolving globe. And every time I would ask myself where this was occuring I would get, the globe would stop with Africa. Okay...It would just, you know, was, it was like, like I take a blink out of the moving film, and it'd be Africa there, okay. Now where I believe, uh...we are talking about is the Middle Eastern shot that I got of impor-

tance is the bottom left hand side of the Red Sea and

Having, as I already said, having already used the terms

SG1

SG1

SG1A SG1A

across the Red Sea from Saudi Arabia.

Approved For Release 2003/09/40 - CIA_RDP96-00788R000400370001-8

SG1A


SG1A

SG1A

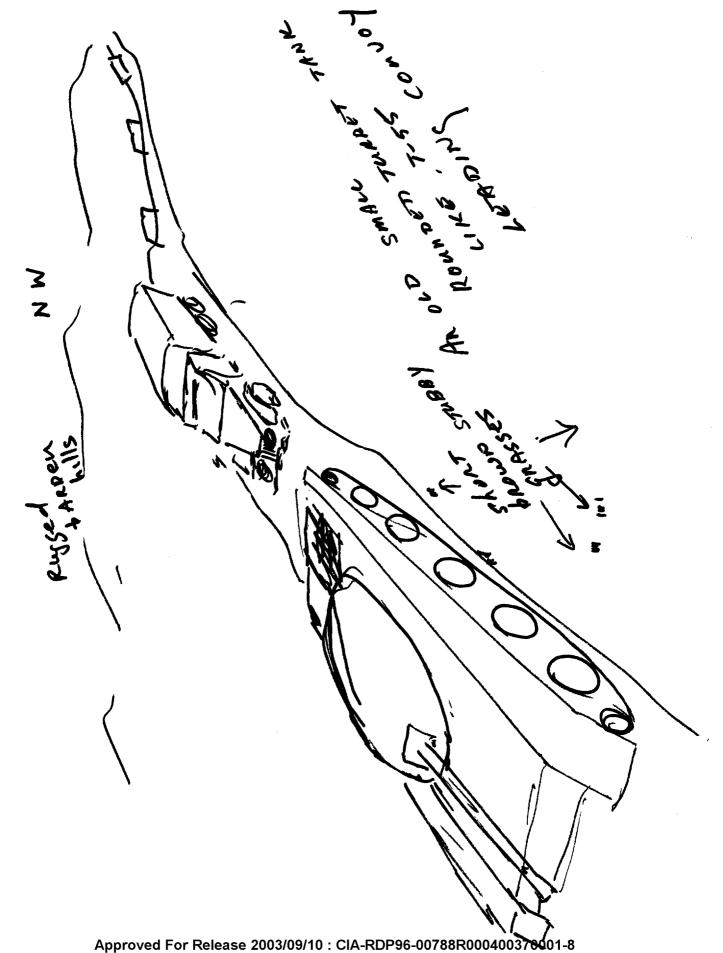
SG1A

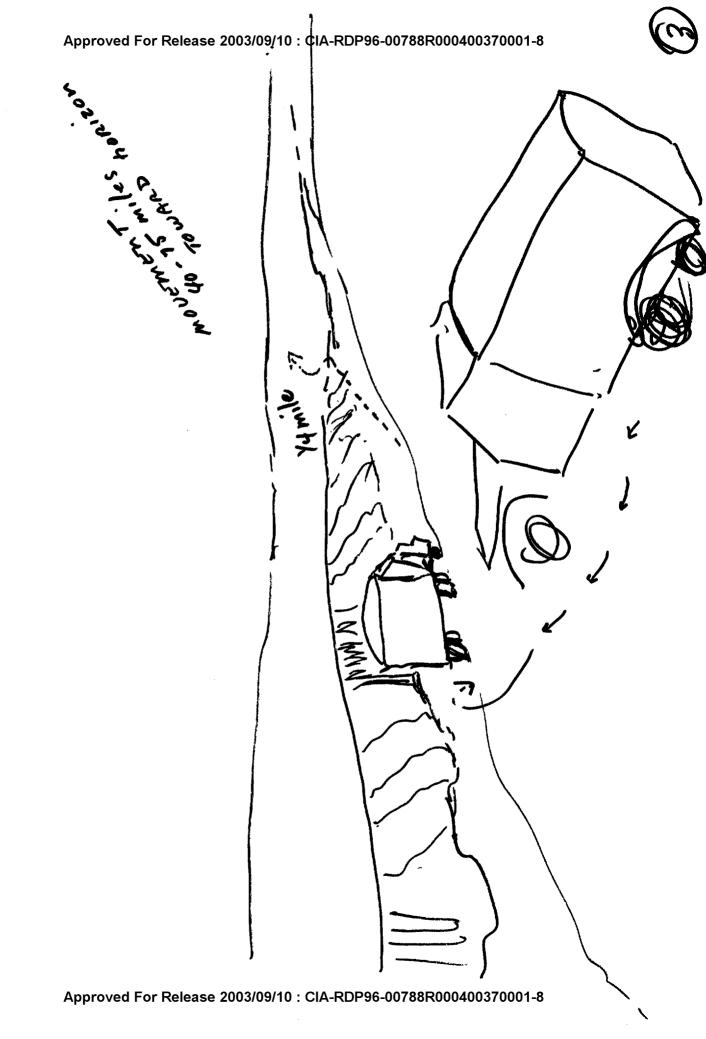
	#66 :	So these names that you've mentioned before, do you recognize them as-	
	#10.5 :	Yeah, I know where the region is.	SG1
	#66:	Where is that?	Α
	#10.5:	It's in	
	#66 :	Okay.	
٠.	#10.5:	In	
	#66:	Okay. So this-	
	#10.5:	An' it's a big area of activity.	
	#66 :	So this other imagery you got of your spinning globe imager seemed to validate those feelings?	y
	#10.5:	Yes. Yes.	
	#66 :	Okay.	
	#10•5 :	And I was, and that's why I did it that way is because I wanted to make sure I got a clean cut at it instead of somethin' else. Okay. To try to eliminate overlay. Uh, so anyway their ultimatethe ultimate thing I got here wasis, uh, shootis, uhI don't know precisely how this thing goes. This is, this isokay, are here. Okay. And, uhlet me see if I can remember my geography now.	SG1 A
SG1B		Anyway, the place that I had was, I was very clearly seeing the bump that shoots out into I guess it's the Indian Ocean here on the ver-, it's an elbow like thing. And that where is. Okay. And the whole area of interest, cause I went to this altitude, the whole area of interest was here in the Middle East, in the Eastern Middle, southeastern Middle East. I did not see any country areas or anything like that. What I did have the feeling of is that there was a general southeasterly movement, and that these, this outfit was going southeast. But that it was somewhere in the interior, it wasn't on the coast or anything like that. And that it was, the movement was likethat. You know, it was nondescript, but that it was somewhere inside the actual part of the map I was looking at, it wasn't on any identifiable terrain feature or anything like that.	₹s
	#66:		
		you see a, uh, caravan of trucks and one tank leading.	
		And, uh, you have, are of the opinion that this is located somewhere in	SG1
			Α.

TAB









TAB

Approved For Release 2003/09/10 - CIA PDP0 - 00788R000400370001-8

TARGET CUING INFORMATION

REMOTE VIEWING (RV) SESSION D-25

	1.	(s/noforn)	Prior	to	the	sessi	.on	the	remote	view	ver v	vas	told	that	dur	ing
SG1B																
	2•	(s/noforn)	At the	e be	egin	ning (of t	he	session	the	view	ver	was	provi	ded	the
		SG1B														

Court hand hand home water Approved For Release 2003/09/10 10/A-RDR96-00788R000400370001-8

NOT RELEASABLE TO FOREIGN ENTRONALS
IADPS-H-S SUBJECT: SPECIAL ANALYTIC REPORT INFORMATION (U) (Eate)
SECTION I
REPORT REQUIREMENT
1. (U) The information provided as enclosure to this report was obtained in response to a collection requirement provided by your office. The information is from an unconfirmed source, therefore caution is warranted in its use. This office has been tasked by the Commarking General, Intelligence and Security Command, to evaluate and comment on the operational value of the information provided, as well as to ascertain the accuracy of the source.
2. (U) In order to comply with this directive, request the information provided as an enclosure be evaluated and comments be provided this office no later than . This should be accomplished by responding to questions provided within Section III of this report.
3. (U) Section II contains special instructions for the analysts.
4. (U) Project Number: 8028 . (D-25)
5. (U) Requestor: SRD, ITAC, INSOM MAI FEYEREISEN.
6. (S) Source Number: 10.5 (D-25)
7. (S) Interrogator Number: 46.
8. (S) Date Information was Obtained: 4 55860 Times: FM 0820/TO .
9. (S) Specific information provided by the requestor in support of required sour
10. (4) Specific information provided to the interrogator to aid in source targeting was: SAME PARA 9
11. (11) Specific information provided to the source for target orientation was:

CLASSIFIED BY: MSG, HQDA (DAMI-ISP Dtd; O51630Z JUL ? Review On:

Approved For Release 2003/09/10 : CIA-RDP96-00788R000400370001-8

NOT RELEASABLE TO FOREIGN NATIONALS

12.	(5) Specific information requested by analyst:	SG1 B
13.	(U) Date information forwarded: 485780	
14.	(U) Has additional data been requested: YES NO	
15.	(U) Priority: URGINT ROUTINE	Applicate, operations
16.	(5) Remarks: THIS REPORT WAS PROVIDED IN CONJUNKTION WITH SE	Esseens
	D-ZH AND D-2:7. SEE ANALYST EVALUATION FOR THISE	
	s Essions.	
		فالمصابحة فاستحصاب فلنب متصيبيتها ويستبوه
	•	

SECTION II

INSTRUCTIONS TO ANALYSTS

- 1. (U) The material you have been given to review has been acquired from a new and potentially valuable source of intelligence. Work is currently being conducted on how to improve the accuracy and reliability of the data. Your attention to the evaluation sheet and your remarks will be the basis for our assessment of this new collection technique. Therefore, the effort you expend will greatly assist us and will ultimately result in you receiving more information of increasing accuracy and reliability.
- 2. (U) While formulating your judgements concerning the information provided, the following comments concerning this new source of intelligence may be helpful. Foremost, the information is likely to consist of a mixture of correct and incorrect elements. Specifically:
- a. (S) The <u>descriptive</u> elements are generally of higher reliability than <u>judgements or labels</u> as to what is being described (recreational swimming pool may be mistaken for water purification pools, an aircraft hull may be mistaken for a submarine hull, etc.). Therefore, seemingly appropriate descriptive elements should not be rejected because of mislabeling.
- b. (S) The data often contains gaps (in a 3-building complex, for example, perhaps only two of the buildings may be described, and an airfield may be added that isn't there). Such gaps or additions should not be taken to mean that the rest of the data is necessarily inaccurate.
- 3. (S) Therefore, a recommended approach is to first examine the entire information packet to obtain an overall flavor of the response, reserving final judgement even in the face of certain errors, and then go back through for a more detailed analysis.
- 4. (U) If you have questions regarding the data you have received, or its evaluation please contact this office (IAOPS-H-S) at any time.

Approved For Release 2003/03/10: 213-275206-00788R000400370001-8

NOT RELEASABLE TO FOREIGN NATIONALS

SECTION III

TARGET EVALUATION

1. (U) For the summary evaluation, please ACCURACY* of the submitted material.	se check	the foll	owing bo	Oxes as	to the	
	UNK	0	1	2	3	n/a
a. (S) Geographical locale description (terrain, water, etc.)						
<pre>b. (S) Large-scale manmade elements (cities, buildings, silos, docks, rail- road lines, airfields, etc.)</pre>						[-]
<pre>c. (S) Small-scale manmade elements (antennas, computers, tanks, missiles, offices, etc.)</pre>						
d. (S) General target ambience (research, production, administration, storage, troop movements, naval activity air activity, weapons testing, etc.)	11			90		
e. (S) Relevant specific activities (nuclear testing, missile firing, CBW storage, ELINT monitoring, etc.)						
f. (S) Personality (physical descriptions, actions, responsibilities, plans, etc.)						
2 (S) Caronall Hislister MONTE [] MAN	THAT I	130'0'8'	п	impy ite	יזי ויניים:	



CANNOT BE DETERMINED

3

^{*}Definitions for the accuracy scale are as follows: C=little correspondence (Self explanatory.)

¹⁼Mixed results (Mix of correct and incorrect elements, but enough of the former to

indicate source did collect against target.)
2=Good (Cood correspondence with several elements matching, some incorrect information.)
3=Excellent (Good correspondence with unumbiguous unique matchable elements and relatively little incorrect information.)
UNK=Unknown. 'MA=Not Applicable.

Next 3 Page(s) In Document Exempt

Approved For Release 2003/09/10: CIA-RDP96-00788R000400370001-8 NOT RELEASABLE TO FOREIGN NATIONALS

3. (U) Detailed evaluation sheet: Specific Transcript/Drawing Items ACCURACY* a. () b. (c. () d. (e. ()f. () g. (·) h. (j. () Any additional comments which you wish to provide should be noted here:) Any positive recommendations which you wish to provide should be noted 5. (here:

Approved For Release 2003/09/10: CIA-RDP96-00788R000400370001-8 NOT RELEASABLE TO FOREIGN NATIONALS

6. (S) Is additional information desired? YES NO A. (S) Priority: UNGENT Date

b. (S) Items:

(1.)

(2.)

Sand S. Tan

(Signed) SICHATURE

PAGE S. FEVEREISEN

(Printed) NAME, GRADE

SRD, MC, NSOM

(Printed) TITLE, or OFFICE