Approved For Release 2003/09/11 : CIA-RDP96-00788R001400270001-8

880-T |- Eyes/Knowledge SG1J Only ~ \checkmark Approved For Release 2003/09/11 : CIA-RDP96-00788R001400270001-8

This document is made available through the declassification efforts and research of John Greenewald, Jr., creator of:



The Black Vault is the largest online Freedom of Information Act (FOIA) document clearinghouse in the world. The research efforts here are responsible for the declassification of hundreds of thousands of pages released by the U.S. Government & Military.

Discover the Truth at: http://www.theblackvault.com

INSCOM GRILL FLAME PROGRAM

SESSION REPORT

CLASSIFIED BY: MSG, DAMI-ISH 0516307 JUL78 REVIEW ON: <u>March 2002</u>

NOT RELEASABLE TO FOREIGN NATIONALS

ORCON

SUMMARY ANALYSIS

REMOTE VIEWING SESSION 880

1. (S/NOFORN) This report provides documentation of a remote viewing session conducted for training purposes only.

2. (S/NOFORN) The protocol used for this session is detailed in document GRILL FLAME Protocol, AMSAA Applied Remote Viewing Protocol (S), undated.

3. (S/NOFORN). Post session analysis on target viewing indicates the viewer had a considerable amount of correlation. The viewer's attitude was positive.

4. (S/NOFORN) Following is a transcript of the viewer's impressions during the remote viewing session. At TAB A are drawings and narrative made by the viewer. At TAB B is target cuing information. Also included is available target data.

Admin Note: equipment malfanctions, Transcript incomplete. Very good session. MAG 9 apr 82

TRANSCRIPT

REMOTE VIEWING SESSION #880

d

#66 :	This will be a remote viewing session for 29 March 1982. Focus your attention now on the target designate at the following coordinates:
	34 degrees, 39 minutes, 00 seconds North 91 degrees, 54 minutes, 00 seconds West
	Focus now and describe the target area to me.
#25:	Aerial viewCanada.
#66:	Describe the imagery whichmakes you say Canada. Canada is a conclusive statement.
#25 :	Static on the machine), <u>Morth America</u> , upper portion.
#66 :	Describe. Do you see a visual map? Do you see a shape that looks like the continental mass? What is the perception that makes you say this?
#25:	Globe, picture.
#66 :	All right.
#25 :	North America. Upper half
#66 :	Focus now closer:
	34 degrees, 39 minutes, 00 seconds North 91 degrees, 54 minutes, 00 seconds West
#25:	Waterlake typesmall lakes, big lakes
#66 :	Explain associated imagery which gives you overlay.
#25 :	Clear image, Pontoon raftdrumsand wood on 50 gal drums
#66 :	Is it overlay as opposed to imagery?
#25 :	I don't know.

- #66: Look
- Look for the target:
 - 34 degrees, 39 minutes, 00 seconds North 91 degrees, 54 minutes, 00 seconds West

#25: Manager Leace...memory trace...Waldens Pond, Boston.

- #66: Not understood...coordinate
- #25: Imagery of Boston and Logan Airport..highway in Boston tunnel...aerial view of the Great Lakes.
- #66: Describe relative position of observation.
- #25: Above...southeast.
- #66: Okay. Instead of looking at the lakes look straight.
- #25: X shape...highway
- #66: Move down.
- #25: Green grass around X shape highway overpass...one highway goes under another one.
- #66: Describe the area surrounding the area.

34 degrees, 39 minutes, 00 seconds North 91 degrees, 54 minutes, 00 seconds West

- #25: Spruce trees...evergreen...Spruce trees...evergreen...Spruce trees...evergreen...Spruce trees...evergreen...Spruce trees...spruce trees.
- #66: Describe the area to me.
- #25: Changing shapes square and round and round
- #66: Stand at the building describe the area surrounding it.
- #25: Pine trees...memory trace...OCS Company buildings.
- #66: Focus on:

34 degrees, 39 minutes, 00 seconds North 91 degrees, 54 minutes, 00 seconds West

2

- #25: Grass area...buildings fields....grassy area...rolling hills.
- #66: Go on.
- #25: Tower...frame construction...underground.
- #66: I have no further questions concerning the target. However, I would like to provide you with the opportunity to comment as you see fit, without questions, on the target.
- #66: Tell me about your feeling.
- #25: Feel closed in around me...trapped...display... farm equipment... That's all.
- #66: Okay. Remembering now everything that you've perceived prepare to draw the perceptions that you have had.

(DRAWING NARRATIVE AT TAB A)

Ł



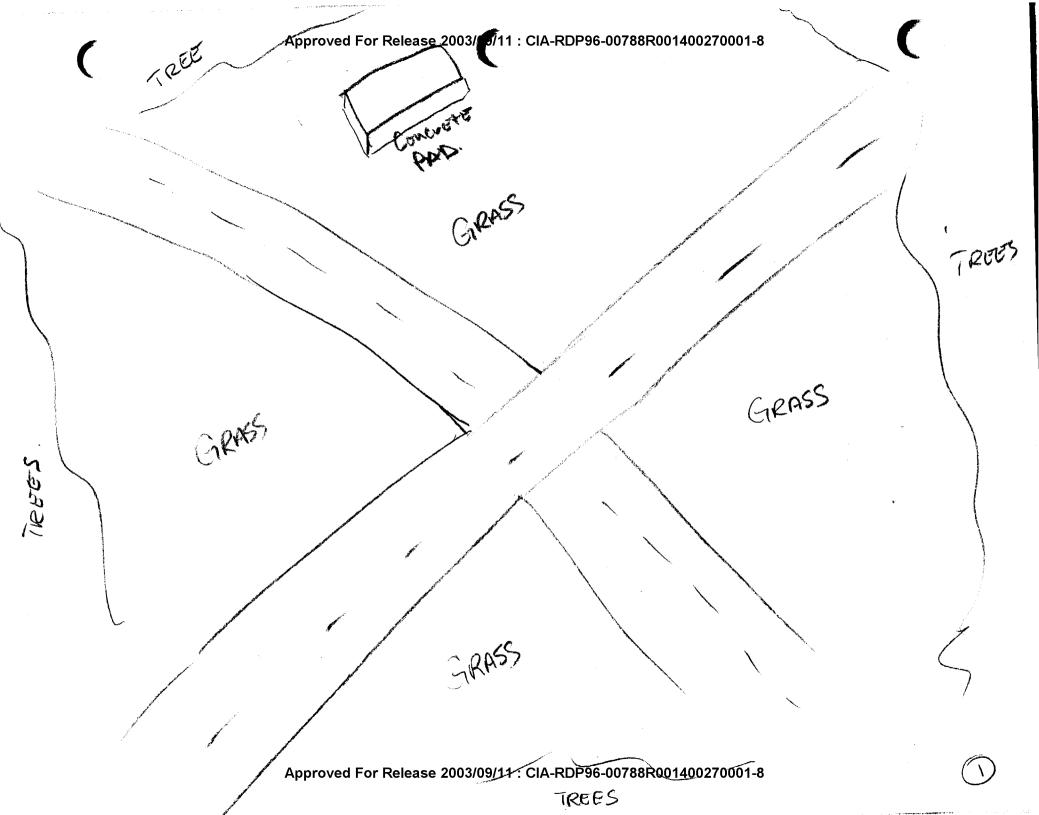
REMOTE VIEWING SESSION #880


(DRAWING NARRATIVE)

#25:

- We'll describe the drawings now. My first image ...drawing is the drawing of the X that was reported soon after I had the aerial image of the Great Lake area...and went down ...attempt to drawiing..... that X I think it was highways road intersections. Each of these four corners are triangles of the X where grassy areas. The upper one had concrete pad which I've drawn in there. I tried to do everything I could to make the concrete pad to make it into something. It didn't turn into anything. I tried to put a ...(not audible) that stuck around for a little while and (not audible) so I didn't draw one (not audible) underground facility. If it's an underground facility it's inside a three foot deep concrete pad. Because that's all I could get out of it. There were trees surrounding the area. Those were evergreen trees, and then i had some overlay problems. I saw a road on a farm in Alabama when I was younger we had a farm there... I saw cultivated fields. Like the fields we had where we grew crops.
- #66: Okay. Let me understand what happened to you mentally here. Your first thing was you actually saw a memory trace of the farm you grew up on.
- #25: Yes.
- #66: Then what happened?
- #25: Then, well, I actually saw a part of it (not audible) road that bordered a field and, of course (not audible) ...This is a particular one that I liked, I guess, because it had a few trees between the raod and field.
- #66: Okay. And, that was readily identifiable to you? You remembered that.
- #25: Yes. I remember that from memory.
- #66: And, then what happened?
- #25: Then I saw the cultivated field. Then I saw farm equipment like thrashers..large expensive..

#66:	That's fine. You're thinking too much. Spit out the words. What are theland mass, middle America land mass. What other big things do you have? Outside, inside combinations, maybe.
#25:	Yeah.
#66 :	Also, you havewhat else?
#25 :	I don't know what you're asking for.
#66 :	Cultivated lands
#25:	Oh, yeah, yeah. Farm equipment, cultivated lands road X shapefieldstrees. It was fairly new.
#66 :	Okay. Anything else?
#25:	No.
#66:	Okay. Fine.

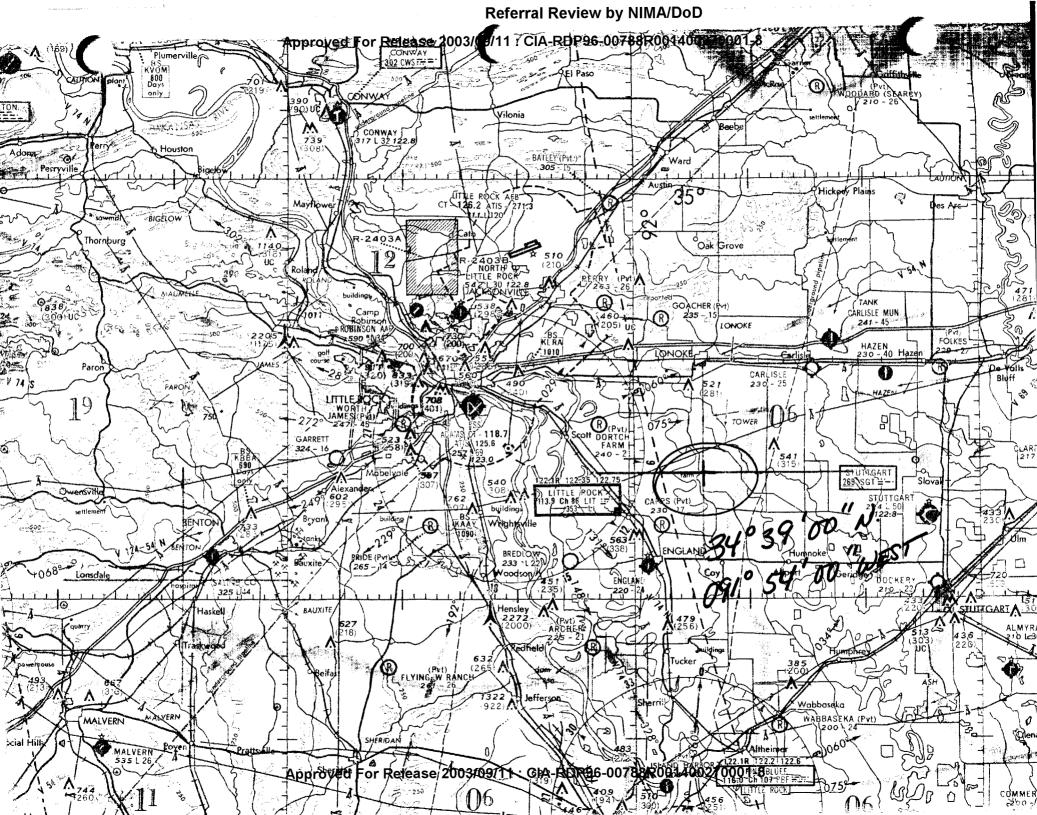




٤

2.

TAB



۰.

34° 39' 00" NORTH 091° 54' 00" WEST-

•



Approved For Release 2003/09/11 : CIA-RDP96-00788R001400270001-8