

INSCOM GRILL FLAME PROGRAM

SESSION REPORT

CLASSIFIED BY:MSG,DAMI-ISH DATED: 051630ZJUL78 NOT RELEASABLE TO FOREIGN NATIONALS REVIEW ON: Mar 2001

Approved For Release 2003/09/09: CIA-RDP96-00788R00060013000122 FLAME

This document is made available through the declassification efforts and research of John Greenewald, Jr., creator of:



The Black Vault is the largest online Freedom of Information Act (FOIA) document clearinghouse in the world. The research efforts here are responsible for the declassification of hundreds of thousands of pages released by the U.S. Government & Military.

Discover the Truth at: http://www.theblackvault.com

SUMMARY ANALYSIS

REMOTE VIEWING (RV) SESSION DCC-07

1. (S/NOFORN) This report documents a remote viewing session conducted in compliance with a request for information.

2. (S/NOFORN) The remote viewer's impressions of the target are provided as raw intelligence data, and as such, have not been subjected to any intermediate analysis, evaluation or collation. Interpretation and use of the information provided is the responsibility of the requestor.

3. (S/NOFORN) The protocol used for this session is detailed in the document Grill Flame Protocol, AMSAA Applied Remote Viewing Protocol (S), undated.

4. (S/NOFORN) Following is a transcript of the viewer's impressions during the remote viewing session. At TAB A are drawings made by the remote viewer reference his impressions of the target site. At TAB B is target cuing information provided the remote viewer.

NOT RELEASABLE TO FOREIGN NATIONALS ORCON





TRANSCRIPT

REMOTE VIEWING (RV) SESSION DCC-07

TIME

This will be a remote viewing session for 27 March 1981; mission time is 1400 hours.

PAUSE

#14:

#14:

All right #01, the time is now 1400 hours. Your mission for today is to locate Army Helicopter 711. Its last known position was 04 degrees, 28 minutes south/ 79 degrees, 15 minutes west. This is a point southwest of a village known as Yangana. I want you now to scan a 15 mile radius around this point in search of Army Helicopter 711. Again, the coordinates are:

04 degrees, 28 minutes South 79 degrees, 15 minutes West

I want you now to relax and focus on 711.

PAUSE

#01**:**

+02

I'm getting.....trying to superimpose circle over it. I'm getting a scribble down the right side of this circle.only signifies a river.....almost, the river almost forms a up and down zero one eighty line through the circle of the compass. There apparently is a.....flashing symbolism on my....left....facing down on a simple area. Trying to see some...... Just a minute.

PAUSE

+05 #01:

Sign of the circles over the village I get a.....like a... almost a due west...feeling...and, you turn 10 degrees south of due west...damn...now, let's see...I'd be...260 degreesgoing that direction I fly, flying down a....I'm going towards a mountain range. Like a...looks like a diagonal valley across my front.....that direction about 12 miles... 12 miles to the edge of the valley wall..... It's like..... 'most a flat top ridge....side the mountains....seem to be some kind of a dark rift or cleft or something running..... the back side of the valley going south......deep valley..... Then about 12 miles, almost due west of this village is the place you want to go, I think.....Think my center's off from the village. Just a minute.

PAUSE



Approved For Release 2003/09/29: Charton P6-00788R000600130001-2

#01: And, it's southwest...center of my circle seems to be southwest of the village. That's all I get.

PAUSE

- #14: Can the wreckage site be seen from overhead? Can the wreckage....
- #01: Just the....just the entry point and the trees. But, I suggest that, that probably can be seen with....with infrared. Think infrared would pick it up. I get a....like an elongated, triangular shape....when I think infrared, I get this triangular shape. Hard to see from overhead. Some trees aretrees are so thick.

PAUSE

- #14: Is there any significant land mark near the wreck that could be identified?
- #01: Yeah. Just the....flying from the point given in the coordinates....there's a distinctive outline to the front..... flat top ridge. The mountain range in the rear and the left turn in the valley with the diagonal, and kind of like a black line or something...... That's all I got.

PAUSE

- #14: Okay. I have no further questions at this time. Is there anything you can add that may help us locate the wreckage of 711?
- #01: This 260 degrees from the compass are from the location, and about 12 miles out.
- #14: Okay. Is that 260 degrees from the coordinate.....
- #01: Yes.
- #14:or for the village.
- #01: From the coordinate.
- #14: Okay.
- #01: That's all I got.
- #14: Very good. Take a deep breath, stretch your arms and legs; we're now ready for debrief.

Approved For Release 2003/00/00 00 A = DP95.00788R000600130001-2

+10

#01**:**

Okay. On page 1. What I've drawn is a dotted circle which represents a 15 mile radius. I'm sorry, diameter. And, in the center is the coordinate that you gave me. The target coordinate..... And, on the right is a river with a village and the 260 degree, the 260 degree arrow with a dotted line showing the direction from the center. This would have to be a 15 mile radius. Incidentally, I'm sorry, I said diameter before, but that's wrong. It's a 15 mile radius, 30, 30 mile diameter, and about 12 miles out from the center of the coordinate location where I drew another arrow, is the crash site. And, I tried to do a little topographic map of that....there.... It's like on the edge of a valley.

#01**:**

Page 2 represents the way this looks as you're approaching it... flying at 260, and what it essentially is, is a very large range of mountains directly to your front...and then there's a crisscross valley. One that runs diagonal to the flight path..... and one that runs diagonally the other way to the flight path. And, in the side of this tabletop hill, which is dead center, is the impact area. Now, there's something black here in two places that I darkened in with pen. I don't know if it's a vegetation change or missing vegetation or what it is, but it's readily discernable by eye as you're coming up on this. I got it as a dark shade, that's all. It may be, you know, the way the sunlight hits that particular hill, or whatever. But, that's what it looks like.

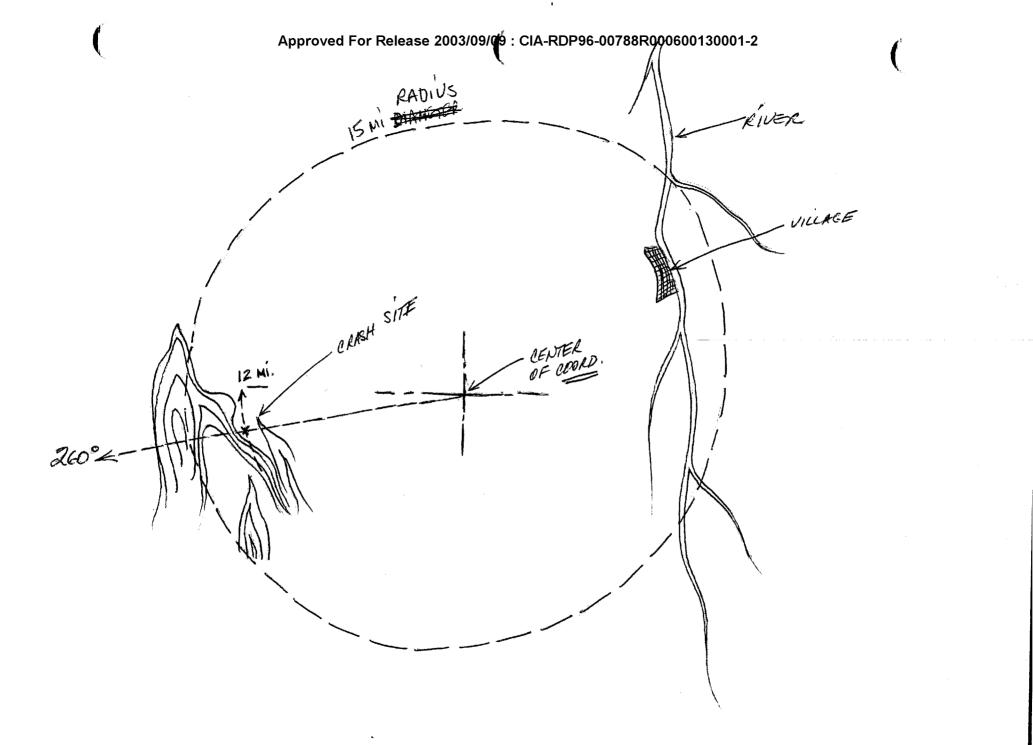
And, then on page 3 is, I tried to do a representation of what a direct overhead infrared shot of the impact area would look like, and I get the impression that this is what it looks like. You know. I was trying to think what would it look like if I saw it in infrared, and that's what I got. So, maybe that'll help.

*#*14:

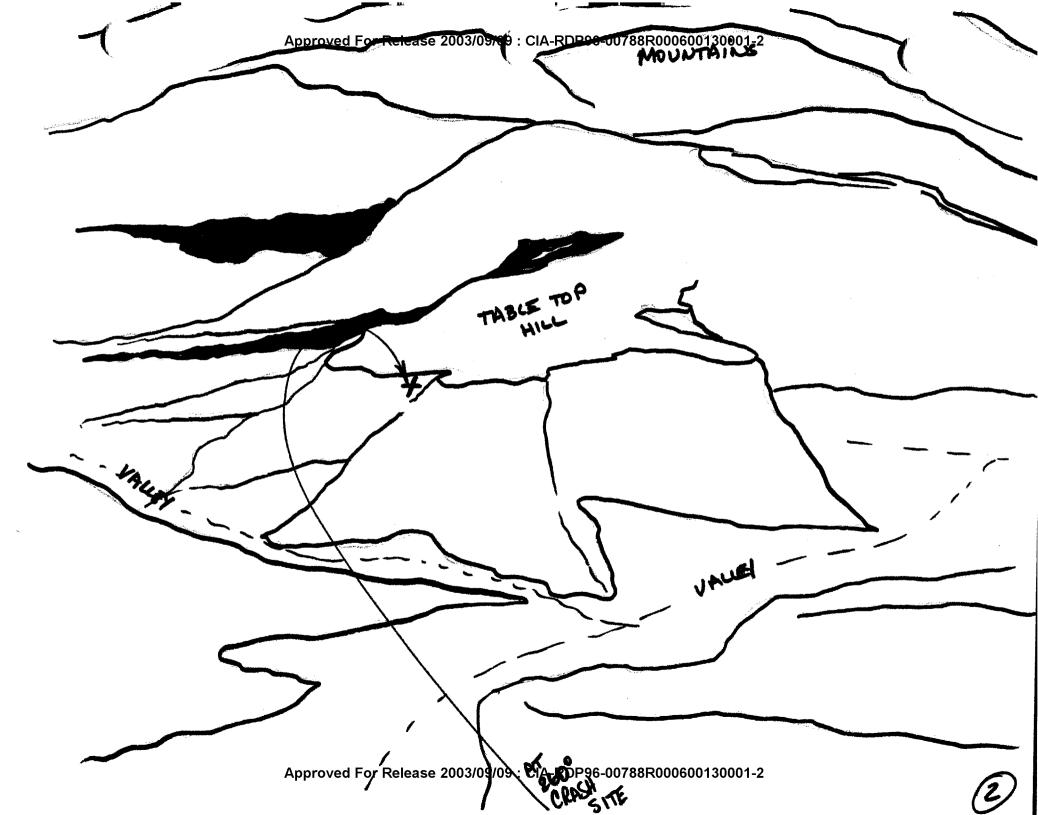
Okay. Very good. That's it. End of session.

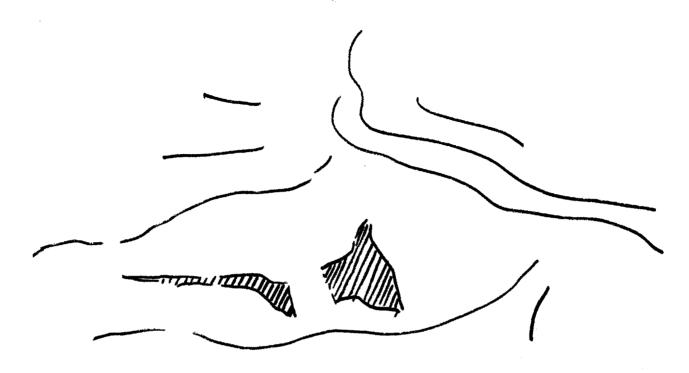
Approved For Release	20	£(• ••0788R000600130001-2
----------------------	----	----	--	--	----------------------------

Approved For Release 2003/09/09 : CIA-RDP96-00788R000600130001-2 ٤ 2 TAB 1









SHADED AREA INFRA-RED DIRECTLY OVERHEAD.

Approved For Release 2003/09/09 : CIA-RDP96-00788R000600130001-2

3)

£



1

TARGET CUING INFORMATION

REMOTE VIEWING (RV) SESSION DCC-07

1. (S/NOFORN) The remote viewer was asked to locate U.S. Army helicopter 711, whose last known position was at geographic coordinate 04[°] 28' south/79[°] 15' west, southwest of a village known as Yangana.

2. (S/NOFORN) The viewer was asked to search within a 15 mile radius of the coordinate given and locate the helicopter.

NOT RELEASABLE TO FOREIGN NATIONALS ORCON

