INSCOM GRILL FLAME **PROGRAM** 

SESSION REPORT

CLASSIFIED BY: MSG,DAMI-ISH DATED: 051630ZJUL&\* REVIEW ON: Jun 2002

NOT RELEASABLE TO FOREIGN NATIONALS

CRILL, FLAME

This document is made available through the declassification efforts and research of John Greenewald, Jr., creator of:

# The Black Vault



The Black Vault is the largest online Freedom of Information Act (FOIA) document clearinghouse in the world. The research efforts here are responsible for the declassification of hundreds of thousands of pages released by the U.S. Government & Military.

**Discover the Truth at: http://www.theblackvault.com** 

#### SUMMARY ANALYSIS

### REMOTE VIEWING SESSION #924

- 1. (S/NOFORN) This report provides documentation of a remote viewing session conducted for training purposes only.
- 2. (S/NOFORN) The protocol used for this session is detailed in the document GRILL FLAME Protocol, AMSAA Applied Remote Viewing  $\beta$ rotocol (S), undated.
- 3. (S/NOFORN) Post session analysis on target viewing indicates the viewer had some correlation. The viewer's attitude was positive.
- 4. (S/NOFORN) Following is a transcript of the viewer's impressions during the remote viewing session. At TAB A are drawings and narrative made by the viewer. At TAB B is target cuing information. Also included is available target data.

NOT RELEASABLE TO FOREIGN NATIONALS

## Approved For Release 2003/09/09 CARD 15 00788R001400630001-8

### TRANSCRIPT

### REMOTE VIEWING SESSION #924

#66 <b>:</b>	This will be a remote viewing session for 1000 hours 14 June 1982. Relax now, relax and focus your attention in the present time for today's target. Focus on
	29 degrees 20 minutes 28 seconds North 99 degrees 17 minutes 15 seconds West
	This is your target for today Relax, relax. Perceive.
	29 degrees 20 minutes 28 seconds North 99 degrees 17 minutes 15 seconds West
	Perceive and report.
#63 <b>:</b>	HeightM, pointed, white cap.
#66 <b>:</b>	29 degrees 20 minutes 28 seconds North 99 degrees 17 minutes 15 seconds West
#63 <b>:</b>	Dark area, raised, flat and white area surrounding.
#66 <b>:</b>	29 degrees 20 minutes 28 seconds North 99 degrees 17 minutes 15 seconds West
	PAUSE
#63 <b>:</b>	Flat area with high mountains around it. •
#66 <b>:</b>	29 degrees 20 minutes 28 seconds North 99 degrees 17 minutes 15 seconds West
	Focus specifically on the target, the exact target and describe.
£!	PAUSE
#66 <b>:</b>	29 degrees 20 minutes 28 seconds North 99 degrees 17 minutes 15 seconds West
#63:	Man made structure.
#66 <b>:</b>	29 degrees 20 minutes 28 seconds North 99 degrees 17 minutes 15 seconds West
#63 <b>:</b>	Buildings sectional, made of many small buildings, light shade, dark areas, roof light, redish hue.

# 

#66 <b>:</b>	Present, right now, activity.
	PAUSE
#66 <b>:</b>	29 degrees 20 minutes 28 seconds North 99 degrees 17 minutes 15 seconds West
#63 <b>:</b>	Newer furniture, almost like residential furniture.
#66 <b>:</b>	29 degrees 20 minutes 28 seconds North 99 degrees 17 minutes 15 seconds West
	Move outside and describe.
#63 <b>:</b>	Narrow streets, congested feeling, buildings.
#66 <b>:</b>	Describe man made structures.
#63 <b>:</b>	Older, like stucco construction on side of hills.
#66 <b>:</b>	Focus on,
	29 degrees 20 minutes 28 seconds North 99 degreea 17 minutes 15 seconds West
	Centering yourself over the target,, look down and describe,
	29 degrees 20 minutes 28 seconds North 99 degrees 17 minutes 15 seconds West
#63 <b>:</b>	Tall, narrow, cylindrical or square. ?
#66 <b>:</b>	Move down this and describe.
#63 <b>:</b>	See through left side, three supports, some trees on the other side, either glass or open girth construction.
#66 <b>:</b>	And at the bottom of this?
#63 <b>:</b>	I'm inside the building again.
#66 <b>:</b>	Upon the roof of the building, describe. Look out from the roof and describe.
#63 <b>:</b>	Mountains surrounding.
#66 <b>:</b>	From the roof, look down over the side of the edge and describe it/.
#63 <b>:</b>	Other buildings.

2

# Approved For Release 2003/09/05 FR-Ph-95-00788R001400630001-8

#66 <b>:</b>	And right next to this building, look down and describe, right next to this building.
#63 <b>:</b>	The other buildings are very thick, suggest cluttered.
#66 <b>:</b>	Describe this seeing of other building.
#63 <b>:</b>	Building is constructed in small sections, disjointed sections all attached to one another. Little peaked roofs.
#66 <b>:</b>	And what is it that attaches them?
#63 <b>:</b>	They're all one piece, like house with turrets and things attached.
<b>#</b> 66 <b>:</b>	Touch the building and describe.
#63 <b>:</b>	Rough, felt like stucco, concrete.
#66 <b>:</b>	Now move inside the smaller buildings around and describe the inside.
#63 <b>:</b>	Dark floor, like linoleum tiles, looks like household
#66 <b>:</b>	All right. Focus now back on the tall man made thing, the tall round or square. Describe it to me.
#63 <b>:</b>	Graceful supports, with horizontal cross members
	PAUSE
#63 <b>:</b>	Something funny about the top, kind of ornatepeople can climb up this, but not all the way to the top.
#66 <b>:</b>	Is it an old or a new feeling? .
#63 <b>:</b>	Old feeling.
#66 <b>:</b>	Move back through time to the newness and describe this as it's different now that it's new.
#63 <b>:</b>	Very few buildings around it, more flat area open, great pillar, white, redish white, vertical lines on the side predominate
#66 <b>:</b>	Now in its newness, describe the function of this place.
#63 <b>:</b>	It's got a purpose, not just monument or something. Although I see ornate patterns, feels official, church steeple or something.
#66 <b>:</b>	Follow the tall shape down to the bottom and look around the bottom area and describe what goes on there. Feel it, sense it, touch it, describe.

## SEGRET

### Approved For Release 2003/09/09 C R PS6-00788R001400630001-8

#63: Tall, sturdy construction, dark and light areas, flat area in front, like courtyard, paved courtyard, steps leading up courtyard, feels like Germany or something.

#66: What is this sensation that makes you say Germany?

#63: Old feeling, new, electricity or modern conveniences, all that's new.

#66: Allright.

#63: It's built for lots of people. Have a feeling like organized like a church or something. And the structure is sturdy.

#66: All right.

#63: Built to last a long time.

#66: Outside of this sturdy structure that's built to last for a long time, outside, in the open area, there's something out there that's important. Look in the open area and describe.

#63: Then or now?

#66: Then, when this was new.

#63: There's something there, like a fountain. It raises up from the courtyard area. It's in the middle, you can walk all around it..

#66: Okay. Focusing then on,

29 degrees 20 minutes 28 seconds North 99 degrees 17 minutes 15 seconds West

I have no further questions. Focus your attention now back to the present time. And now back from space to the sound of my voice in the room. In present time here with me in the room, take a few deep breaths, move your arms, move your legs and prepare to draw the perceptions that you've had.

4

**TAB** 

#### DRAWING NARRATIVE

#### REMOTE VIEWING SESSION #924

#63: This is a narration of the drawings. Drawing on page #1 is a building like the buildings surounding the target. I tried to depict the fact that's there's sectional houses and these are row houses too, built on one another, with turrets and one juts out a little bit and one juts backs and one got a little pointy roof, very complicated, I can't draw it.. Remiscent of something like Germany or Switzerland or something like that. It was a small community.

#66: That kind of styling?

#63: Right., very bunched up, narrow roads, that sort of thing.

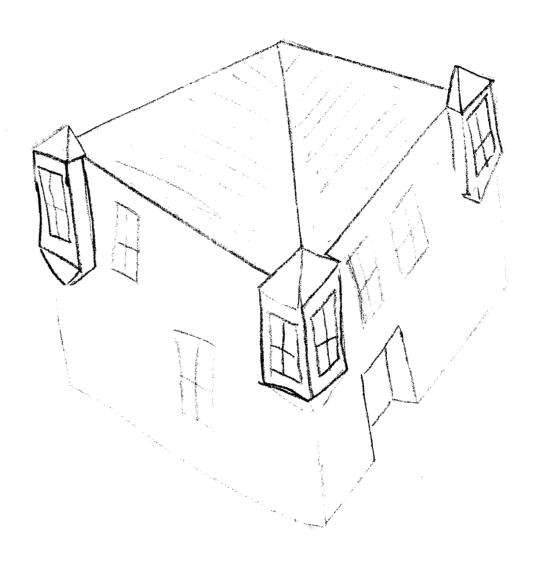
#66: Okay.

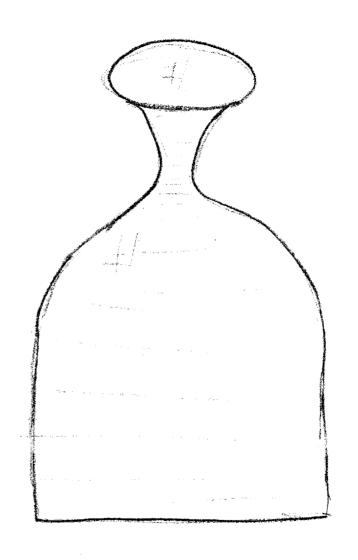
**#63:** Drawing #2 is something that has to do with the target, that I feel is on top of the target. Not a very good drawing, I don't know what it was, but that's about the way I recall it. And then drawing #3 is the target. It's not to say that's what the target looked like. The target was tall. a purpose, people could walk up part of the way, but not all the way to the top. There was something on the top. The target was tall, either square as I've depicted it here, or circular, cylindrical, I guess is the better term, with something heavy at the bottom, like a building at the bottom or something like that, for the lack of a better drawing abilities or better actual description of it. Drawing #3 is the best I can do on that. Drawing #4 is a general idea of what the area looks like. The "X" indicates the target, the squiggly lines around it indicate the buildings. I had a residential feeling about them. And the sharp jutting angles indicate the many steep mountains surrounding it. The mountains were dark and I believe they were white on top. And that's that.

#66: Okay. How do you feel about the imagery you had today?

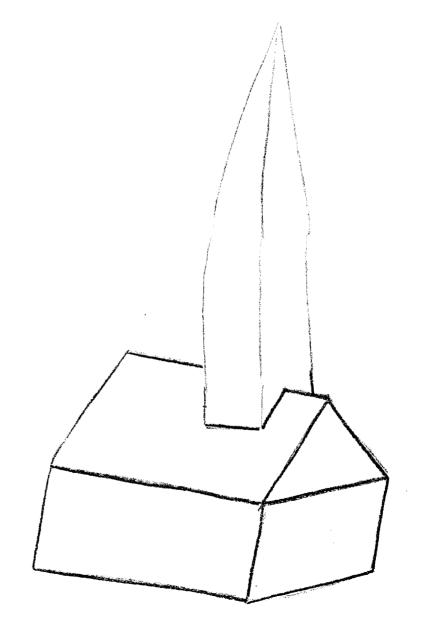
#63: It wasn't really clear. The mountains I felt strong about, you know that was trying to move from broad inward. I felt very strongly about the mountains, about them being very dark and rocky. And I feel pretty strong about a small community of some kind or something in that mountain. And I feel strong, there's something strange about the target, that is has a function that is hard to describe. And it is tall and thin, as far as being a church or looking anything like my drawing, I really don't know. And that's it.

#66: Okay. Fine.





TOP OF TGI



TGT

Approved For Release 2003/09/09: CIA-RDP96-00788R001400630001-8



**TAB** 

26° 20' 30" NORTH OS6° 20' 00" EAST

TARGET A9

29° 20' 28" NORTH 099° 17' 15" WEST

