
Approved For Release 2000/08/07 - CIA-RDP96-00788R000400230002-2

INSCOM GRILL FLAME PROGRAM

SESSION REPORT



This document is made available through the declassification efforts and research of John Greenewald, Jr., creator of:



The Black Vault is the largest online Freedom of Information Act (FOIA) document clearinghouse in the world. The research efforts here are responsible for the declassification of hundreds of thousands of pages released by the U.S. Government & Military.

Discover the Truth at: http://www.theblackvault.com

Approved For Release 2000/09/07. 2010-00788R000400230002-2

SUMMARY ANALYSIS

REMOTE VIEWING (RV) SESSION CD-78

1. (S/NOFORN) This report documents a remote viewing session conducted in compliance with a request for information on a target if interest to USI. The purpose of this session was to describe a target designated by UTM coordinates and determine of activity at the target was military related.

2. (S/NOFORN) The protocol used for this session is detailed in the document, Grill Flame Protocol, AMSAA Applied Remote Viewing Protocol (S), undated.

3. (S/NOFORN) At TAB A is a summary of the data presented by the remote viewer during the session. A complete transcript of the session is available upon request. At TAB B are drawings made by the remote viewer reference his impressions of the target site. At TAB C is target cuing information provided the remote viewer.

4. (S/NOFORN) The summary at TAB A represents the salient points provided by the remote viewer and as such has not been subjected to any intermediate analysis, evaluation or collation. Interpretation and use of the information provided is the responsibility of the requestor.

Approved For Release 2000/08/07- CIA-RDP96-00788R000400230002-2

- ORCON

NOT RELEASABLE TO FOREIGN NATIONALS



Approved For Release 2000/08/07 : C/A-RDP96-00788R000400230002-2

IAFM-OPS-HU-SA

SG1B

7 July 1980

SUBJECT: Summary of Unconfirmed Source Information Pertaining to the Area Surrounding UTM Coordinates (S/NOFORN) (CD-78)

1. (S/NOFORN) The following information was provided by the source on 3 July 1980 at 1030 hours. The information was described as pertaining to UTM coordinates SG1B

a. (S/NOFORN) The source described a large radar type tower as being at the above coordinates. He thought that it was approximately 60 feet high and contained at least two whip antennae on the top, and two smaller ones on each side near the bottoms of the disk. He thought there might be two other small disks near the top as indicated by the circles containing an "X" in drawing #2. He also described the antenna shown to the left of the tower in the drawing as being attached to the tower. He thought that the tower was operated by a military unit of 10 or 12 personnel for the purpose of monitoring shipping lanes or routes. He thought it was like a radio relay station he had seen in Holland. He thought that there was a black top road between the tower and the beach, beyond which was the shipping lanes. The source described the area as a warm sunny climate, and that much of the foliage was of a thick broad leaf variety.

b. (S/NOFORN) The source thought that the tower was used to monitor, direct or advise large cargo ships, freighters. He briefly mentioned a hidden or canvas covered cargo on a black Soviet ship. He seemed concerned that the cargo was covered when its presence on the ship was "not that big a deal, its available for public viewing." The source thought he had seen Slavik writing on the bow of the black ship. He thought the cargo was of a military nature, iit's primarily bulk cargo arms ammunition, blankets, etc., just logistical stuff and also some helicopters.

c. (S/NOFORN) The source seemed at ease and confident during the interview.


2. (S/NOFORN) This data should be evaluated as soon as possible and comments provided to this office not later than **2**5 July 1980. The comments will be used to evaluate the accuracy and intelligence value of the data provided by the source.

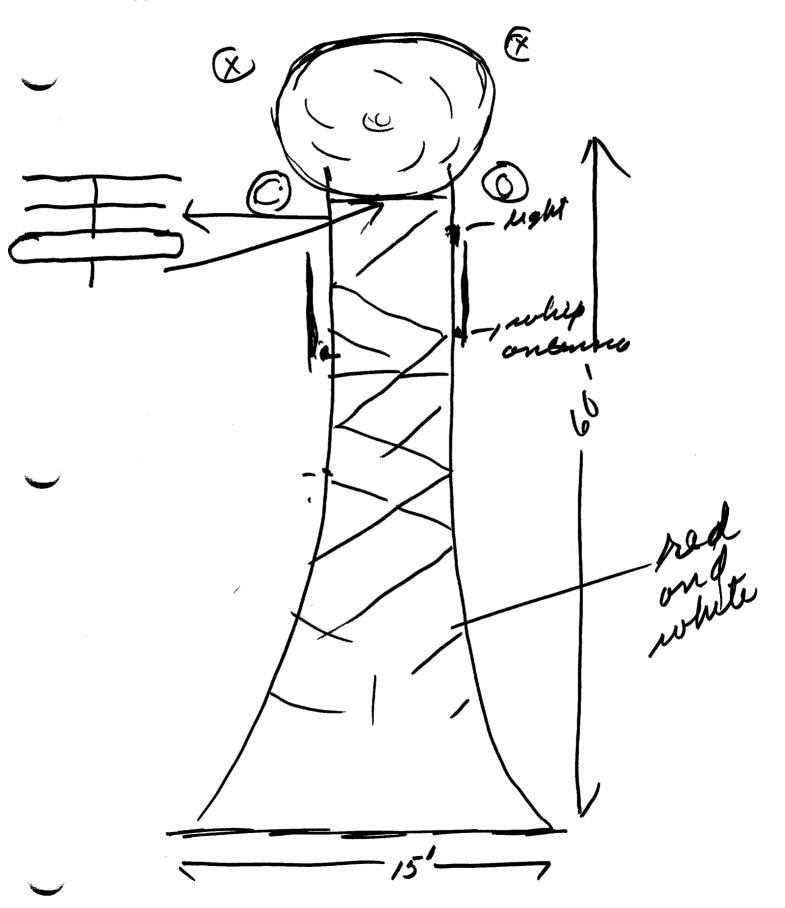
3 Incl Drawings

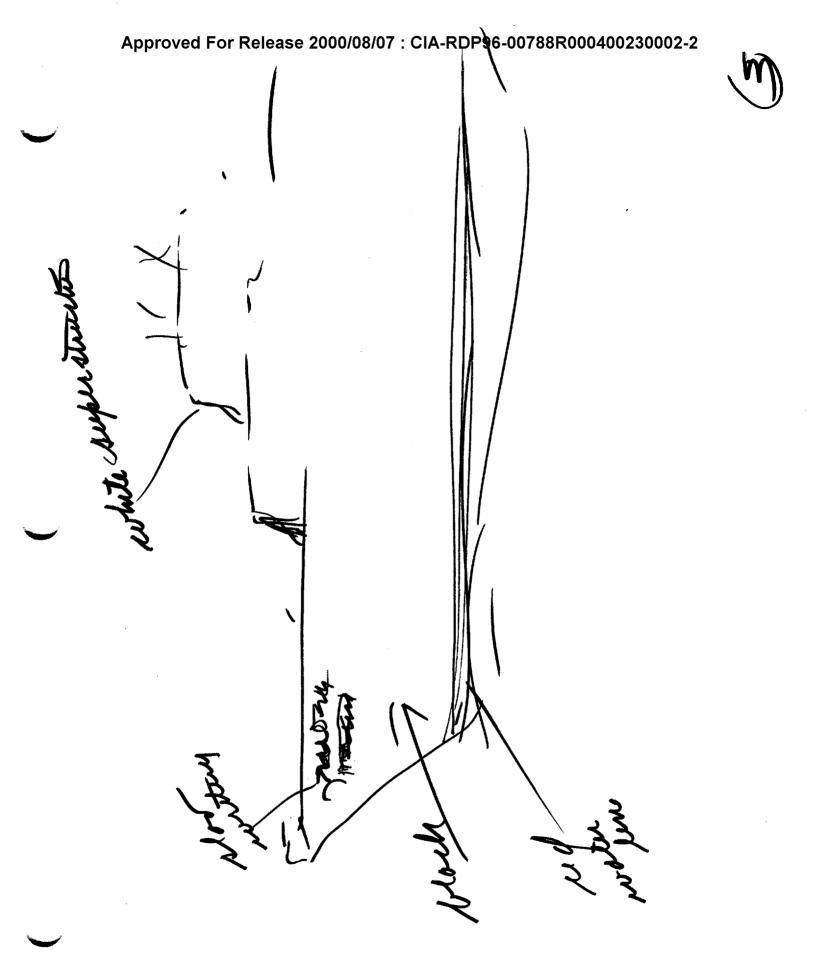
Approved For Release 2000/08/1 . CI- RELEASABLE TO FOREIGN NATIONALS

Approved For Release 2000/08/07 : CIA-RDP96-00788R000400230002-2

TAB







Approved For Release 2000/08/07 : CIA-RDP96-00788R000400230002-2

TAB

Approved For Release 2000/08/07 | CIA-RDP96-00788R000400230002-2

TARGET CUING INFORMATION

Remote Viewing (RV) Session CD-78

1. (S/NOFORN) Prior to the session the remote viewer was provided no information at all concerning the target. He was given several encouragements and told that information he provided would be helpful to USI.

2. (S/NOFORN) At State B beginning of the session the viewer was provided the UTM coordinates: During the session the viewer was asked to describe the target and report activity at the target.

NOT RELEASABLE TO FOREIGN NATIONALS