A DECEMBER OF THE OWNER OWNER OWNER OWNER OWNER OWNER

COORDINATE REMOTE VIEWING TRAINING (CRVT)

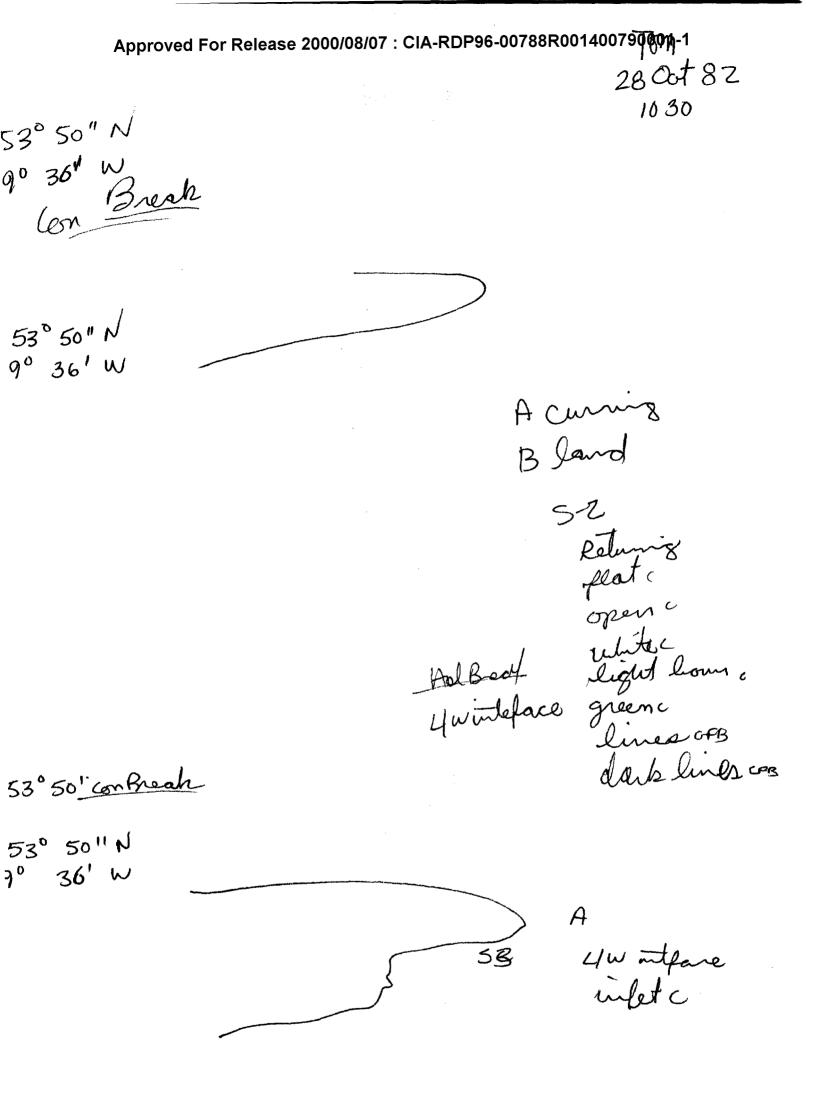
CRVT Report:952
•
·
DATE/TIME CONDUCTED: 281030 Oct82
SOURCE #: 63
·
FILE #: 14
CITE: Inclored Middle Island) Inclored
SITE:Ineshmaan – Middle Island) Ireland
EVALUATION: Valid S1's and S2's
Decoding problem on S3's

This document is made available through the declassification efforts and research of John Greenewald, Jr., creator of:



The Black Vault is the largest online Freedom of Information Act (FOIA) document clearinghouse in the world. The research efforts here are responsible for the declassification of hundreds of thousands of pages released by the U.S. Government & Military.

Discover the Truth at: http://www.theblackvault.com



į.

flat Warm CFB Salt smells

Hol Bech Island feeling c A Brech

Mice place

white

deep green felage tall center CB

Adbreak Cove à vouse c

53° 50"N 9° 36' W

Alon-Beak

53° 50" N 9° 36' W

A pold Bland

A flatt B Water

5-2

green ulterline

Daan suround

Aol Brech White reef cros

gree Island c Raised light Browne Beck

Ad Beck white Afrom

53° 50" N 9° 36 W

5-2 many light colored Steel nay

53°50"N 9° 36' W

Bunk

5-2 many Clustered squareargle lines contrasting colers puils/Red cos

Hol Breck 5-2 long Expressivefeeling modern pretty flot roofs tertined walls

- 6-53° 50" N 9° 36' W


A Mandole B-huilds


inthe low long Conved cars Qustered c Aring 000 use voing or Unlite. Stuchoc curred edges e





CPYRGHT





Irish mainland, 30 miles away, is the good *H* ship *Naomh Eanna* (pronounced NAVE ANEub). There's a touch of South Seas excitement about steamer days. The dock at Galway we seethes with action as cargo and mail are loaded and passengers arrive. Capt. Leo Tynan runs a tight little ship, but there's a pleasant sizzle of informality that a big British transatlantic line wouldn't go for at all, at all.

"Well, now, is that everyone?" shouts a navy-jerseyed sailor to the man handling the lines on the quay below. Apparently it is, for down rolls the gangway, throb go the engines, and off sails the *Naomh Eanna*, her whistle blasting across Galway Bay.\*

Only the harbor of Kilronan on Inishmore can accommodate a ship the size of the *Naomh* \*See "The Friendly Irish," by John Scofield, NATIONAL GEOGRAPHIC, September 1969. *Eanna*. There is no way to land at Inisheer or Inishmaan except with a smaller boat or a curragh. Curraghs, made from wood covered with tarred canvas, have been in use for as long as men can remember.

HE STEAMER'S WHISTLE sounds; we are nearing Inisheer. I decide to go up on the bridge and meet the skipper.

Captain Tynan is so handsome that he reminds me of a movie star dressed up for the role of captain. He has blue eyes and longish gray hair with sideburns. He wears a yellow slicker over his gold-braided uniform.

A Galway man, Leo Tynan has been master of the *Naomh Eanna* for three years and, before that, her first mate for ten. Despite this solid experience, I still can't help thinking of him as an actor and the bridge a film set.

## CPYRGHT

~ . .