Approved I	<sup>-</sup> or Release 2000/08/08 : CIA-RDP96-00788R001400980001-0
	COORDINATE REMOTE VIEWING TRAINING (CRVT)
CRVT Report:	975
DATE/TIME CON	DUCTED: 081130 Dec 82
SOURCE #:	63
FILE #:	14
SITE:	Fort Prince of Wales, Churchill Manitoba, Canada
EVALUATION:	Good S1 and S2 Perhaps coordinates are off No manmade detection

•

a set of the first terms of other tax attents to be a

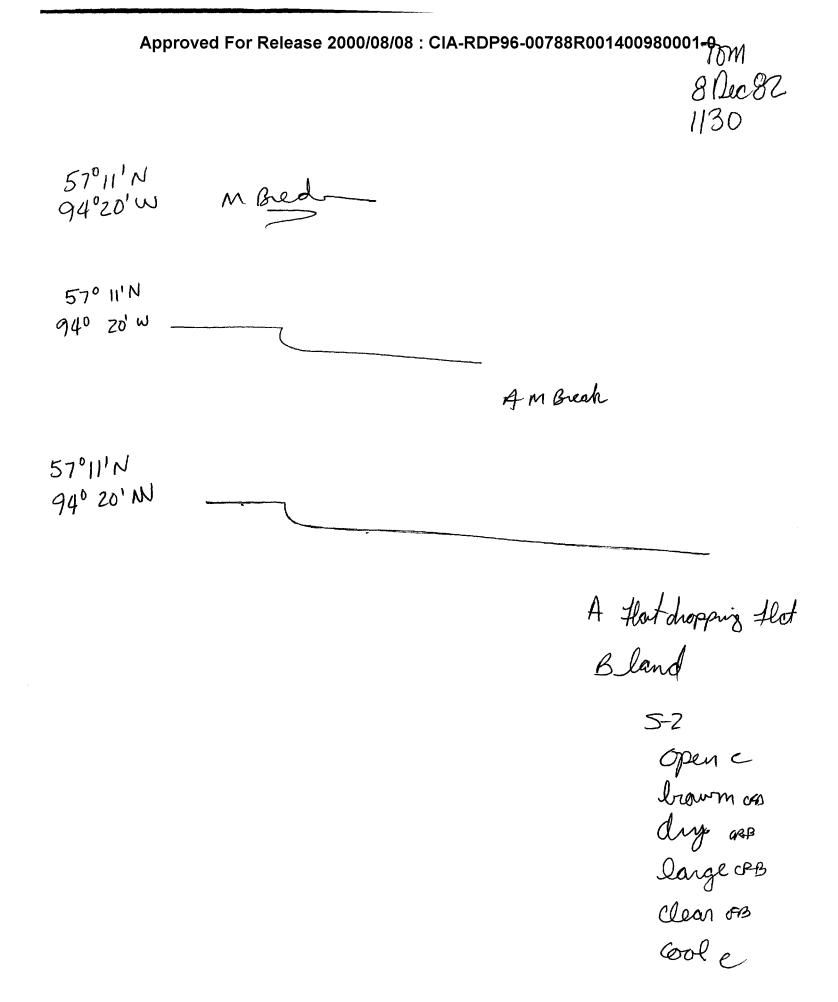
ţ

This document is made available through the declassification efforts and research of John Greenewald, Jr., creator of:



The Black Vault is the largest online Freedom of Information Act (FOIA) document clearinghouse in the world. The research efforts here are responsible for the declassification of hundreds of thousands of pages released by the U.S. Government & Military.

Discover the Truth at: http://www.theblackvault.com



## Approved For Release 2000/08/08 : CIA-RDP96-00788R001400980001-0

57°11'N 940 20'W M Break 57º11'N 94° 20' W A flat Bland 5-2 Opene small meg PC rochs Pc dry plant melles gray R Sandy pe messig æs Lærge similar area white c cold c Wind Deloun c Deep like sky CFB 57011AN 94° 20'W

a-rolling smooth B----

- ج-Approved For Release 2000/08/08 : CIA-RDP96-00788R001400980001-0

5I

57° 11' N 94° 20' W

5

 $\geq$ 

Vasthat Snow tundra area

A M Break

Approved For Release 2000/08/08 : CIA-RDP96-00788R001400980001-0

## Approved For Release 2000/08/08 : CIA-RDP96-00788R001400980001-0

57° 11' N 94º 20'N


A flot Bland


S-Z Water c

Voet Flat cold snowy tundra u/ water white cold wind blown area. End

Sur

Approved For Release 2000/08/08 : CIA-RDP96-00788R001400980001-0





Outpost of empire, Fort Prince of Wales took the Hudcon's Bay Company forty years to finish; in 1782 it surrandered to the French without a shot being fired. Beyond the Churchill River sprawls the town of Churchill, founded on fur. Wheat is today its chief export. Freezhters load grain, rduring three ice-free months beginning in late July.

CPYRGHT