## Approved For Release 2000/08/08 : CIA-RDP96-00788R001401060001-0

COORDINATE REMOTE VIEWING TRAINING (CRVT)

| CRVT Report:     | 983   |
|------------------|---|
| DATE/TIME CONDUC | CTED: 101115Jan83                                   |
| SOURCE #:        | 63  |
| FILE #:          | 14  |
| SITE: Tumbli     | ng Glacier, Mount Robson, British Columbia, Canada  |
| EVALUATION:      | Sl and S2 signals - minor<br>Difficulty in decoding |

6m Buch

smooth Hels and sand

This document is made available through the declassification efforts and research of John Greenewald, Jr., creator of:

## The Black Vault



The Black Vault is the largest online Freedom of Information Act (FOIA) document clearinghouse in the world. The research efforts here are responsible for the declassification of hundreds of thousands of pages released by the U.S. Government & Military.

**Discover the Truth at: http://www.theblackvault.com** 

## Approved For Release 2000/08/08 : CIA-RDP96-00788R001401060001-0


53°6' N 11908'W A flat 13 land A Rising B meters Surrounding 53° 6' N 119° 8' N

> Asmooth BUI winterface

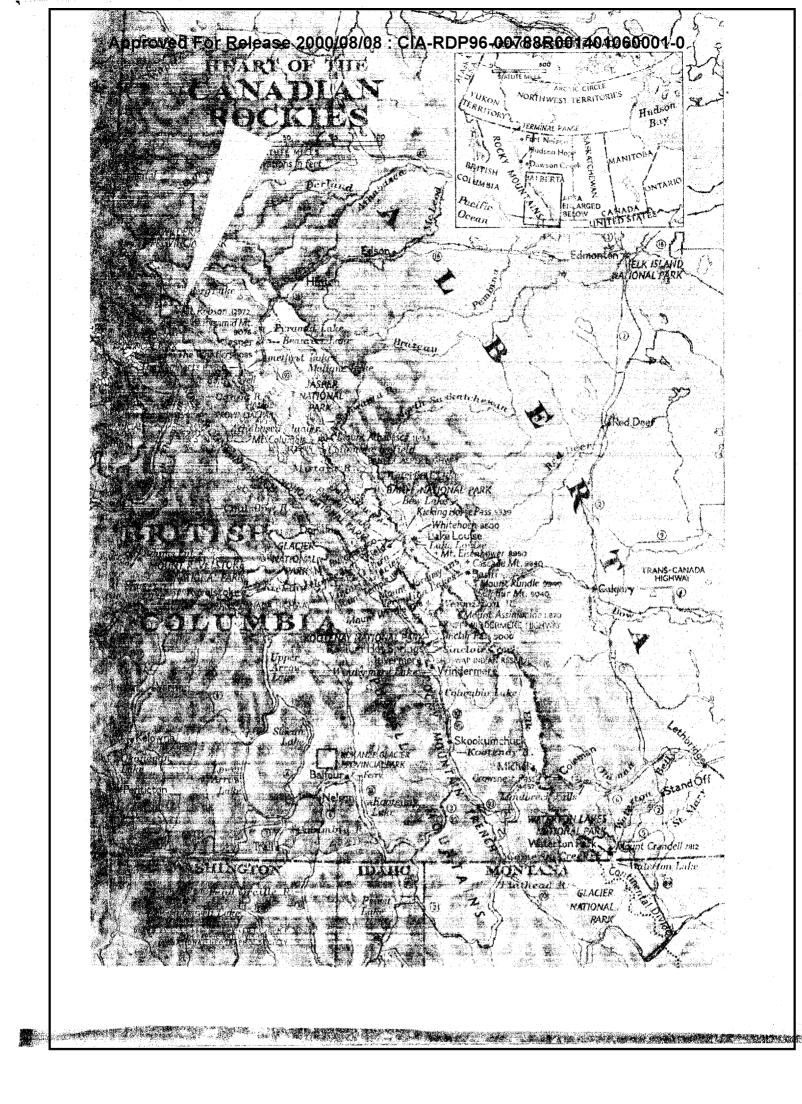
S-Z læke lænd nough e dærk c nough regæs cers mall cluster of manmade

Sum


Lake surounded by flat land surround by souths sough. Manmade there. End. white, bown, green



**CPYRGHT** 



**CPYRGHT** 



**CPYRGHT**