### Approved For Release 2000/08/08 : CIA-RDP96-00789R000200220001/-

SECRET/NOFORN - SKEET CHANNELS ONLY

#### PROJECT SUN STREAK (U)

### WARNING NOTICE: INTELLIGENCE SOURCES AND METHODS INVOLVED

Session Procedures Report (S/NF/SK)

PROJECT NUMBER: 8718

SESSION NUMBER: 1

DATE OF SESSION: 2 NOV 87

TARGET COUNTRY: IRAN

REFERENCE:

MISSION STATUS:

TECHNIQUE UTILIZED: CRV

SOURCE IDENTIFIER:

25X1A

- 2. (S/NF/SK) Source Tasking: Only the encrypted coordinates (supplied) were provided the viewer at the outset of this session.
- 3. (S/NF/SK) Summary: The viewer's summary and sketches are attached.
- 4. (S/NF/SK) Comments: 003 acquired the target with uncanny speed and accuracy: first the percepts of a ship ("grey, projecting, metallic portions" are 003's unique percepts for a "ship") directly followed by those for a missile. [The monitor did not allow 003 to spend enough time to fully perceive a ship and missile so as to preclude the AOL drive of a Persian Gulf scenario]. Except for the wide area overhead sketches [sloppy, like 003's desk top], the monitor places a high confidence on the session data.

SG1J

CPT, USA

SECRET/NOFORN - SKEET CHANNELS ONLY

CLASSIFIED BY: DIA-DT DECLASSIFY OADR

Approved For Release 2000/08/08: CIA-RDP96-00789R000200220001-5

This document is made available through the declassification efforts and research of John Greenewald, Jr., creator of:

# The Black Vault



The Black Vault is the largest online Freedom of Information Act (FOIA) document clearinghouse in the world. The research efforts here are responsible for the declassification of hundreds of thousands of pages released by the U.S. Government & Military.

**Discover the Truth at: http://www.theblackvault.com** 

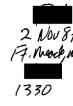
## Approved For Release 2000/08/08: CIA-RDP96-00789R000200220001-5

Summary.

Site involves a wide, barren, bleak area of land connected in some significant way with a large body of water. Structures are involved, as well as people. Of particular significance seems to be long, rounded, smooth, metallic objects that are light in color, moveable, and may taper at some point. gleam dully and rest horizontally at an angle when in normal configuration. One, but probably more of these objects (they seem to be utilized not individually but in multiples of two or perhaps three) seems presently to be enroute somewhere (impression of being sling-loaded under a multi-rotor helicopter) somewhat north and west of originating location, which is a complex or compound, fenced, of large, flat-topped, drably painted utilitarian structures also in a bleak environment but in a location with a larger concentration of structures and people, perhaps near a major north-south transportation artery. While hear, the objects were laying supported on a flat surface, like the trailer of a flat bed truck, covered by a flexible fabriclike covering suggestive of a tarp of some sort. They were transported from further away to be put into operation with many other similar objects already "deployed". The next destination of the objects being transported is similarly barren, but much more remote, slightly to the rear of a named range of low, eroded, dun-colored desert hills running north and south, with dark (umber) outcrops and striations, much nearer the large body of water, near a winding dirt road, and with a block-shaped, dense, solid concrete structure that is old and weathered (ADL of bunker on Bar-Lev line). Around this structure are dirty, dusty vehicles, trailers, and objects that suggest antennas and RATTrig type equipment. The objects of interest are not intended to be here, but displaced at some distance; nevertheless they have some sort of connection with this place. There is a total amount of possible distance along which these objects could be located, and they presently will be located approximately 2/3 of the way down the length of that possible distance. Objects will be located on reverse slope of hills because they would feel to "exposed" on the open side. There is a lot of wind, dust, and The large body of water seems to be a few miles to sand here. the west. Person/people perceived at beginning of sessio were associated with a large, grey, metallic structure with projections, overhangs, and passageways.

VIEWEROO3

## Approved For Release 2000/08/08 : CIA-RDP96-00789R000200220001-5



496501 336 480

A. was

and

and

A. was

and

South

B. Stupes

H-acres

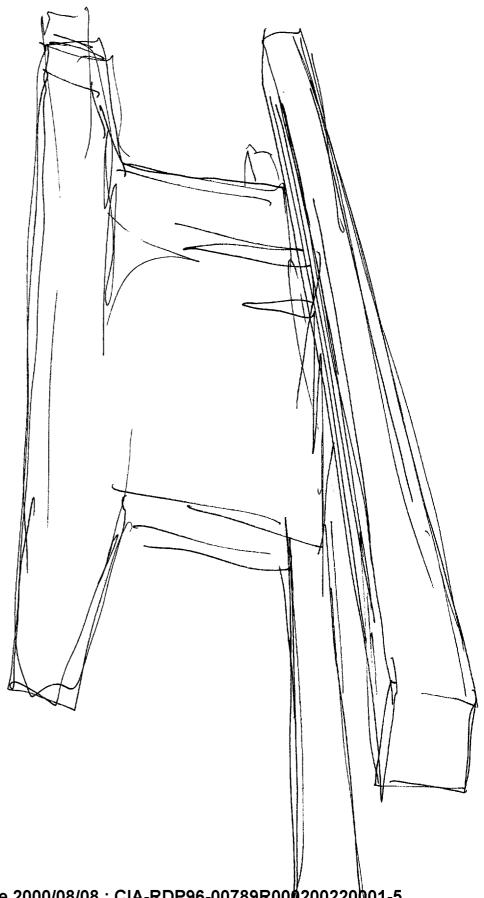
how

B. wats

ww Shorp Hyanin fatt 5:00


Approved For Release 2000/08/08 4 CVA-RDP96-00789R000200220001-5 M. BE

(m) Gald Approved For Release 2000/08/08 : CIA-RDR96-00789R000200220001-5 apprenties



Approved For Release 2000/08/08 : CIA-RDP96-00789R00 200220 01-5





Approved For Release 2000/08/08: GIA-RDP96-00789R000200220001-5 warn 1 horde Comply angled was being petalli portons

Approved For Release 2000/08/08 : CIA-RDP96-00789R000200220001-5

Approved For Release 2000/08/08 : ¢IA-RDP96-00789R00020022001-5 block taperel hand Smooth hestivation (C) nen Ste dit vard wirding among four vormdert hills in Davien beal fevrain

Approved For Release 2000/08/08: CIA-RDP96-00789R000200220001-5

Approved For Release 2000/08/08 : CIA-RDP96-00789R000200220001-5 ber shi well ne ( whate Sandy Sandy Escarped Shyllon 54/2 behal land downtime. In front too exposed 47 8k feeler 1

excitament contra patria



52

Clisar

Sliz-bodd under o Chimou b

Site near souther (west) emps were for people. Various bolds

of dirty equipment. Titis pailor generally RATT Right Mit.

"like" and Muss.

dusty windy

Structure

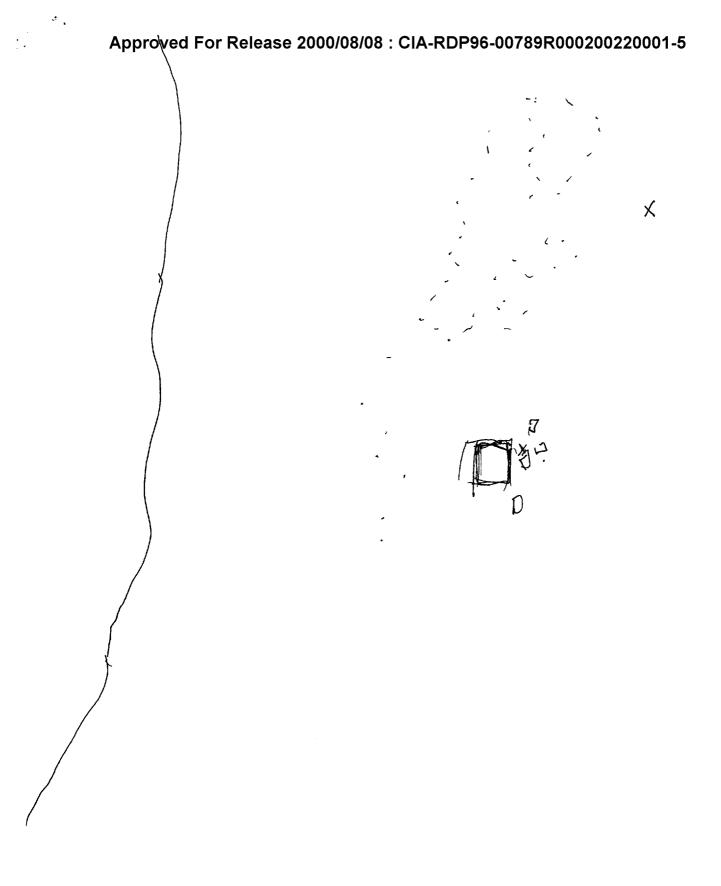
old Plattop

black

5t/2 taked terrain "like" a named vanzy of lower hills.
Old, evodul vounded even when; dk to one outcops
test rations. esoluted, winds; protection.

There is a start amount of goss; the distance, & site is Approved For Release 2000/08/08/CHA-RDP96-00789R0902002280046 listana.

84



MS

sometres

Serveral large floot

farred

5 e'z interin location; Admin complex "depot" Keserne; lan-Colored, wery drab. Controlized. Botoff Con les urmed to any number of places on another trollier it asiled. Are is 51.11 they to block. but more built-up/inhabited. Not man water

> ALL USA inition

transfort avens N/S the virinity Cavair en hed av

deserty

FT

I AL PL

1408

in time(c) precions (c)

Se'z laging on something cendo corolog "like" tarp.

Als floot-bed trude. Sence it had been brought in from farmer during to be just into operation to sure many already in operation. work in pairs or turns. - don't just have men