Approved For Release 2000/08/08 : CIA-RDP96-00789R000600980001,8

## SECRET/NOFORN

- JEb 89

## PROJECT SUN STREAK

## WARNING NOTICE: INTELLIGENCE SOURCES AND METHODS INVOLVED

PROJECT NUMBER:	8904	SESSION NUMBER:	01
DATE OF SESSION:	02 FEB 89	DATE OF REPORT:	02 FEB 89
START:	0926	END:	0950
METHODOLOGY:	CRV	VIEWER ID:	095

\*\*\*\*

1. (S/NF/SK) MISSION: To access and describe a target structure shown in overhead photo imagery.

2. (S/NF/SK) VIEWER TASKING: "Access and describe the target site at encrypted coordinates: 428013/839461."

3. (S/NF/SK) COMMENTS:

. ×\*

a. Inclemencies: Chronic cough.

b. 095 developed site contact very quickly, and was immediately affected by the quality of air at the site. The air quality drove the strong AI of further lung irritation, and 095's coughing became almost uncontrollable. Several breaks were taken, but each return to the site caused further coughing. As a result, only the first EEI was fully addressed. 095 asked to continue tomorrow inside the structure, in hopes of letting the AI subside.

c. Summary of Information enclosed.

4. EVALUATION:

3 encl: Viewer's summary Session transcript Tasking sheet

HANDLE VIA SKEET CHANNELS ONLY

CLASSIFIED BY: DIA (DT) DECLASSIFY: OADR

**CEODET**/NOFORN

This document is made available through the declassification efforts and research of John Greenewald, Jr., creator of:



The Black Vault is the largest online Freedom of Information Act (FOIA) document clearinghouse in the world. The research efforts here are responsible for the declassification of hundreds of thousands of pages released by the U.S. Government & Military.

Discover the Truth at: http://www.theblackvault.com

Session Summary Viewer 095 2 Feb 1989 0926-0950 CRV

*i*,

11

Site is a long, high structure with a flat roof. It has at least five stories. Between each story outside is a thin ledge. The building is light in color. It is in a city which is gray, dingy and cold (AOL: USSR, East Germany). Inside the structure has many hallways. A wide main hallway cuts across the center of the building width-wise. Several narrow hallways run lengthwise. There is also a feeling of rooms within rooms or hallways which don't lead out to the main hallway. One area inside is carpeted and has wood trim. AOL/Signals of government, legal and security guards.

095 Ff Mud ( 281689 0926 Monitor 18

PI- caugh AV- office building

Miss66

428013 839461

428013 83944L

A. vertind of anger across frond man B. Structure

missble

428013 83944

428013 839461

A. verfielup mar B. person .

428013 83944

.

•

5-2 Flock. Grinde. Yellow

A. until of angle raiss MM B. Arich 14

AISK. an is had to hate Shale/Behrust.

Z

A.

428013 83944h

• `

42 8013 8394.61

5-2 White yellow. bough bumpy levels - 54 long. high.

canf. bh mm als. fliridy

A. vertical in any 4 ang mm B. structure

Aventin.

AIBLE air afsite is aggrowting wy couge.

428013 839441 J

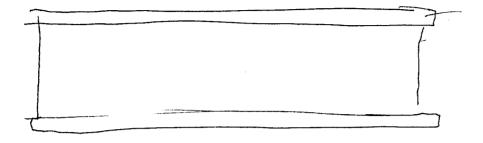
• • •

A. vertical of any leavers ma Batriching

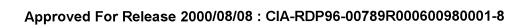
4.

5-Z black not ridged- 54 log rechnigten

· · ·



AULBE ENopean Sotyq





Approved For Release 2000/08/08 : CIA-RDP96-00789R000600980001-8

7

5-2 O ALEIT I AUL AULAULS yellow wyh Sin words Sing Gray City verwest big long vide high futtop. Aeusle S.vit ANKL [inside] Aor 1 Conthose isons grad fr.n compiled

Approved For Release 2000/08/08 : CIA-RDP96-00789R000600980001-8

Approved For Release 2000/08/08 : CIA-RDP96-00789R000600980001-8

ナ

[inside]

A1 E1

5-2 D


'arte

NORD holloups

AUASK KyB. LQ.

AU

54/2 Incyc of one wide central hallway cutting across width of building with nemow dulkways waning lengthwise. Also feeling rosms with romans. or hallways which don't lead out



0950.

Approved For Release 2000/08/08 : CIA-RDP96-00789R000600980001-8

## -BEORET/NOFORN

WORKING PAPER

2 FEB 89

- TASKER
- 1. Encrypted Coordinates: 428013/839461.
- 2. Tasking: Access and describe the target site at the above coordinates.
- 3. Required EEI:
  - a. Describe the target structure at the site providing sketches of all physical perceptions.
  - b. Describe the contents of the target structure.
  - c. Describe the key purpose.
  - d. Describe any key activities supporting this purpose.
  - e. Describe the key event associated with the target (i.e. the key event of particular interest to the tasker). Remain open to the possibilities of this key event being in past, present, or future time, and also to the possibility that the event did not/is not/will not occur.
  - f. Through your own search technique, provide a set of map coordinates for the target site. Also note method used, and any perceptions gained.

- NOFORN