Approved For Release 2000/08/08 : CIA-RDP96-00789R000900570003-8

6005

12 1)12 ar 90

UNCLASSIFIED

WORKING PAPER

## TASKER

1. PROJECT: 9002-B.

2. ENCRYPTED COORDINATES: 702078/939117.

3. BACKGROUND: Operational data available upon request.

G

## UNCLASSIFIED

Approved For Release 2000/08/08 : CIA-RDP96-00789R000900570003-8

This document is made available through the declassification efforts and research of John Greenewald, Jr., creator of:



The Black Vault is the largest online Freedom of Information Act (FOIA) document clearinghouse in the world. The research efforts here are responsible for the declassification of hundreds of thousands of pages released by the U.S. Government & Military.

Discover the Truth at: http://www.theblackvault.com

## Approved For Release 2000/08/08 : CIA-RDP96-00789R000900570003-8

we have beed to have b


9002-B 900312 12:00-1:00 V: 025 S: 01 ERV SDLD


## SUMMARY OF INFORMATION


The site is a structure/land/water interface. Specifically, there is a concrete building, a barbed wire chain link fence, and a large outlying body of water with sand near it. This building affects natural things. A much smaller house structure can be found in the area with a wooden plank walkway. See attached sketch.

HANDLE VIA SKEET CHANNELS ONLY

Approved For Release 2000/08/08 : CIA-RDP96-00789R000900570003-8







Approved For Release 2000708/08 : CIA-RDP96-00789R000900570003-8

and the second second