27 711 90

NOFORN

PROJECT SUN STREAK

WARNING NOTICE: INTELLIGENCE SOURCES AND METHODS INVOLVED

PROJECT NUMBER:	0126 (Tng)	SESSION NUMBER:	1
DATE OF SESSION:	12 FEB 90	DATE OF REPORT:	12 FEB 90
START:	1417	END:	1443
METHODOLOGY:	CRV	VIEWER IDENTIFIER:	052

1. (S/NF/SK) MISSION: To describe the target site (Volcano eruption in Columbia) in Stage 2 terminology.

2. (S/NF/SK) VIEWER TASKING: Encrypted coordinates only.

3. (S/NF/SK) COMMENTS: No Physical Inclemencies. 052 had progressed beautifully right up to the complete resolution of the site, when I inadvertently cued some site information into the session. I am teaching 052 to NEVER allow a monitor to "feed" into the session any information they 100 t may want the Viewer to get. I therefore apologized and had 052 abort the anglesession, making note of my)error.

4. (S/NF/SK) EVALUATION:

5. (S/NF/SK) SEARCH EVALUATION: N/A

MONITOR: 018

HANDLE VIA SKEET CHANNELS ONLY

NOFORN

CLASSIFIED BY: DIA (DT) DECLASSIFY: OADR


This document is made available through the declassification efforts and research of John Greenewald, Jr., creator of:



The Black Vault is the largest online Freedom of Information Act (FOIA) document clearinghouse in the world. The research efforts here are responsible for the declassification of hundreds of thousands of pages released by the U.S. Government & Military.

Discover the Truth at: http://www.theblackvault.com

ی ر*ن* Approved For Release 2000/08/08 : CIA-RDP96-00789R001200050004 12 Feb 90 PI: none F. Meade AV: none 1417 018 DI26 miss Bt 012(e MISS BE 0126 A. Round / Curra Soft B. energetics



0126

A. Curvy lage

DIZLE



A. Curvy Broom shaped hard B.

0126

A. Wavy Aceross Soft B. Water

A stoping per

Mountain

h

0126

A. Wavy Across Soft. B. Water A sloping down Sloping wp Pear down hard

B. Hills + Maurtain

<u>52</u> Blue Black

ADC BK Minertain

52

Celd Blue spark green

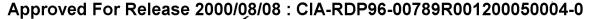
Approved For Release 2000/08/08 : CIA-RDP96-00789R001200050004

Smooth shiny icey AOL BK Volcano erupting Hot Red Rumble

<u>SZ</u> Rumble

JESSIAN 1443

Session was aborted monttor fed information that viewer was on a mountain.



Weather

Today: Partly sunny. High 61-66. Low 37-42. Wind NE 10-20 mph. Saturday: Cloudy, 30 percent chance of rain. High 50-56. Yesterday: AQI: 60, Temp. range 55-77. Details on Page C2



A News/Editorials B Style/Television C Metro/Obituaries/Classifie

Sections

inocol Comics weider Waahand Detailed inder on Page A2

25c

··· No. 345 108TH YEAR

FRIDAY, NOVEMBER 15, 1985

Higher in Areas Approximately 75 Miles From District of Columbia (See Box on A4)

Colombian Volcano Erupts, Killing Thousands





Unidentified child pulled from house hit by 15-foot wall of mud sits dazed near Armero.

Survivors Recall Night of Horror

© 1985, The Washington Post Company

By Bradley Graham

MARIQUITA, Colombia, Nov. 14-It came over them in the black of night, with the suddenness and force of a giant wave. swallowing everything in its wake.

Survivors of Armero, the Colombian cotton-growing town drowned in a river of mud and stones after the Nevado del Ruiz volcano erupted, told today of a night of horror in which family members were torn from each other as they struggled for air and secure ground.

Caked with mud, burned by the scalding temperature of the river of dirt and debris that overwhelmed their town, cut and battered from being dragged hundreds of yards across the valley floor, some of the victims of Armero were brought here to this neighboring village by Red Cross, Civil Guard and Army units.

They were unloaded from helicopters and transported in jeeps, trucks and other makeshift ambulances to a small, overcrowded country hospital. There they lay on crowded beds or cots and waited, many with tubes in their arms feeding medicine, to be evacuated to hospitals in Bogota.

Some wept. Others, dressed only in the underwear or bedclothes they had on when the disaster struck, shivered in shock in the warm air here.

The stories they recounted had haunting similarities-about awakening in their homes before midnight to cries of alarm and a heavy rain of ash, about grabbing children and the elderly, then fleeing to the streets, about finding nowhere to run as the Lagunilla River, normally just a tributary of the valley's main Magdalena River, turned into a raging mass of liquid earth.

Doris Rico Aldania, 21, said the river of mud and rocks came crashing through the

doors and windows of her home, pursuing See ARMERO, A34, Col. 5



mud and volcanic ash, a couple holds daughter after being rescued from Armero. Covered with



Three children, whose parents are missing, sleep in the back of a truck as they wait for a helicopter to lift them out of Armero. The girl in the foreground has a broken left ankle.

Red Cross Sees Toll Up to 20,000

By Bradley Graham Washington Post Foreign Service

MARIQUITA, Colombia, Nov. 14-A volcano in central Colombia erupted last night, triggering floods in valleys below that buried large sections of at least two towns under tons of mud and rubble. Government and Red Cross officials said the death toll could reach 20.000.

President Belisario Betancur declared a national emergency as Army, Civil Defense and Red Cross teams rushed to the disaster zone located around the 17,400-foot Nevado del Ruiz volcano, about 85 miles northwest of Bogota.

"The tragedy is immeasurable," said the president, who visited the devastated region this morning. "It is a new tragedy that has hit Colombia," he said, alluding to the siege of the Palace of Justice in Bogota last week in which 97 persons were killed. "But I'm sure that with the solidarity of the world and in the country, we will overcome," he added.

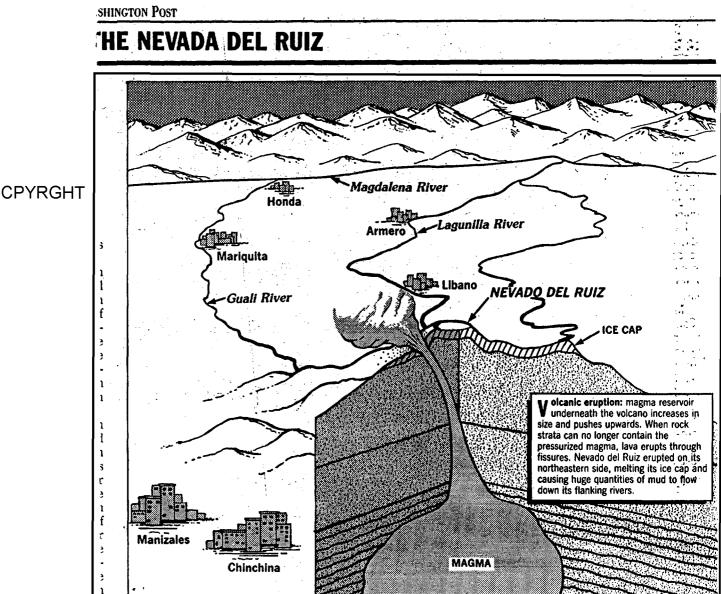
Part of the volcano's top exploded late vesterday, breaking off chunks of snow near the summit. The ice melted rapidly into cascading waters that gathered dirt and debris and turned the rivers at the mountain's base into killer currents.

The inundation took inhabitants of this farming region by surprise during the night, despite recent warnings that the mountain might erupt. It had been dormant for 400 years but had become restless in recent months.

Colombian geologists said the volcano, the second highest peak in Colombia's central range of the Andes, might continue erupting, further threatening populations helow it.

The government issued urgent appeals See VOLCANO, A34, Col. 1

 Months of harmonic tremors preceded the Nevado del Ruiz blast. Page A34



largest mud slides in South American history. The USGS' Dr. Darrel G. Herd described it as a "wall of mud, trees and ice that went racing down the valley to the Rio Magdalena, killing an estimated 1,000 people" then living in the valley.

ł

t

z

1

1

1

1

3

C

f

e

Why did Nevado del Ruiz go almost 400 years without a major eruption? Geologists say they don't know, but many suspect it is in the makeup of the magma that lies below the volcances that formed the Andes Mountains.

"The magmas in the Andes are very viscous and stickier, let's say, than the magmas that lie beneath the Hawaiian volcanoes," Christiansen said. This means they retain their gases, allowing pressure to build, rather than venting them in a way that would relieve the pressure that builds up inside volcanoes, he said. "Hawaiian volcanoes are always blowing off pressure, which might be one reason they don't erupt catastrophically."

Another reason lies with volcanoes themselves, among the most unpredictable phenomena of nature. Said Dr. Meyer Rubin of the USGS: "Volcanoes can go 1,000 years without an eruption. There's no way to predict their behavior."

The upward movement of magma can continue off and on for years,

building in strength until it exce the weight of the rocks above t are holding it in. The result can another eruption. The twin erupt of Nevado del Ruiz Wednesnight could thus signal the staran eruptive period that could

BY JO ELLEN MURPHY - THE WASHINGTON

another 10 years. There is also the chance t Nevado del Ruiz will have an imp on the world's weather. Depend on how much sulfur dioxide gas pumps into the upper atmosphe the erupting volcano could sen cloud of gas and dust around world blocking just enough sunli from reaching the surface to a the earth by a degree or two.

