et i sk

REMOTE VIEWING TRAINING SESSION


** *	*****	אר א	*****	****	****	****	かかかかかか	****	******	******
* *		,	x							*
	Remote Viewer :	тв β /	V 1							*
*	Remote viewer :	тр •	$\zeta $							*
*	Interviewer :	ға ()		•						*
*	111001/10/01 1	171 0								*
*	Observer(s) :									*
*					· · · · · ·					*
*										*
*	D .	01/17/05								*
* *	Date :	01/17/85								*
	Starting Time :	1304 hour	a 10	0.01						*
*	statting time :	1304 Hour	s, 10	Car						*
*	Site # :	0059								*
*										*
	Site Acquisit.:	CRV (CH	V ERV	PRV	ARV I	BRV (Other)	*
*										*
	Working Mode :	GT (GT	' HE			(Other)	*
* *	T 11 1 1		D	0			0.1		、	*
5.0	Feedback class:	C (A	В	С		(Other)	*
**	`* * * * * * * * * * * * * * * * * * *									*****
*	- 14	1/10 1	-	-						*
* *	Ending time :	1418 hour	s, 10	cal						*
	Notes : 34 52	י ד זאייכ ד	6 40'	4 <u>8</u> ''L	r					*
*	Notes : 54 JZ		.0 49	40 W						*
*	Highest stage :	04								*
*		0								*
*	Evaluation :	+								*
*										*
**	****	****	*****	* * * * *	י אר אר אר אר זיר ז	****	*****	ie sie sie sie sie sie sie sie sie sie	*****	****
**	*****	*****	****	****	****	****	*****	******	******	
*			SCRIP						_	*
*	Actual : Solar	One energ	y gen	erati	on p	lant	in tł	ne Mojave	desert.	*
	7	1 * 1 *		. 1			· · ·	- · · - - · ·	λῖ	*
* *	RV summ.: metal									
*		nae like t y, dry. e								
*	peppr	y, ury. e	even f	ougn	CULVE	eu (]	hrse i	ererence	origina	1)
**	*****	****	****	*****	****	****	*****	*****	******	* * * * * * *

This document is made available through the declassification efforts and research of John Greenewald, Jr., creator of:



The Black Vault is the largest online Freedom of Information Act (FOIA) document clearinghouse in the world. The research efforts here are responsible for the declassification of hundreds of thousands of pages released by the U.S. Government & Military.

Discover the Truth at: http://www.theblackvault.com

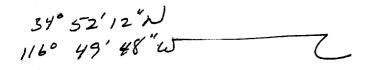




34°52'12"N 116-49'48"4

A: OUM ACROSS DIPP SMOOTH B: LAND

SZ: BROWN



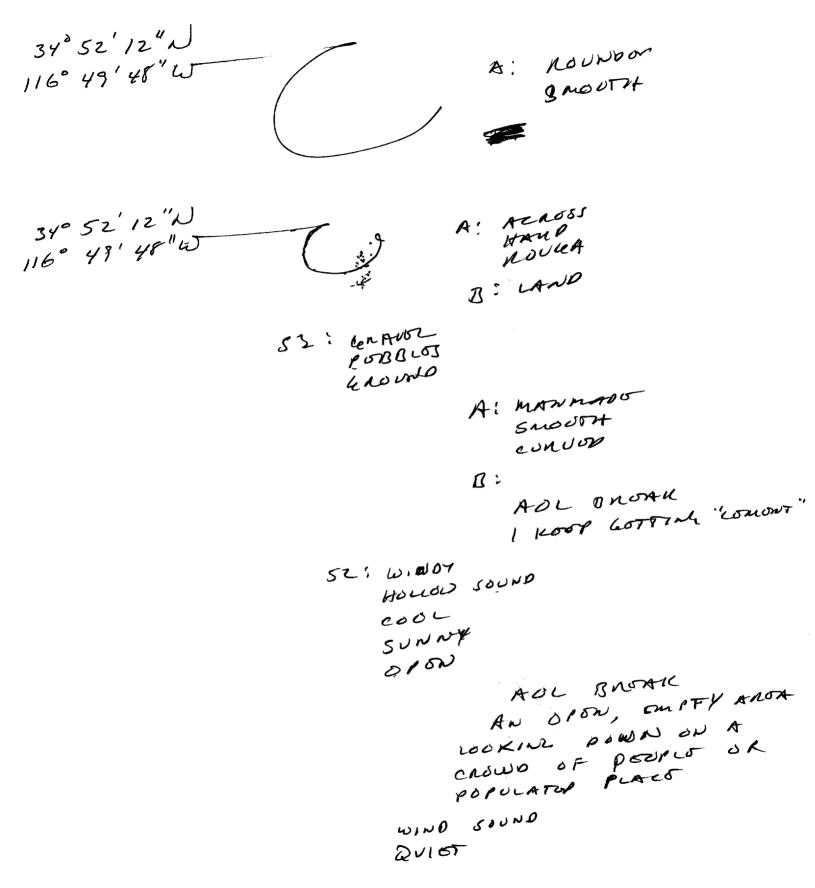
A:	HAND
	TUNA
	CUNUT
	Nould

B:

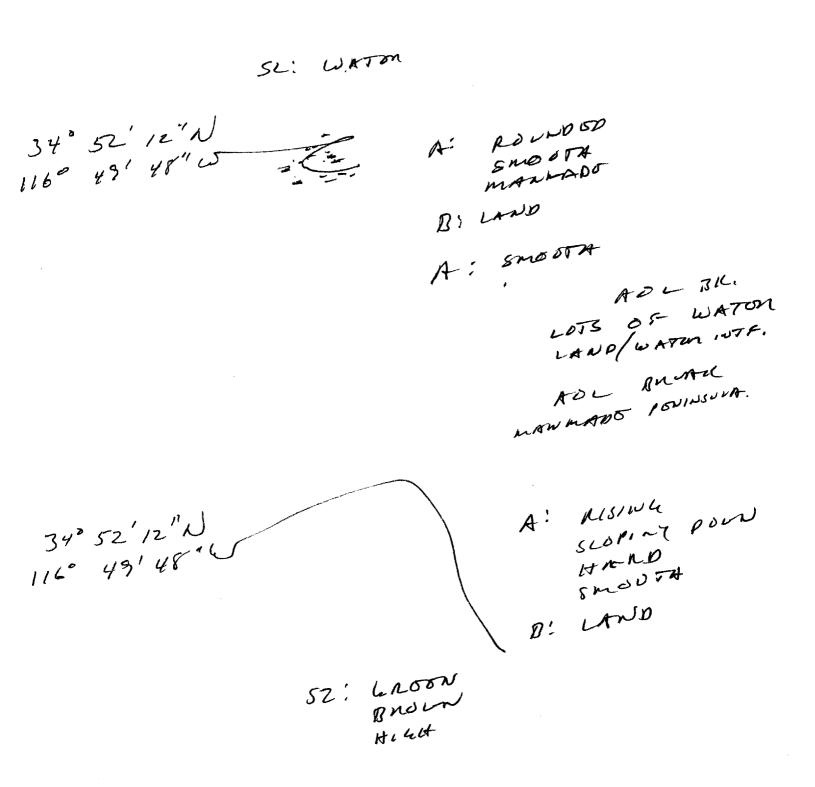
ADL BROAK CANYON

SZ: ROCKY ANADYO ROVEH PERBLY pry 34° 52' 12"N A: CONVO Smoot 116° 49' 48" W MARMADO Ade BROAK B: LIKE LA KINMDOD -CENENT CANTON .~ SURNOLNOINE NATANK unouno. SZ: GROY tol snortd LIKO COMONT EVEN ROUKH CUNVOR





· · ·



· · · ·

34° 52' 12"N

116° 49' 48' 6

A) SUPPORT DOM SMOUTH

AUL DROAL THAT LANGO CEMONT PATCH ON THO SIDE OF LIBRALTER.

A: MANMADO HAND ALAOSI DEILA B! BULLOING CITY

52' DRY ADORE TAN BUTLO BUTLO BUTLO WARM COUL RNOOZO OPONNOZI WIDO LOWN ADL BROAD LOWN.

34° 52' 12"N 116° 49' 48" W A: FIRM WARVY B: SAND C 34° 52' 12"N 116° 49' 48'W A: FLAT FINM HAND B:-----SL', Smooth EVON MANMADO comont Hlhot RIS EN THICK HORY 5LAZ AUL ANOXX OF HOREY COMONST SLABS. ADL BROAK ATOMIC PROVING GROUNDS. SPANSO

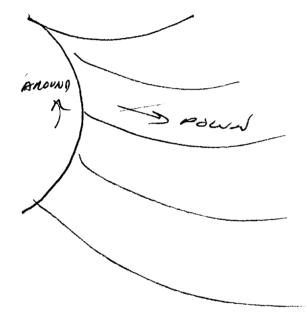
BUNKER

AOL BROAK OUTPOOR AMPITHOATON 34°52'12"N ABONT 34° 52' 12"N 116° 49' 48" W A: Acnoss SMOUTH B: LAND A', CURUOD uramon o 8m00 FH B! A: CUNVING ROULA ADI BROAC DRY NEVOR BOD SZ: WATER smooth LANGE UISTA Helest OVORCODICI 23 PLAIN SMOOTH NO UUH. ETEN FROSH AIM SAOR AUL BRINGER POLLUTION FACTORY SMELL HAZE VION SHAPE SHADE unor

Approved For Release 2000/08/08 : CIA-RDP96-00789R001500060001-9

52: LANGS SPON NOW ·W105 TALL SLOPING HILLH BONDATH SONSTHING

AOL BUSAIL ABOVE



SE,

• ,

NOL SKOTCH

BOL BROAN + VON PORS.

SZ! NO TASTS FAR-AWAY SOUNDS DUTSIDO BUILDING TAC BUILDING

ADL VISVAC BROAK RANGO SLOPING MOOF OF TALL BLDG, TOWOR ON NOSTAURAN ABOVO, BLOG DOZON. 34° 52'12"N Bronate A: 116° 49' 48" 65 miss 34° 52' 12" N 116° 49' 48" W Ai Dound Susort AUL RAAK Bi A! BROAKE FURN Smodot B: STRUCTURS 52: GUNSSY clown Leno ERI wann SK. wor LINSEN unoy WINDOWS METALIC ROLAXING 5LOPI-4 SMACHATE ELASI

•••

SZ: TAPONIALE SLOPING Low FLAT W105 55 NOW 1 Cotton ONG-SIDONOD E NOUNDER C TAPERED C

AOL BROAK 61000 000000

LADON COOL MOIST QUET BUSINGSS - LIKE



34° 52' R"N 116° 49' 48" W

AL STAGOD STEPPOD HAND MANMADE

B: TOP

521 Unoy motorice 101 mr 00 000 SMOUTH

Approved For Release 2000/08/08 : CIA-RDP96-00789R001500060001-9

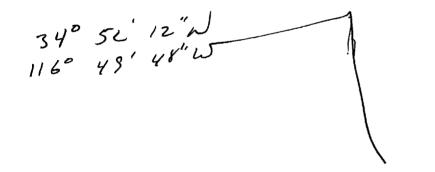
cincum Somi-circum

ROUND METAL ROUND ROOF

0000c5 cm 100

AOU BROAK VISUAZ OF A ROUND BALL ON TOP OF SOMETHING

ADL NDORAN THE WOND STEMIC"



۴,

pound STRAILAT A: SMODER B: STRUCTURG:

34° 52' 2"N) 116° 49' 48" 65 A SLOPINE DOUN Across 6000000 MANMOO MESS PREAC

34° 52' 12"N 116° 49' 48" 65 A: . ASL BROAD NATURAL ROCKS MAY285 MUSEUM 34° 52' 12 N 116° 43' 48" W A: ACNOSI DOLN SLOPIN SMOOTH HAND MANMOOD B: 34° 52' 22' N 116° 43' 48"W DUUN A: SLOPIL Snovord eshup monrow B% 52' 5,000 WIDE SMPRY BNDAD CUNUON FLATNOSS NO - BRONTIL LILO LINOS BOSSO SLADS FOR 4203 comont PAUING. DISTANCE Approved For Release 2000/08/08 : CIA-RDP96-00789R001500060001-9

•• **

2

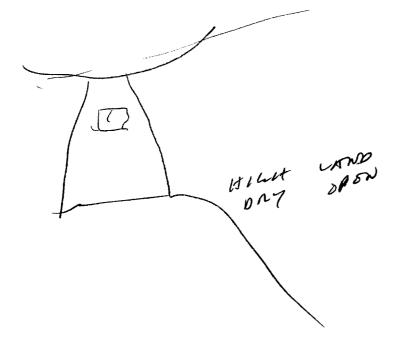
S2: morrie POINTER DALL opon OPSW STRUCTURM NANNOW AOL PROAL ANTONNA - UKS 2 Towark. COLD WINDY NOD BLACK tulet ADL PRIVE PRIME ROUNDOD ANDRUNA - LIVE SQUANOD NANNOW SENUCTURE. DISH SD ROUND AOL BROAK LAMES RADIO-TURIOSCUP WHI TO ANTONA. Vong Longo Vong TALL AI BROAK THIS PHING IS HUGO!

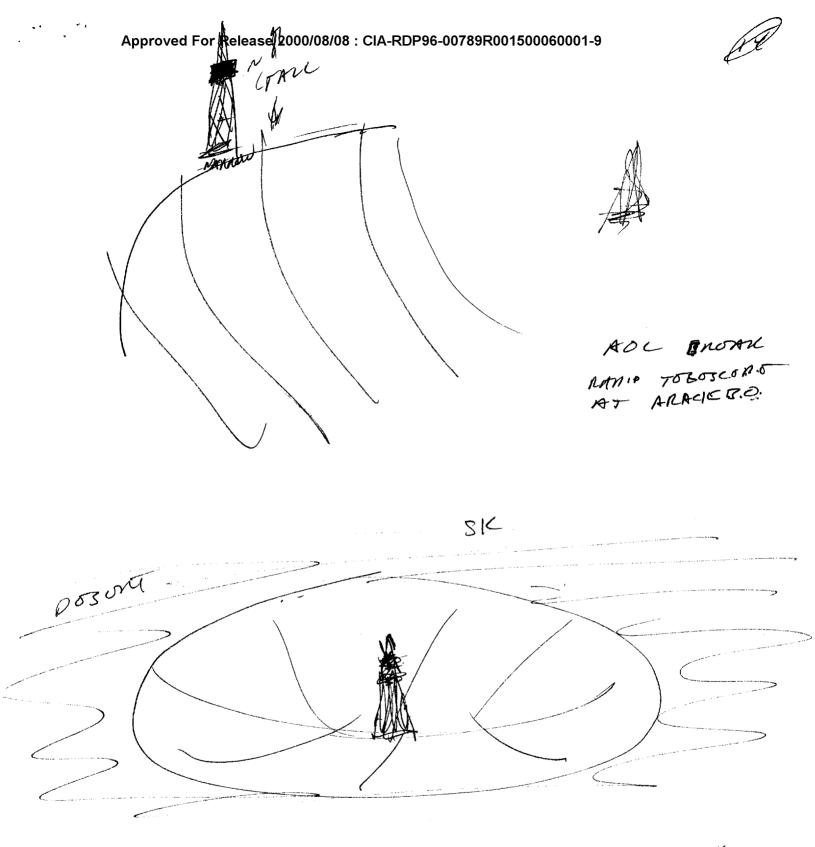
Approved For Release 2000/08/08 : CIA-RDP96-00789R001500060001-9

.

ADI DRIVE


13




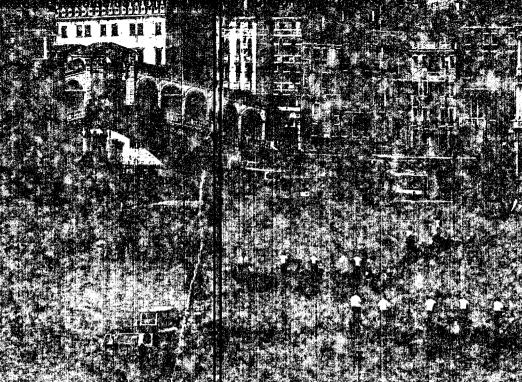


AN OVAK Motem chatel

CPYRGHT







Dressed in borrowed finery, Venice wears Byzantine arches and mullioned windows along the Grand Canal (right). Under Constantinople's sway from the seventh to the ninth centuries, Venice took control of her own destiny and ultimately usurped Byzantium's trade routes. She helped finance the Fourth Crusade, which in 1204 plundered treasures of Constantinople, including the famous bronze horses now adorning the lagoon city's Cathedral of St. Mark. If you must wait out an Athos storm, you will find no more dramatic haven than Simonopetra, high on a spur above the Aegean. It opens its dovecote of cells onto tiers of rickety balconies propped by aged beams. To walk along one 800 feet over the sea in a storm is an act of faith. Clutching the splintery rail, stepping over a gap in the floor planks, I looked down mesmerized at walls of water battering walls of rock.

Next day Simonopetra no longer shook. The wind had lost its howl; the sea was flattening its crests. No more dodging waves. I had been lucky. Not so that boy who looked like my son. As he leaped across the rocks, a wave swept him away before his father's eyes. When the boats ran again, they found his body and brought it in from the sea. HE YEAR 1071 was a bad one for the Byzantines, East and West. At Manzikert, in the highlands of eastern Turkey, the multinational Byzantine Army, riven by dissensions and desertions and for once sloppy in reconnaissance, was annihilated by the invading Seljuk Turks it had marched east to destroy. Anatolia, breadbasket and prime recruiting ground for Byzantium, subsequently was stripped forever from Christendom, opening the way to later Ottoman invasions of Europe.

In Bari, port city in southeastern Italy, I saw blood on the pavement. Assassins had gunned down a political opponent, and grieving partisans marched around the stain in bitter memorial. Nine centuries earlier blood had flowed in the streets of Byzantine Bari, sacked by the Normans after a threeyear siege. Five years after the Battle of Hastings in England, the Normans had conquered southern Italy.

The year 1204 was even worse. On April 13, Fourth Crusaders en route to Jerusalem committed what historian Sir Steven Runciman called "the greatest crime in history" the Christian sack of Constantinople. Burning, pillaging, raping, the crusaders looted what they didn't destroy to enrich Venice, Paris, Turin, and other Western centers with "every choicest thing found upon the earth." (They even brought back *two* heads of John the Baptist, so rich was Constantinople in relics.)

When, after 57 years, a Byzantine emperor once again reigned in Constantinople, the

proved For Release 2000/08/08 ; CIA BDP96-00789R991500060001-9 National Geographic, December 1985

CPYRGHT