Approved For Release 2000/08/08 : CIA-RDP96-00789R001500540001-6

GEOREF/NOFORN - HANDLE VIA SKEET CHANNELS ONLY

PROJECT SUN STREAK (U)

WARNING NOTICE: INTELLIGENCE SOURCES AND METHODS INVOLVED

PROJECT NUMBER:0065SESSION NUMBER:1DATE OF SESSION:26 MAY 88DATE OF REPORT:26 MAY 88START:1454END:1525METHODOLOGY:CRVVIEWER IDENTIFIER:025

1. (S/NF/SK) MISSION: Stage 2 training. Site was Okefenokee swamp.

2. (S/NF/SK) VIEWER TASKING: Coordinates 3044/8215.

3. (S/NF/SK) COMMENTS: Advanced visual (AV) of "Hersey's chocolate factory"; this became AOL drive. (A little better attention to structure may have avoided the problem).

4. (S/NF/SK) EVALUATION:

1 equals Novan 5 ms (A) 4 HV 3 UV J LV 1 gronalen CPT, USA

SG1J

SECRET/NOFORN - SKEET CHANNELS ONLY

CLASSIFIED BY: DIA-DT DECLASSIFY : OADR

Approved For Release 2000/08/08 : CIA-RDP96-00789R001500540001-6

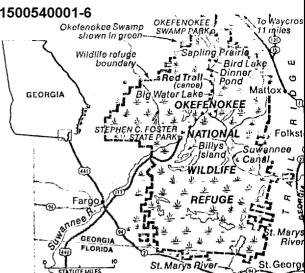
This document is made available through the declassification efforts and research of John Greenewald, Jr., creator of:



The Black Vault is the largest online Freedom of Information Act (FOIA) document clearinghouse in the world. The research efforts here are responsible for the declassification of hundreds of thousands of pages released by the U.S. Government & Military.

Discover the Truth at: http://www.theblackvault.com





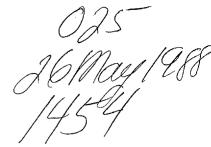
Okefenokee, the Magical Swamp

HERE IS SOMETHING wonderfully elemental, marvelously primeval about bog, marsh, or swamp. The waters, the muck, the rushes and cattails fairly teem with life from the lowest forms on up the scale of evolution. Indeed it was in swamps, was it not, that life first emerged from the sea to colonize the land? And thus it was with an atavistic feeling of coming home that I stepped into Clay Purvis's canoe at the northern entrance to Okefenokee Swamp on a cold, clear December morning.


Clay, a quick-moving, slightly built naturalist-guide for Okefenokee Swamp Park, has spent a good part of his 22 years exploring the inner recesses of Okefenokee.

Like a vast saucer of tea, Okefenokee spills its dark waters across 680 square miles of southeast Georgia and northern Florida. Here Spanish moss-draped cypress, open-marsh "prairies," and piny islands offer refuge to wildlife and serenity to man.

169




HV-Hang PL-MORE





S-2 Dark Burun





H. Moind Ancellar Some Huck All Be plocessed

