SECRET/NOFORN - HANDLE VIA SKEET CHANNELS ONLY

PROJECT SUN STREAK (U)

WARNING NOTICE: INTELLIGENCE SOURCES AND METHODS INVOLVED

PROJECT NUMBER: 1022 SESSION NUMBER: 1

DATE OF SESSION: 23 JUN 88 DATE OF REPORT: 23 JUN 88

START: 0901 END: 1014

METHODOLOGY: CRV VIEWER IDENTIFIER: 025

1. (S/NF/SK) MISSION: Stage 3 training; site was Cappadocia Caves, Turkey. [Note: This site was selected specifically for its level of complexity; it is ordinarily the most difficult Stage 3 site with which a CRV trainee is presented].

- 2. (S/NF/SK) VIEWER TASKING: Coordinates 3840/1022.
- 3. (S/NF/SK) COMMENTS: A commendable, if not arduous, performance on the part of 025 against this tough site. The viewer was informed, both during and after the session, that this was the most difficult site, requiring the most work, of any Stage 3 task. The final site sketch can be found on page 9 of the transcript; it represents ideal Stage 3 contact, both in aspect and dimension. Further, at no time during the session did 025 attempt to "guess" what was being dealt with, (i.e., the "content" of the signal line)—the total effort was placed upon CRV structure.

4. (S/NF/SK) EVALUATION: (1) 4 8

SG1J

SECRET/NOFORN - SKEET CHANNELS ONLY

CLASSIFIED BY: DIA-DT DECLASSIFY : OADR

Approved For Release 2000/08/08: CIA-RDP96-00789R001500630001-6

This document is made available through the declassification efforts and research of John Greenewald, Jr., creator of:


The Black Vault



The Black Vault is the largest online Freedom of Information Act (FOIA) document clearinghouse in the world. The research efforts here are responsible for the declassification of hundreds of thousands of pages released by the U.S. Government & Military.

Discover the Truth at: http://www.theblackvault.com

CPYRGHT



Gülşehir Avanos

Mlanlı Dağı 4

5,379

Ali Dağı

Nevşehir Ortahisar Ürdüp

Ortahisar Ürdüp

FANUT MILES


ENVEŞ DAĞI

BIRATOR MILES

ENVERNE MILES



Less than 200 miles from Ankara. Turkey's modern capital, lies timeless Cappadocia. In the prehistoric past, 12,848foot Erciyeş Dağı spewed a mantle of lava and ash over the region, eroding rains and wind created the cone-spiked scenery of today. Here, at the peak of population, some 30,000 early Christians sought haven The First Epistle General of Peter, addressed to dispersed Christians, includes the Cappadocians in its salutation, but the Biblical name Cappadocia no longer appears on modern Turkish maps




Approved For Release 2000/08/08: CIA-RDP96-00789R001500630001-6

Approved For Release 2000/08/08: CIA-RDP96-00789R001500630001-6 Release 2000/08/08 : CIA-RDP96-00789R001500630001-6 Approved For Release 2000/08/08: CIA-RDP96-00789R001500630001-6

MACHIEL CONCAR LAND / include Land/high


MACHIEL CONCAR LAND / include Land/high



5

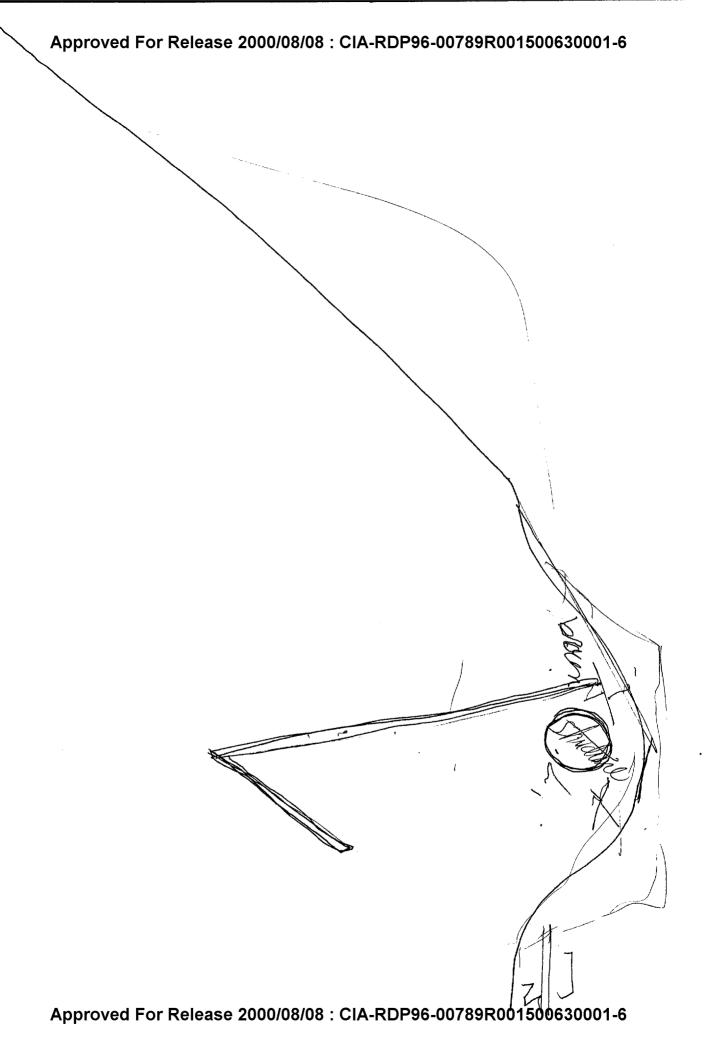
Mulan






8


AL-BE MU ALCOME MANON MANON MANON





midle and find




H-DAK MINIMA MIN









2000/08/08: CIA-RDE96-00789R00150063000