NOFORN

PROJECT SUN STREAK

WARNING NOTICE: INTELLIGENCE SOURCES AND METHODS INVOLVED

PROJECT NUMBER: 8815

SESSION NUMBER: 02

DATE OF SESSION: 27 OCT 88

DATE OF REPORT: 27 OCT 88

START: 1300

END: 1345

METHODOLOGY: ERV

VIEWER IDENTIFIER: 018

1. (S/NF/SK) MISSION: Access, identify, and describe an object identified from overhead photography and labelled Target

- 2. (S/NF/SK) VIEWER TASKING: Viewer 018 tasked with mission requirements reflected in Para 1, above.
- 3. (S/NF/SK) COMMENTS: No inclemencies noted. Session 01 conducted in CRV mode with viewer tasked to describe and identify the origin and mission of Target B. Results of Session appeared inconclusive. Results of Session 02 appear more responsive to tasking. A Summary of Information is attached.

The state of the s (S/NF/SK): EVALUATION:

HANDLE VIA SKEET CHANNELS ONLY

- NOFORN

CLASSIFIED BY: DIA (DT) DECLASSIFY: OADR

This document is made available through the declassification efforts and research of John Greenewald, Jr., creator of:

The Black Vault



The Black Vault is the largest online Freedom of Information Act (FOIA) document clearinghouse in the world. The research efforts here are responsible for the declassification of hundreds of thousands of pages released by the U.S. Government & Military.

Discover the Truth at: http://www.theblackvault.com

memorandum

DATE: 27 October, 1988

ATTHOF: DT-5

SUBJECT: SESSION SUMMARY (C/SS)

TO: DT-S (ATTN: 079)

1. (S-SS) STATISTICS:

Viewer: 018
Session date: 27 OCT 88
Start time: 1304
End time: 1339
Mode of operation: ERV
PI: None
AV: None

- 2. (S-SS) CUING: Encrypted coordinates 110698/259179.
- 3. (S-SS) RESULTS:
- a. The general location of the site is a snow covered mountain which has a long, ridged top. The location of the object is somewhere on the side of this mountain, near the bottom of the snow line (see drawing of AREA, attached).
- b. The object has a rounded top which is split open, and an apparently open bottom which has lines and "long, rounded, ribbed things" coming out of it, down to the ground. There is very short grass growing up around the bottom of it (see drawing of OBJECT, attached).
- c. The object appears to have gotten to this place by falling there at an angle. The path of fall began in darkness, and was parallel to the surface of the earth. As it began to fall, its angle to the earth grew exponentially; i.e., the more it fell, the steeper the angle, with an ever increasing rate (see drawing of PATH, attached).
- d. I found no people at the site, and got the definite impression that the object was not put here on purpose, but just "happened" here. There were two instances where I got very vivid impressions of a jet fighter-type plane flying close overhead. I had the feeling that the pilot was looking for this object, but did not see it. There was also an impression of a very ornately topped "temple"-type building which was also very isolated in the high mountain country. While looking at this building, I could tell that I was about a mile or so away, over a few mountaintops, from the place where the object is located.

OPTIONAL FORM NO. 10 (REV. 1-80) GSA FPMR (41 CFR) 101-11.6

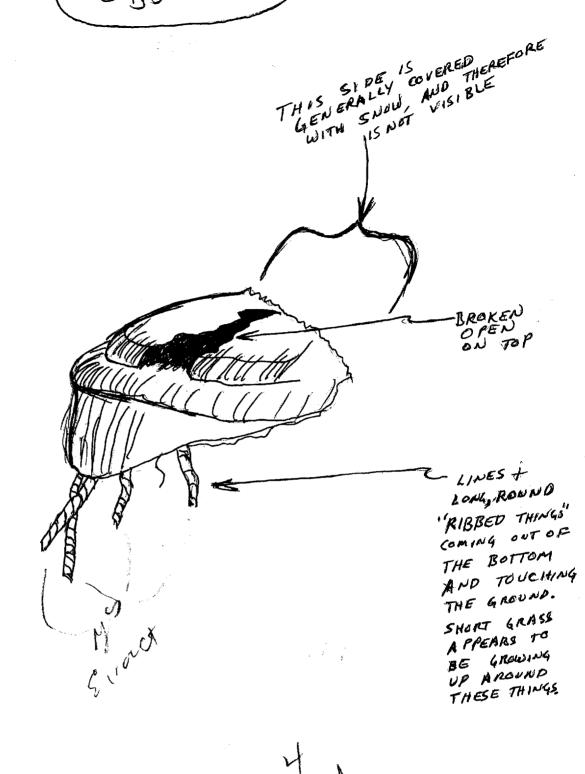
☆ GPO : 1985 O - 461-275 (364)

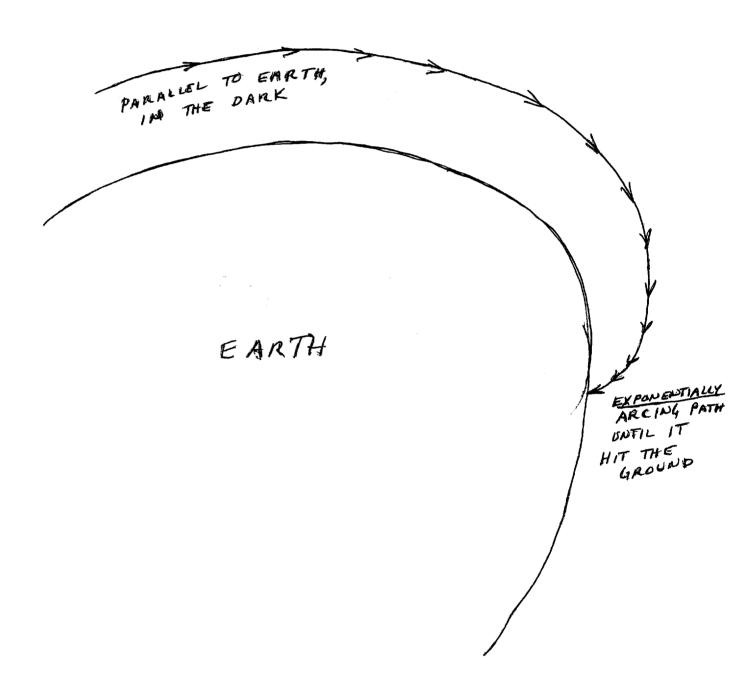
مرر


MA

e. When prompted to find out what this object does, I could not make any sense of it, and finally determined that it doesn't do anything now. Tracking it back through time, I got a mental "cartoon-like" image of what appeared to be a flying mailbox, with legs (see drawing of FLIGHT, attached).

Approved For Release 2000/08/08: CIA-RDP96-00789R001800270001-3 SKY SNOW ON TOPS GRASS SCATTENED ABOUT IN GENERAL UPHILL DIRECTION







- OBJECT IN FLIGHT

- REMINDS OIR OF FLYING

MAIL BOY

- IDENTIFIED AS A SATECLITE.

Approved For Release 2000/08/08 : CIA-RDP96-00789R001800270001-3 " lot al snow"
"wipe mt. top" a greenish color - Like a hole in the SNIW, a hole in the Ground, Curico. Some pieces that are touching the ground. "Ribbed," Grass ground It. In the openor. Object - Describe -Locks defines. A mons & flat the bettom & going Down to the ground. Like cables. Ribbed. Co troves SNOW or It. What Dio the object Do? It hit the grown It fell. It was At an angle theres an open part on this that Looks jagger. It's metal, Looks like an old bruken Skull. Hew DID For the ckrick Do Real fast, Made Amess Something tried to show it Down, when It hit, It scattered. A white powder wasn't any body around. The Path was parallel to the ground
Fell Irom the sky but not
like a meter. Before it
started was Dark
of parallel to the ground. A Satellite. It anchell in The more it Approved For Release 2000/08/08: CIA-RDR96-00789/001800270001/3201.

Approved For Release 2000/08/08: CIA-RDP96-00789R001800270001-3 Started falling Before it has Beautiful country. apart at just happenes here. wasn't put have no me had any-thing to do with this Jet plane styning over. May be Lookings for it. Maplaple around when it hit. A white building miles away but the only thing around. Ornate- Temple Flywg Boll Box