*



PROJECT 93-215-P

PERIOD COVERED 16 NOV 93

PREPARED BY:

TECHNOLOGY ASSESSMENT AND SUPPORT ACTIVITY OFFICE FOR GROUND FORCES DIRECTORATE FOR MILITARY ASSESSMENTS NATIONAL MILITARY INTELLIGENCE PRODUCTION CENTER DEFENSE INTELLIGENCE AGENCY This document is made available through the declassification efforts and research of John Greenewald, Jr., creator of:



The Black Vault is the largest online Freedom of Information Act (FOIA) document clearinghouse in the world. The research efforts here are responsible for the declassification of hundreds of thousands of pages released by the U.S. Government & Military.

Discover the Truth at: http://www.theblackvault.com

DATA SUMMARIES

(S/NF/SG/LIMDIS) Following are the perceived highlights from each source.

(S/NF/SG/LIMDIS) Source A:

-- The target is outside with uneven terrain and has the color bright green at the site. Water can be found in the vicinity. The site is busy and active. There are transportation vehicles/cars moving at a very fast rate on a roadway or through a thoroughfare and people are present (enclosure 3a). A high, tall, and large lattice-work structure is to the right which has support beams and is near a rocky area (enclosures 3b,c and d). A bridge and tunnels may be found in the vicinity. An object shaped like a wheel consisting of industrial metal or steal and is turning around in motion (enclosure 3e). Although the target site itself is transient, people may live around the outlying area.

- (S/NF/SG/LIMDIS) Source B:

-- The target occurs within a location that appears sunken below the surrounding terrain. The terrain downslopes towards the target, sometimes steeply, and these slopes have a heavy cover of low vegetation (enclosure 3f). It is very damp within the vicinity of the target and feels "overcast" here.

-- The target consists of an arched structure which is constructed of stone blocks (enclosures 3g and h). This structure is perceived to be "historic"; that is, late colonial/pre-Civil War in origin. There has been some sort of movement associated with this structure in the past relating to transportation (enclosure 3g). It does not feel as if a road passes under this arch, but rather a linear trough-like depression reminiscent of a ditch or canal that has become dysfunctional and is no longer used for its original purpose. It is perceived as if portions of the sides of this trough-like feature are also of stone blocks.

REPRODUCTION REQUIRES APPROVAL OF ORIGINATOR OR HIGHER DOD AUTHORITY

FURTHER DISSEMINATION ONLY AS DIRECTED BY DIA/PAG OR HIGHER DOD AUTHORITY

CLASSIFIED BY MULTIPLE SOURCES DECLASSIFY ON OADR

1

NOT RELEASABLE TO FOREIGN NATIONALS STAR GATE Approved For Release 2000/08/08 : CAPROP96-00789R002500200012-0

-- There is the concept of "pumping action" associated with the target. There is also the concept of this location once being a "monitoring point" along a larger network. There are also chains present as well as a series of wavy, parallel lines (enclosure 3f).

-- I sense that people can walk over the top of this structure as well as under it. The area below the archway is damp and "dirty" and is perceived to be difficult to walk through at times.

-- There is a truncated structure spatially associated with the first structure. It has a walkway leading up to a doorway and the structure itself appears to "blend" into, or is partially covered by, the downsloping terrain. This second structure feels "younger" than the first. There are people walking past this second structure but I feel that access into it is limited.

-- There is a tall object within the vicinity of these structures. It has the feeling of being a column, but there is something additional to its makeup. The "column" itself appears to stand alone, yet there is an irregularly shaped feature which is associated with the top. It is hard to ascertain because of the very large trees surrounding this object. The top appears to "blend in" with the overhanging tree limbs (enclosure 3i).

-- There is a feeling of a "man and a horse" associated with this target.

-- A rapidly spinning "disc" sometimes occurs on the site. However, the odd thing is that the orientation of the "disc" is vertical and rapidly passes.

-- There is a dark red-brown color associated with the site. It is somehow associated with the "natural" aspect of the site.

-- The word "WASHINGTON", or "WASHINGTON era" feels associated with this target; not the District itself per se, but some other association; maybe the name of the target site, or a namesake concept.

ŝ.

-- It is perceived that at some point in time, this target was associated with the concept of military i.e. logistically or part of a larger scheme or plan.

2

- (S/NF/SG/LIMDIS) Source C:

-- I felt that I was first outside and I could see a large "X" (enclosure 3j). There were long slender "lines" or "poles" and men were behind or beside these "lines" or "poles" (enclosure 3k). Objects associated with the site were large and slender but one object came up and formed a semi-circle (enclosure 31).

-- There was a structure that was dome-like associated with the site. This structure could be somewhat underground and it reminded me of a tunnel (enclosure 3m).

-- Overall, dark colors (black and brown) were associated with the site. A lot of motion was associated with the site. Vehicles are associated with the site (enclosure 3n).

-- At one point, I could see big square objects lined up and they were sitting on a rail. I then could see an object that was formed like a big "star" (enclosure 30).

-- Water was near the site. An access road was near the site.

-- "AAA" were letters I could see associated with the site (enclosure 3p).

-- The word "Jackson" phonetically surfaced.

-- Large exotic animals were somehow associated with the site.


-- Overall, I had the feeling that men were working at the site but then I had the feeling that when people come here, they come with a purpose in mind. At first I had the feeling that the site was somewhat isolated but that it can get very busy here.

- (S/NF/SG/LIMDIS) Control Person:


-- The target is large and has many pillars that line the upper level going around the large room below. At the top center there is a roundish opening with what looks like stained glass, because there are many colors. The target is a place for thinking or contemplation (enclosure 3q). ÷

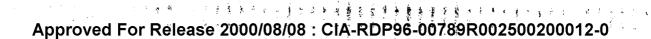
3

NOT RELEASABLE TO FOREIGN NATIONALS STAR GATE LIMDIS Approved For Release 2000/08/08 : CIA-RDP96-00789R002500200012-0




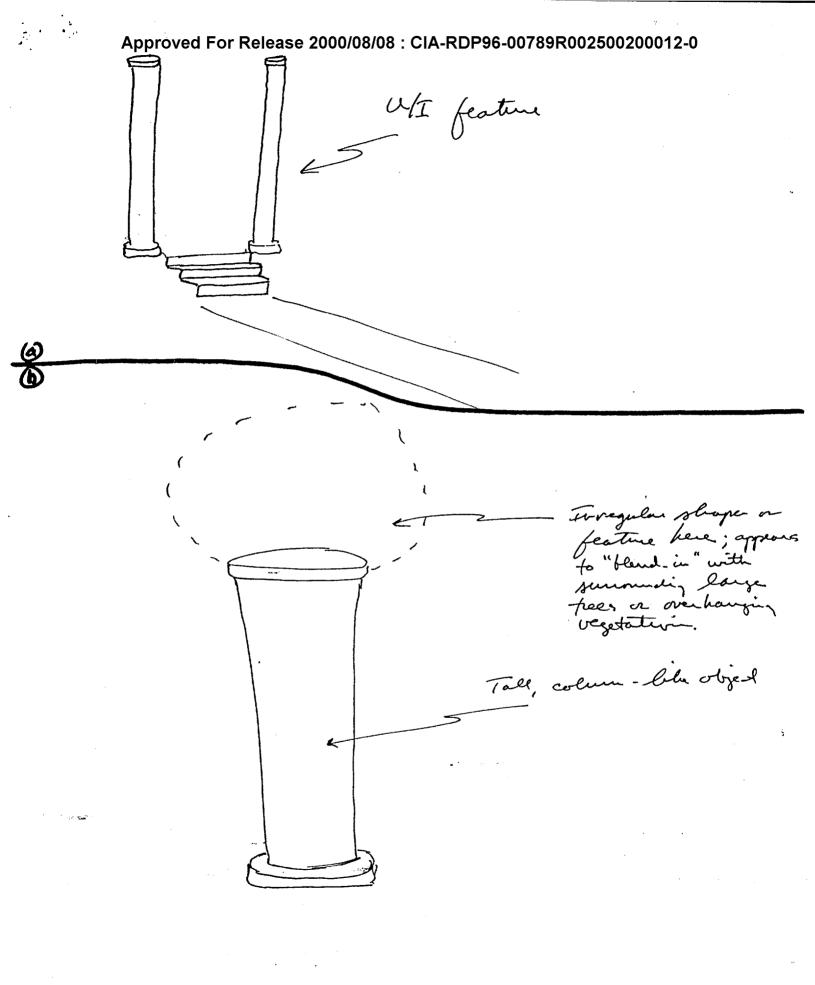
oved For Release 2000/08/0

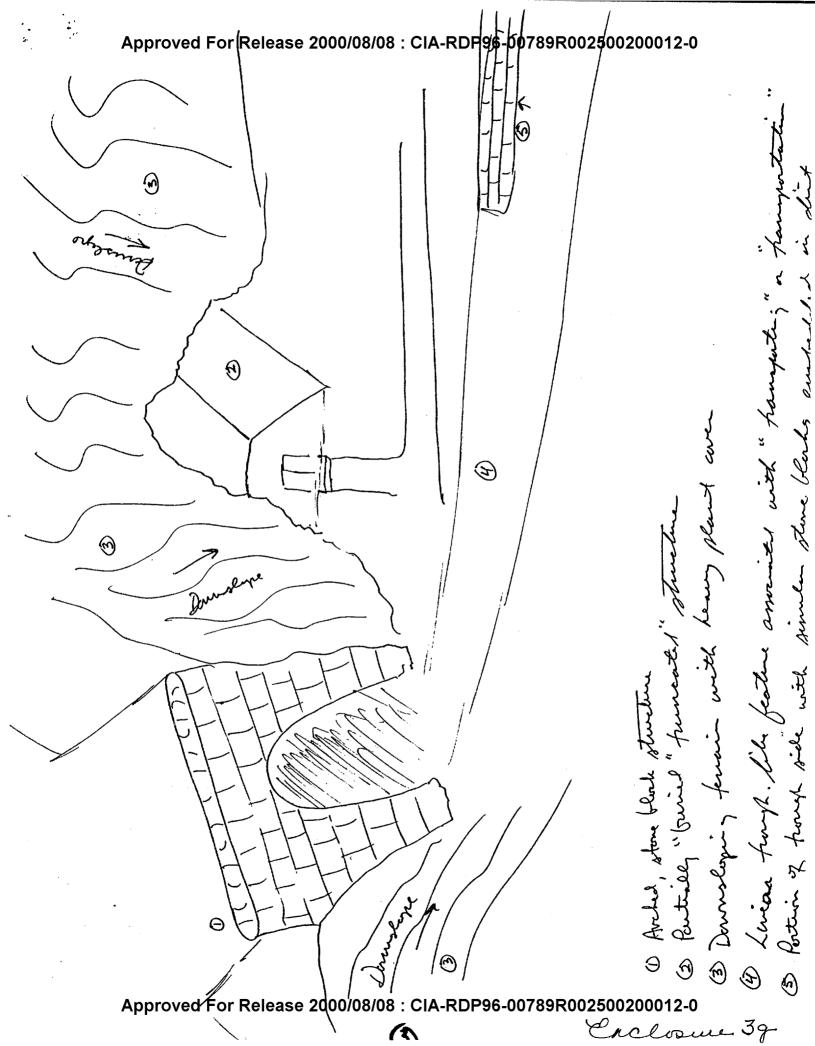


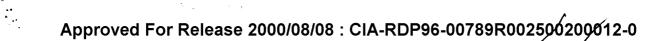


Fructure with De









х х х

3

frost fr

1

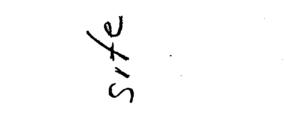
Approved For Release 2000/08/08 : CIA-RDP96-00789R002500200012-0 Caclosure 3A


61


Approved For Release 2000/Q8/08 : CIA-RDP96-00789R00250 Jourserve 25 Heavy cover mincuted Structure Walkway Linen Frongh - like feature; 1.e. Litch or canal. Damp and muddy. ٢ 6 N/I objects series of waver parallel lin - U/I object D. U/I object Approved For Release 2000/08/08 : CIA-RDP96-00789R002500200012-0 Caclosure 31


 \mathbf{A}

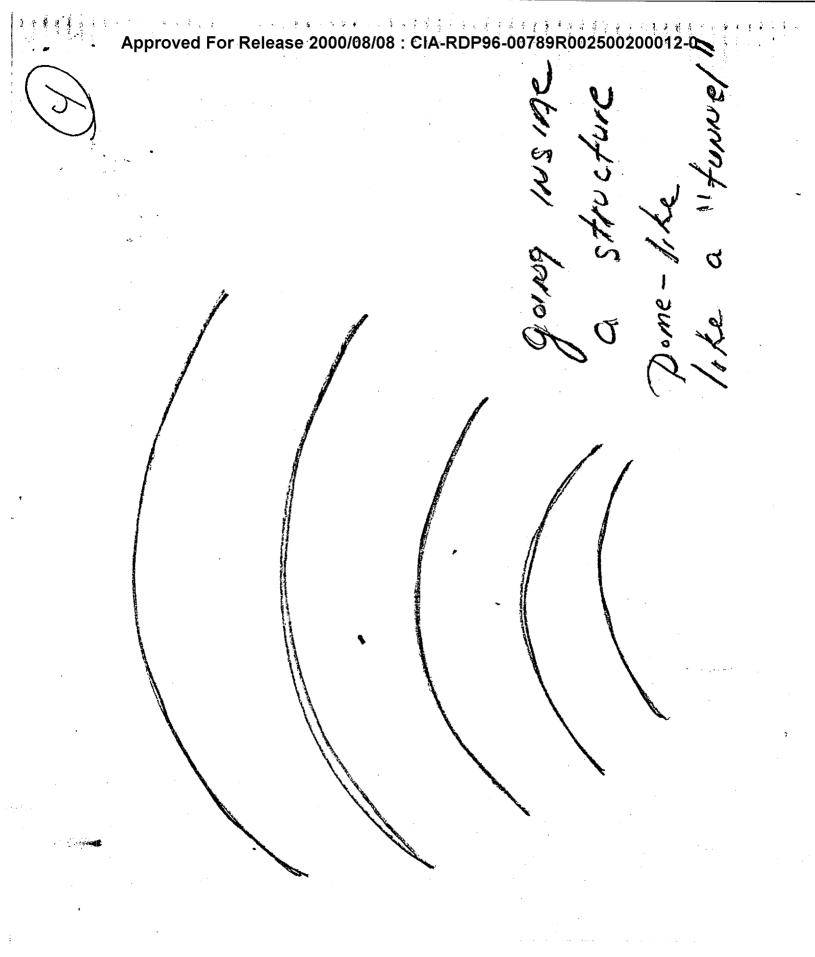
1 -













Caclouie 3m




large guard NO N

nclouie

3m





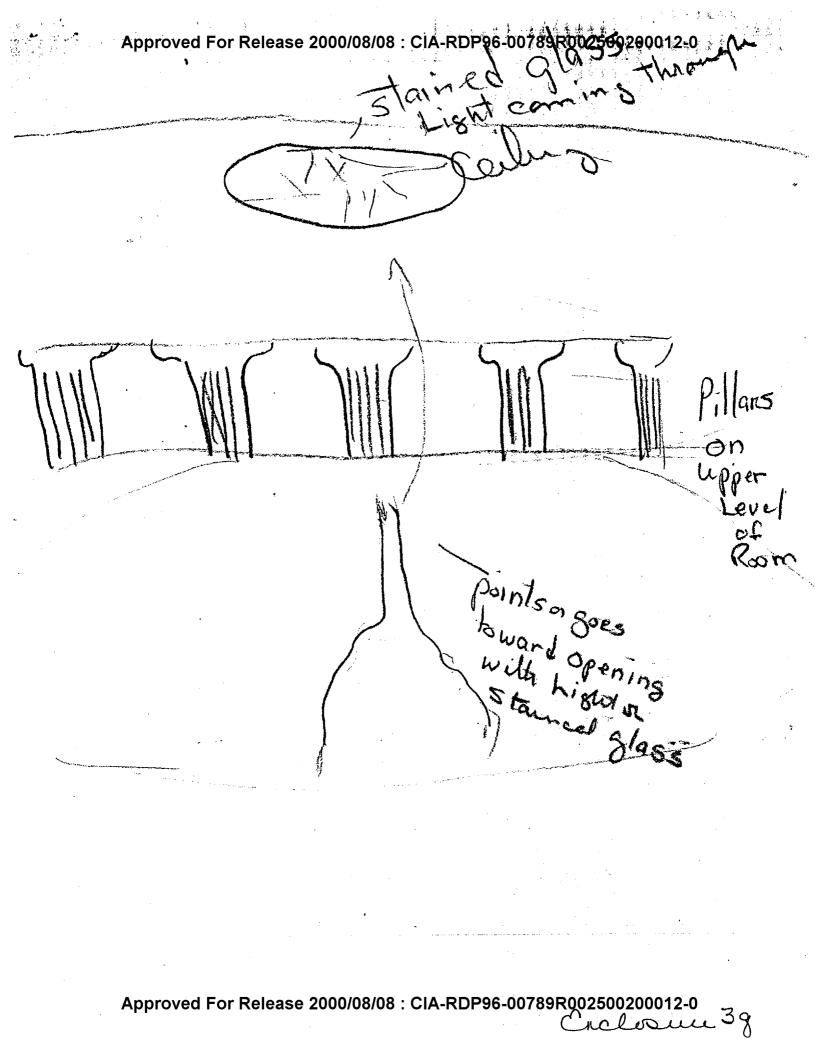


IMAGE MESSAGE TRANSMISSION

DATE:	931116
-------	--------

TIME: 0900-0930

DAY : Tuesday

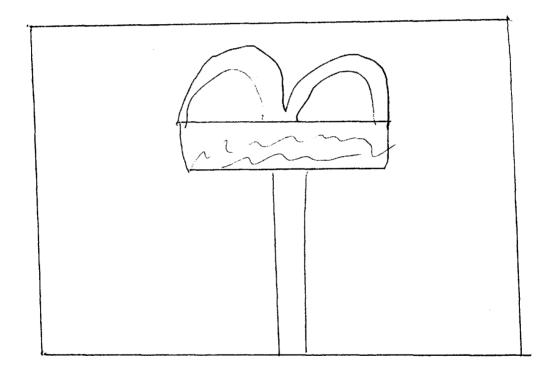
LOCATION: Highway Interchange 85%0 in Crestview Florida

WEATHER: 70 deg, 0 Wind, and Cloudy

CONDITIONS: A lot of traffic going and coming, had just eaten breakfast


PHOTOGRAPH: Two were taken, Numbers 6 & 7


SUBJECT: A large MCDONALD"s sign



SGFOIA3







Approved For Release 2

Fint Alt Minn

1.

Approved For Release 2000/08/08 : CIA-RDP96-00789R002500200012-0

PROJECT EVALUATION FEEDBACK

93-215-93 PROJECT NO. 16 NOV 93 DATE OF PROJECT **EVALUATOR** SG11-

The following is an evaluation form for the project you reviewed. Please Technology Assessment complete this form and return to and Support Activity.

SG1J

Is the information accurate? (Circle response) Α.

<u>Categories</u>	Source <u>A</u>	Source <u>B</u>	Source <u>C</u>	Control <u>Person</u>
(5) Yes (true)	(5)	(5)	(5)	(5)
(4) May be true	(4)	((4))	(1)API	(4)
(3) Possibly true	(3)	(3)	(3)	(3)
(2) Possibly not true	(2)	(2)	(2)	(2)
(1 No	(1)	(1)	(1)	(1)
(0) Unsure	(0)	(0)	(0)	(0)


What is value of the Source(s) ' information? (Circle response) в.

(5)	Major significance	(5)	(5)	(5)	(5)
(4)	High value	(4)	((4))	(4)	(4)
(3)	Of value	(3)	(3)	(13)	(3)
(2)	Low value	(2)	(2)	(2)	(2)
(1)	No value	(1)	(1)	(1)	(1)

NOT RELEASABLE TO FOREIGN NATIONALS LIMITED DISSEMINATION STAR GATE Approved For Release 2000708/089: @#ANRDF96-00789R002500200012-0

C. Rationale for source evaluation. Provide rationale/analysis which led to your evaluation of responses provided above. Include confirmatory/new confirmatory data and whether collection requirements are currently validated/tasked to either obtain or verify such data. Please provide your written evaluation by source.

Source pictures consistent with actual photographs of the area.



SG1H

OFFICE/PHONE NUMBER

OF CONTRACT

NOT RELEASABLE TO FOREIGN NATIONALS LIMITED DISSEMINATION STAR GATE Approved For Release(2006/2007089. CHERDED 500789R002500200012-0

Approved For Release	2000/08/08 : CIA-RDP96	-00789R002500200012-0
	DECITE	

PROJECT EVALUATION FEEDBACK

93-215-P PROJECT NO. DATE OF PROJECT 16 KOU 9-**EVALUATOR** SG1I

The following is an evaluation form for the project you reviewed. Please complete this form and return to Technology Assessment and Support Activity. SG1J

Is the information accurate? (Circle response) Α.

<u>Cat</u>	<u>egories</u>	Source <u>A</u>	Source <u>B</u>	Source <u>C</u>	Control <u>Person</u>
(5)	Yes (true)	(5)	(5)	(5)	(5)
(4)	May be true	((4))	(4)	(4)	(4)
(3)	Possibly true	(3)	(3)	(3)	(3)
(2)	Possibly not true	(2)	(2)	(2)	(2)
(1	No	(1)	(1)	(1)	(1)
(0)	Unsure	(0)	(0)	(0)	(0)

What is value of the Source(s)' information? (Circle response) Β.

Major significance	(5)	(5)	(5)	(5)
High value	(4)	(4)	(4)	(4)
Of value	(3)	(3)	(3)	(3)
Low value	(2)	(2)	(2)	(2)
No value	(1)	(1)	(1)	(1)
	High value Of value Low value	High value(4)Of value(3)Low value(2)	High value(4)(4)Of value(3)(3)Low value(2)(2)	High value (4) (4) Of value (3) (3) Low value (2) (2)

SG1A

PROJECT EVALUATION FEEDBACK

PROJECT NO. DATE OF PROJECT **EVALUATOR**

The following is an evaluation for the project you reviewed. complete this form and return to the project with the project you reviewed. SG1I Please , Technology Assessment and Support Activity.

Α. Is the information accurate? (Circle response)

<u>Cate</u>	egories	Source <u>A</u>	Source <u>B</u>	Source <u>C</u>	Control <u>Person</u>
(5)	Yes (true)	(15)	(5)	(5)	(5)
(4)	May be true	(4)	((4))	(4)	(4)
(3)	Possibly true	(3)	(3)	(3)	(3)
(2)	Possibly not true	(2)	(2)	(2)	(2)
(1	No	(1)	(1)	(1)	(1)
(0)	Unsure	(0)	(0)	(0)	(0)

What is value of the Source(s) ' information? (Circle response) в.

(5)	Major significance	(5)	(5)	(5)	(5)
(4)	High value	(4)	(4)	(4)	(4)
(3)	Of value	(3)	(3)	(3)	(3)
(2)	Low value	(2)	(2)	(2)	(2)
(1)	No value	(1)	(1)	(1)	(1)

NOT RELEASABLE TO FOREIGN NATIONALS LIMITED DISSEMINATION STAR GATE

SG1A