-SEGNET

PAG-TA-1082-SL



DEFENSE INTELLIGENCE AGENCY

SPECIAL ACTIVITY REPORT PROJECT NO. 94-244-0 (U)

11 JULY 1994

HOFORK

STAR GATE

This document is made available through the declassification efforts and research of John Greenewald, Jr., creator of:

The Black Vault



The Black Vault is the largest online Freedom of Information Act (FOIA) document clearinghouse in the world. The research efforts here are responsible for the declassification of hundreds of thousands of pages released by the U.S. Government & Military.

Discover the Truth at: http://www.theblackvault.com

- DEGRET

SPECIAL ACTIVITY REPORT

PROJECT NO. 94-244-0 (U)

SHORT TITLE: PAG-TA-1082-SL

This document was prepared by the
Technology Assessment and Support Activity
Office for Ground Forces
Directorate for Military Assessments
National Military Intelligence Production Center
Defense Intelligence Agency

Date of Project 6 June 1994

PRODUCTION REQUIRES
APPROVAL OF ORIGINATOR
OR HIGHER DOD AUTHORITY

FURTHER DISSEMINATION
ONLY AS DIRECTED BY DIA/PAG
OR HIGHER DOD AUTHORITY

LIMITED DISSEMINATION

CLASSIFIED BY MULTIPLE SOURCES DECLASSIFY ON OADR

NOT RELEASABLE TO FOREIGN NATIONALS STAR GATE

Approved For Release 2000/08/08 : CIA-RDP96-00789R002700170001-4

(U) PREFACE:

SG1H (S/NF/SG/LIMDIS) The Special Activity Report is part of SG1H (S) taskings SG1H SG1H The information provided in this report was SG1H

generated by PAG-TA employing remote viewing (RV) methodologies.

(S/NF/SG/LIMDIS) The data provided in this project concentrated on a target viewed by a beacon person. The results were forwarded to via secure fax on 15 June 1994. The evaluation feedback is at Appendix B. SG1H SG1H

(S/NF/SG/LIMDIS) The methodology used in this activity is exploratory. Results should not be considered as stand-alone; but used or evaluated in conjunction with other proven data sources (HUMINT, SIGINT, IMAGERY, OPEN SOURCE, and/or MASINT). Generic data (e.g., general shapes) are more reliable than specific data (e.g. dimensions, names).

NOT RELEASABLE TO FOREIGN NATIONALS LIMITED DISSEMINATION STAR GATE

UNCLASSIFIED

CONTENTS

	PAGE							
PREFACE	i							
DATA SUMMARIES	1							
SKETCHES	2a							
APPENDICES								
APPENDIX A (Tasking Sheet)	A-1							
APPENDIX B (Target)	B-1							
APPENDIX C (Evaluation Feedback)	C-1							

SPECIAL ACTIVITY REPORT PROJECT NO. 94-244-0

(U) <u>DATA SUMMARIES</u>:

(S/NF/SG/LIMDIS) Following are the perceived highlights from each source.

- (S/NF/SG/LIMDIS) Source A:
- The target site is at a land water interface location. There is high, dry, arid, and rough or rugged terrain and cavern like areas constructed of old stone in a hot climate. Planes are near this location. A semi-circular object shaped like an umbrella exists with a hole in the center or top (skyward) which reveals light or sunlight and has long extensions, possibly consisting of a type of rope. Please refer to the attached sketch (sketch a). Something or someone moves from a high to a low position. Hands of a man move downward over a rope extension from the high point to the low point. There is a sudden impact. I am under the impression that this activity could be used for a type of search or rescue mission and it is an adventurous experience which can be very exciting or exhilarating. Communications are included in this scenario. The letter "Q" and the name Louis Armstrong came to mind, who invented frequency modulation defined as electronics or radio. In summary, someone goes through a large hole, possibly out of an airplane and perhaps parachutes to the surface.
- -- Directly following this session, I discovered that men at Utah Beach in Normandy had parachuted this morning from planes off the cliffs onto the American cemetery below, one of them injured his back. The target reminds me of this type of activity and I hope I have not confused "today's imagery.
 - (S/NF/SG/LIMDIS) Source B:
- -- The target is a location know for its geological and/or topographical characteristics. It is something that is

REPRODUCTION REQUIRES APPROVAL OF ORIGINATOR OR HIGHER DOD AUTHORITY

FURTHER DISSEMINATION ONLY AS DIRECTED BY DIA/PAG OR HIGHER DOD AUTHORITY

CLASSIFIED BY MULTIPLE SOURCES DECLASSIFY ON OADR

1

NOT RELEASABLE TO FOREIGN NATIONALS
STAR GATE
LIMDIS

CONORE

"in the ground" and has a name associated with earth, or earthrelated processes. This is an old place; it feels old (sketch b).

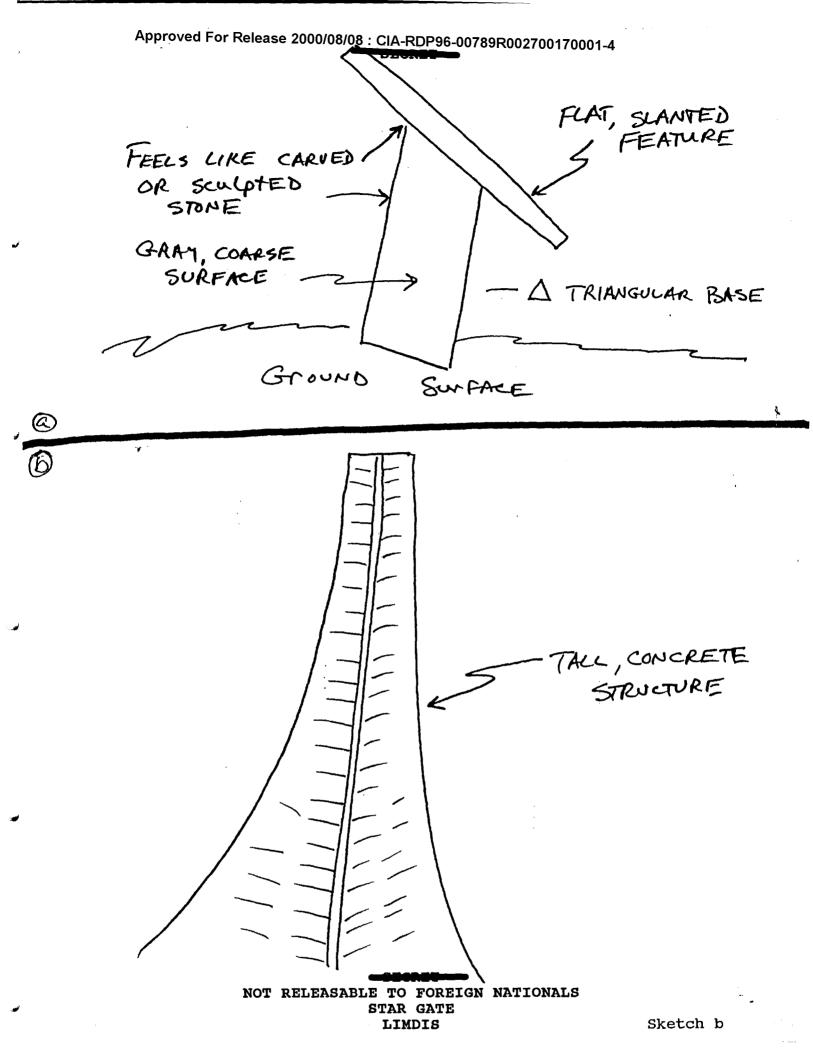
- -- There is weathered and stained sandstone (natural and shaped into building blocks). There are oddly shaped rock, stone or cement figures scattered around (sketch c). Portions/features at the target locations appear at times to be almost a reverse image i.e., like an x-ray.
- -- There is an abundance of exposed rock; flat surface which are jagged and not smooth, reminiscent of a cut bank or cliff face.
- -- There are odd images i.e. odd curves, swirls and angles. It's appearance is almost surrealistic. There is a zigzag ladder or walk way which extends for a great distance (like the ladder on a fire tower or apartment building (sketch b).
- -- There are stacks of similarly shaped objects; squares with criss-crosses on the sides. There is a series of wooden posts or pilings (sketch d).
- -- The vegetation here is very coarse and heavy, i.e. shrubs vs. grass, etc. A band is playing nearby and people are dancing to the music.
 - (S/NF/SG/LIMDIS) Source C:
- -- The site seemed to be crowded. There were people walking down a narrow "ramp" and they were dressed casually and looked serious. These people were outside and it was warm.
- -- There were lots of animals at the site. The animals were outside sitting.
- -- There was one area that was isolated and this area had low rolling green hills with several small structures spread apart sitting on the land.

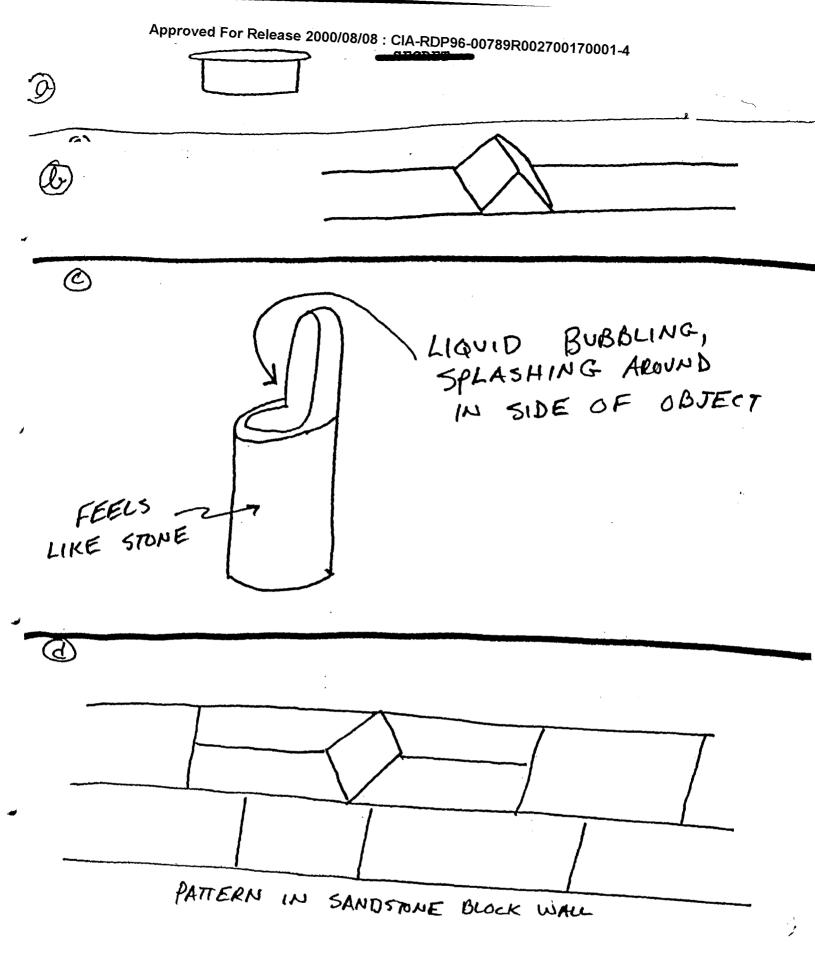
2

NOT RELEASABLE TO FOREIGN NATIONALS STAR GATE LIMDIS

NOT RELEASABLE TO FOREIGN NATIONALS STAR GATE LIMDIS

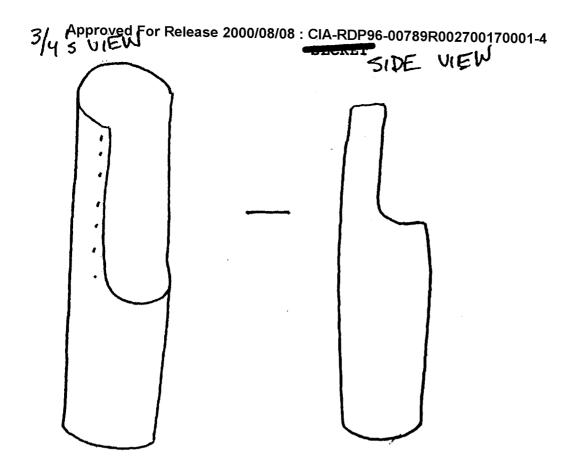
Sketch a



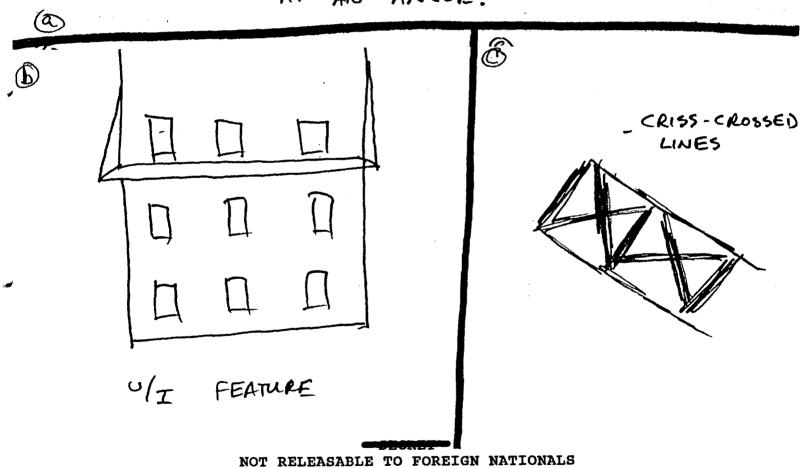


NOT RELEASABLE TO FOREIGN NATIONALS
STAR GATE
LIMDIS

Sketch c



BLACK, METAL; STICKING IN THE GROUND AT AN ANGLE.



NOT RELEASABLE TO FOREIGN NATIONALS STAR GATE LIMDIS

Sketch d

UNCLASSIFIED

APPENDIX A

TASKING SHEET

TASKING SHEET

		SOURCE NO:
		DATE: 06 Jun 94
		suspense: 07 Jun 94
		1600 Hrs
1.	PROJECT NUMBER: 94-244-0	
2.	METHOD/TECHNIQUE: Method of Ch	noice
	· · · · · · · · · · · · · · · · · · ·	
3.	BACKGROUND:	
4.	ESSENTIAL ELEMENTS OF INFORMATION:	
	Access and describe target.	
5.	COMMENTS:	

UNCLASSIFIED

APPENDIX A

UNCLASSIFIED

APPENDIX B

TARGET



Date: 940606 Monday: 10:30 - 11:00 Exercise done by

Location: Lorton Prison Facility, Lorton, VA

Weather: Cloudy, Zero Wind, Visability: Good Temperature: 75 degrees

What we see here is a photograph of the exercise. There is a water tower at 2 oclock a guard tower at 6 oclock, prison barracks from left to right, a 10 foot fence with barb wire and razor blades attached in a circular maner. A guard is in the tower with a shotgun there are prisoners moving in and out of the barrack facilities, cars/trucks are passing behind me on route 123, to the left not shown on this picture is a prisoner on this side of the fence feeding a cat, a Sgt security guard come up in a pick-up truck and asked what Charlie and I were doing there.

NOT RELEASABLE TO FOREIGN NATIONALS LIMITED DISSEMINATION STAR GATE

APPENDIX B

Approved For Release 2000/08/08 : CIA-RDP96-00789R002700170001-4

APPENDIX C

EVALUATION FEEDBACK

Tarana a

94-244-0

PROJECT NO. 74-10:30-11:00
DATE OF PROJECT & JUNE 10:30-11:00
A.M.

The following is an evaluation form for the project you reviewed. Please complete this form and return to chief, Technology Assessment Schief, Technology As

PROJECT EVALUATION FEEDBACK

SG1J

A. Is the information accurate? (Circle response)

الله العربي مد

Categories	Source A	source B	source <u>C</u>
Yes (true)	(1)	(1)	(1)
May be true	(2)	(2)	(2)
Possibly true	(3)	((3))	(3)
но	(4)	(4)	(4)
Possibly not true	(5)	(5)	(5)
Unsure	(6)	(6)	(6)

B. What is value of the Source(s)' information? (Circle response)

Major significance	(1)	(1)	(1)
High value	(2)	(2)	(2)
Of value	(3)	(3)	(3)
Low value	(4)	(4)	(4)
No value	(5)	(5)	(5)

UNCLASSIFIED WHEN BLANK

NOT RELEASABLE TO FOREIGN MATIONALS LIMITED DISEXMINATION STAR GATE

APPENDIX C

Rationale for source evaluation. Provide rationale/analysis which led to your evaluation or responses provided above. Include confirmatory/new confirmatory data and whether collection requirements are currently validated/tusked to either obtain or verify such data. Please provide your written evaluation by source.

(S/NF/SG/LIMDIS)

Source A:

I do not see any description of this area which may be helpful. Sketch(a) Umbrella may be the guard tower with the guard moving around the tower. Airplane could be landing/taking off from National/Dulles airports.

Source B:

This target is know for its geological and topographic characteristics as it is the Lorton Federal Prison and I guess a place like that would feel old. The fire tower could be the guard tower which has a ladder to the top for the guard. It would be highly unlikely for people to be dancing to the music here. Sketch B drawing (b) The tall concrete structure may be the tall water tower approx 1 mile away.


(S/NF/SG/LIMDIS)

Source C:

Site is crowed. Prison is full of prisoners moving back & forth between buildings. Casually dressed is true of prison dress and a prisoner does look serious and it was a warm day. One prisoner was feeding a cat outside by the fence. It must be noted that there was not a lot of animals in this area. This area is isolated and does have low rolling green hills with several small structures spread apart sitting in different types of confinement locations thru-out the prison complex.
Sketch C drawing (d) Could be the barb wire fence I was looking thru at the

guard tower and prison barracks to include the prisoners moving about.

SG1I



SG1H

7 Mar. 1- Wall 14

1000

UNCLASSIFIED WHEN BLANK

NOT RELEASABLE TO FOREIGN NATIONALS LIMITED DISSEMINATION STAR GATE