

DEFENSE INTELLIGENCE AGENCY

SPECIAL ACTIVITY REPORT PROJECT NO. 93-215-P(U)

JANUARY 1994

PAG-TA-1086-SL

CIFUROL מסיכור LIMDIS

STAR GATE

This document is made available through the declassification efforts and research of John Greenewald, Jr., creator of:



The Black Vault is the largest online Freedom of Information Act (FOIA) document clearinghouse in the world. The research efforts here are responsible for the declassification of hundreds of thousands of pages released by the U.S. Government & Military.

Discover the Truth at: http://www.theblackvault.com

SPECIAL ACTIVITY REPORT

PROJECT NO. 93-215-P (U)

SHORT TITLE: PAG-TA-1086-SL

This document was prepared by the Technology Assessment and Support Activity Office for Ground Forces Directorate for Military Assessments National Military Intelligence Production Center Defense Intelligence Agency

> Date of Project 16 November 1993

PRODUCTION REQUIRES APPROVAL OF ORIGINATOR OR HIGHER DOD AUTHORITY

لو

FURTHER DISSEMINATION ONLY AS DIRECTED BY DIA/PAG OR HIGHER DOD AUTHORITY

LIMITED DISSEMINATION

CLASSIFIED BY MULTIPLE SOURCES DECLASSIFY ON OADR

- OBONST

NOT RELEASABLE TO FOREIGN NATIONALS Approved For Release 2000/08/08 CIA-RDP96-00789R002800160001-4

(U) <u>PREFACE</u>:

SG1H

(S/NF/SG/LIMDIS) The Special Activity Report is the first part in a series of taskings

SG1H SG1H was generated by PAG-TA employing remote viewing (RV) methodologies.

(S/NF/SG/LIMDIS) The data provided in this project concentrated on a target viewed by a beacon person. The results were forwarded for the via secure fax. The secure via secure fax. The secure via secure fax. SG1H

(S/NF/SG/LIMDIS) The methodology used in this activity is exploratory. Results should not be considered as stand-alone; but used or evaluated in conjunction with other proven data sources (HUMINT, SIGINT, IMAGERY, OPEN SOURCE, and/or MASINT). Generic data (e.g., general shapes) are more reliable than specific data (e.g. dimensions, names).

THEREE NOT RELEASABLE TO FOREIGN NATIONALS LIMITED DISSEMINATION Approved For Release 2000/08/08TARIGATE CIA-RDP96-00789R002800160001-4

CONTENTS

	<u>PAGE</u>
PREFACE	i
DATA SUMMARIES	1
SKETCHES	3 a

APPENDICES

APPENDIX	A	(Tasking Sheet)	A-1
APPENDIX	в	(Target)	B-1
APPENDIX	С	(Evaluation Feedback)	C-1

SPECIAL ACTIVITY REPORT PROJECT NO. 93-215-P

(U) <u>DATA SUMMARIES</u>:

(S/NF/SG/LIMDIS) Following are the perceived highlights from each source.

- (S/NF/SG/LIMDIS) Source A:

-- The target is outside with uneven terrain and has the color bright green at the site. Water can be found in the vicinity. The site is busy and active. There are transportation vehicles/cars moving at a very fast rate on a roadway or through a thoroughfare and people are present (sketch 3a). A high, tall, and large lattice-work structure is to the right which has support beams and is near a rocky area (sketch 3b, c, & d). A bridge and tunnels may be found in the vicinity. An object shaped like a wheel consisting of industrial metal or steel and is turning around in motion (sketch 3e). Although the target site itself if transient, people may live around the outlying area.

- (S/NF/SG/LIMDIS) Source B:

-- The target occurs within a location that appears sunken below the surrounding terrain. The terrain downslopes towards the target, sometimes steeply, and these slopes have a heavy cover of low vegetation (sketch 3f). It is very damp within the vicinity of the target and feels "overcast" here.

-- The target consists of an arched structure which is constructed of stone blocks (sketches 3g & h). This structure is perceived to be "historic"; that is, late colonial/pre-Civil War in origin. There has been some sort of movement associated with

REPRODUCTION REQUIRES APPROVAL OF ORIGINATOR OR HIGHER DOD AUTHORITY

FURTHER DISSEMINATION ONLY AS DIRECTED BY DIA/PAG OR HIGHER DOD AUTHORITY

CLASSIFIED BY MULTIPLE SOURCES DECLASSIFY ON OADR

1

this structure in the past relating to transportation (sketch 3g). It does not feel as if a road passes under this arch, but rather a linear trough-like depression reminiscent of a ditch or canal that has become dysfunctional and is no longer used for its original purposed. It is perceived as if portions of the sides of this trough-like feature are also of stone blocks.

-- There is the concept of "pumping action" associated with the target. There is also the concept of this location once being a "monitoring point" along a larger network. There are also chains present as well as a series of wavy, parallel lines.

-- I sense that people can walk over the top of this structure as well as under it. The area below the archway is damp and "dirty" and feels difficult to walk through at times.

-- There is a truncated structure spatially associated with the first structure. It has a walkway leading up to a doorway and the structure itself appears to "blend" into, or is partially covered by, the downsloping terrain. This second structure feels "younger" than the first. There are people walking past this second structure but I feel that access into it is limited.

-- There is a tall object within the vicinity of these structures. It has the feeling of being a column, but there is something additional to its makeup. The "column" itself appears to stand alone, yet there is an irregularly shaped feature which is associated with the top. It is hard to ascertain because of the very large trees surrounding this object. The top appears to "blend in" with the overhanging tree limbs.

-- There is a feeling of a "man and a horse" associated with this target.

-- A rapidly spinning "disc" sometimes occurs on the site. However, the odd thing is that the orientation of the "disc" is vertical and rapidly passes.

-- There is a dark red-brown color associated with the site. It is somehow associated with the "natural" aspect of the site.

-- The word "WASHINGTON", or "WASHINGTON era" feels associated with this target; not the district itself per se, but some other association; maybe the name of the target site, or a namesake concept.

2

Approved For Release 2000/08/08 LUNALS

-- I feel that at some point in time, this target was associated with the concept of military i.e. logistically or part of a larger scheme or plan.

- (S/NF/SG/LIMDIS) Source C:

÷ť

_ *

Ĵ

-- I felt that I was first outside and I could see a large "X" (sketch 3j). There were long slender "lines" or "poles" and men were behind or beside these "lines" or "poles" (sketch 3k). Objects associated with the site were large and slender but one object came up and formed a semi-circle (sketch 31).

-- There was a structure that was dome-like associated with the site. This structure could be somewhat underground and it reminded me of a tunnel (sketch 3m).

-- Overall, dark colors (black and brown) were associated with the site. A lot of motion was associated with the site. Vehicles are associated with the site (sketch 3n).

-- At one point, I could see big square objects lined up and they were sitting on a rail. I then could see an object that was formed like a big "star" (sketch 30).

-- Water was near the site. An access road was near the site.

-- "AAA" were letters I could see associated with the site (sketch 3p).

-- The word "Jackson" phonetically surfaced.

-- Large exotic animals were somehow associated with the site.

-- Overall, I had the feeling that men were working at the site but then I had the feeling that when people come here, they come with a purpose in mind. At first I had the feeling that the site was somewhat isolated but that it can get very busy here.

- (S/NF/SG/LIMDIS) Control Person:

-- The target is large and has many pillars that line the upper level going around the large room below. At the top center there is a roundish opening with what looks like stained glass, because there are many colors. The target is a place for thinking or contemplation (sketch 3q).

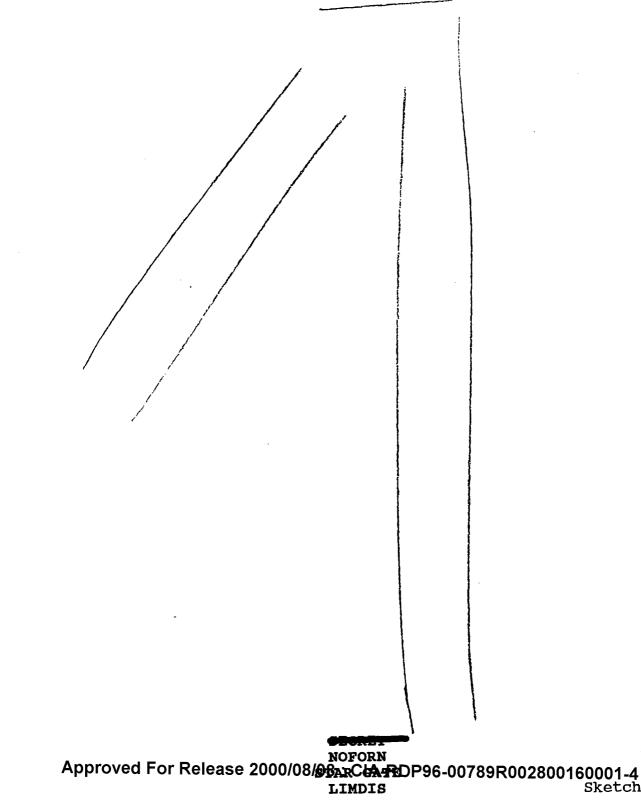
3


Ì

Approved For Release 2000/08/ LIMDIS


stice work & sourcline

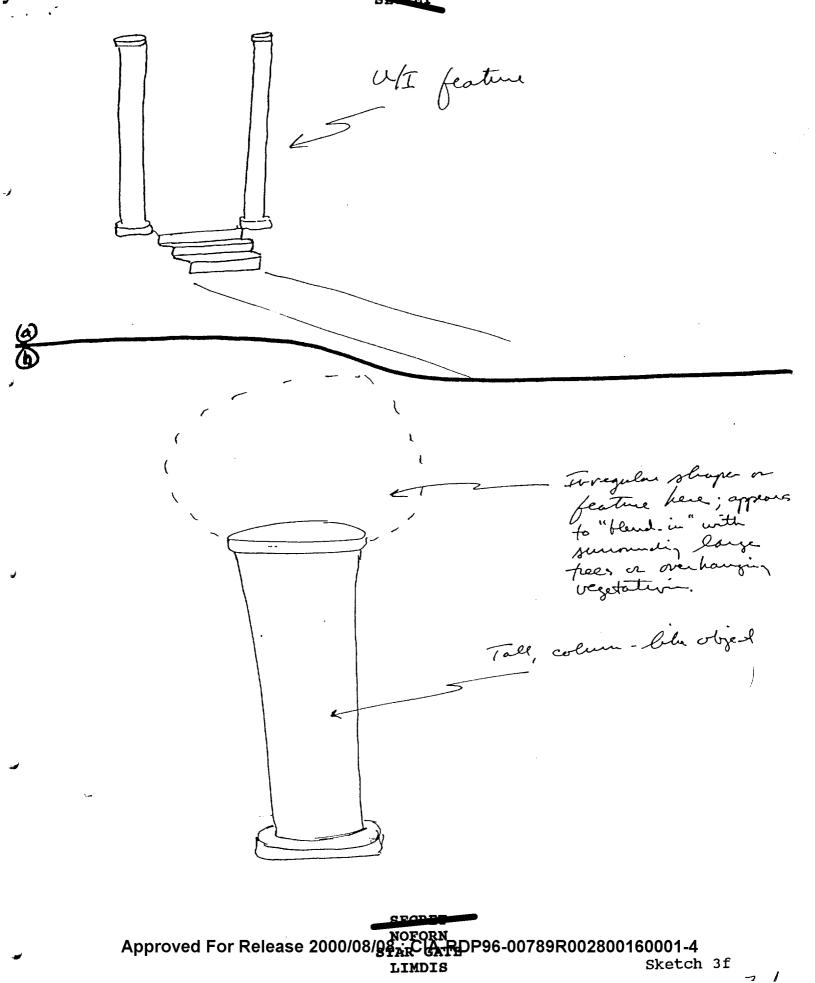
-)






Structure with support IOFORN Release 2000/08/08AR ADP96-00789R002800160001-4 Approved Sketch 3d LIMDIS







- Jon volume

K

N

Ling

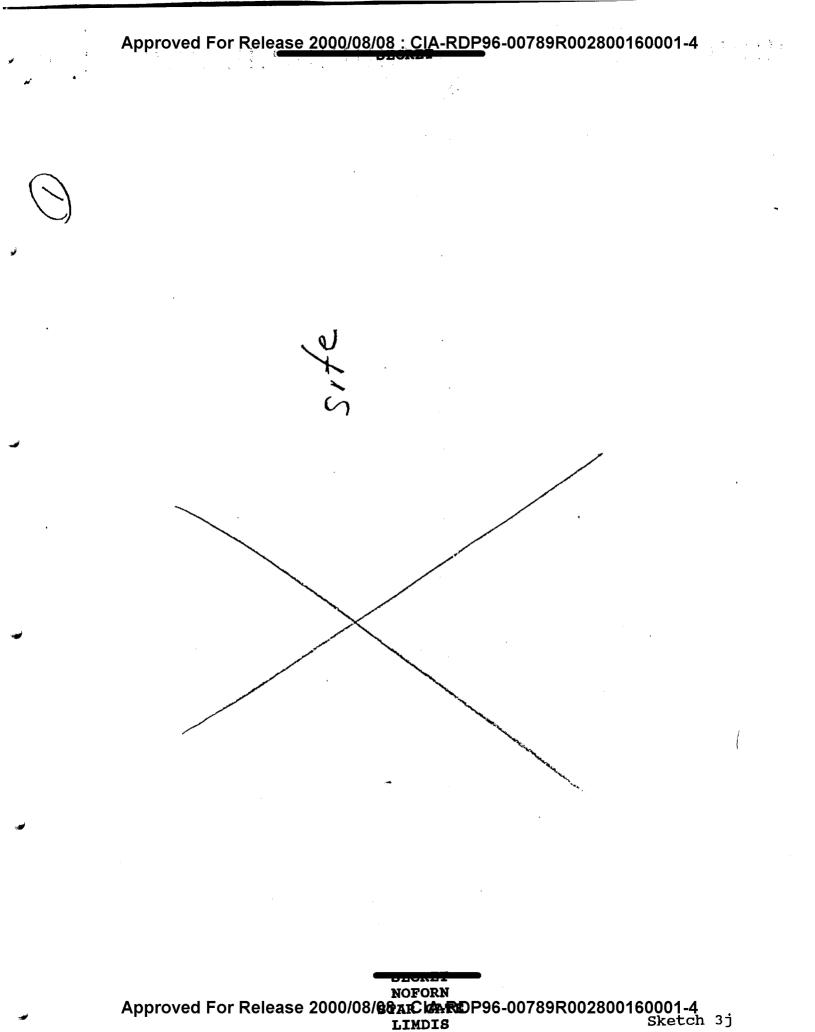
ת

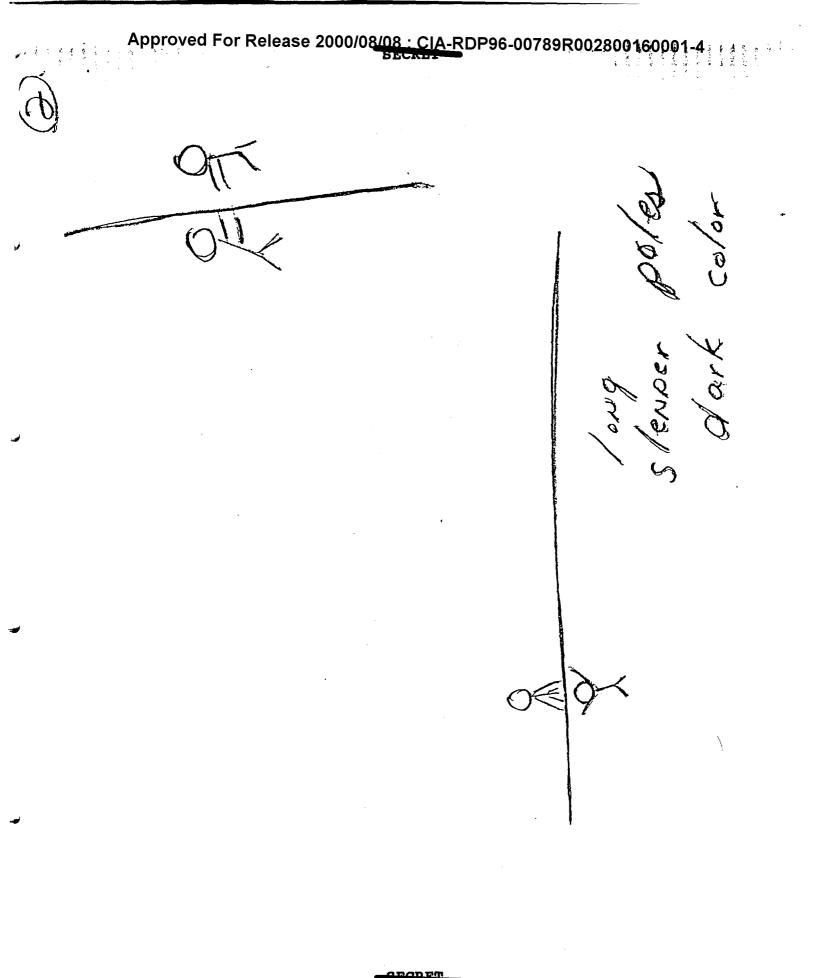
5

-¥


NOFORN Approved For Release 2000/08:09 R CLAREDP96-00789R002800160001-4 LIMDIS Sketch 3h


Approved For Release 2000/08/08-CIA-RDP96-00789R002800160001-4 Junser Steep Heavy cover mincated Structure walkway Linean trongh - like feature; 1.e. ditch or coural. Damp and muddy. \odot N/I objects - pener of wavery parallel lin 6 - U/I object 3 D. U/I object r NOFORN Approved For Release 2000/08/08r GMrRDP96-00789R002800160001-4 Sketch 3i LIMDIS 1

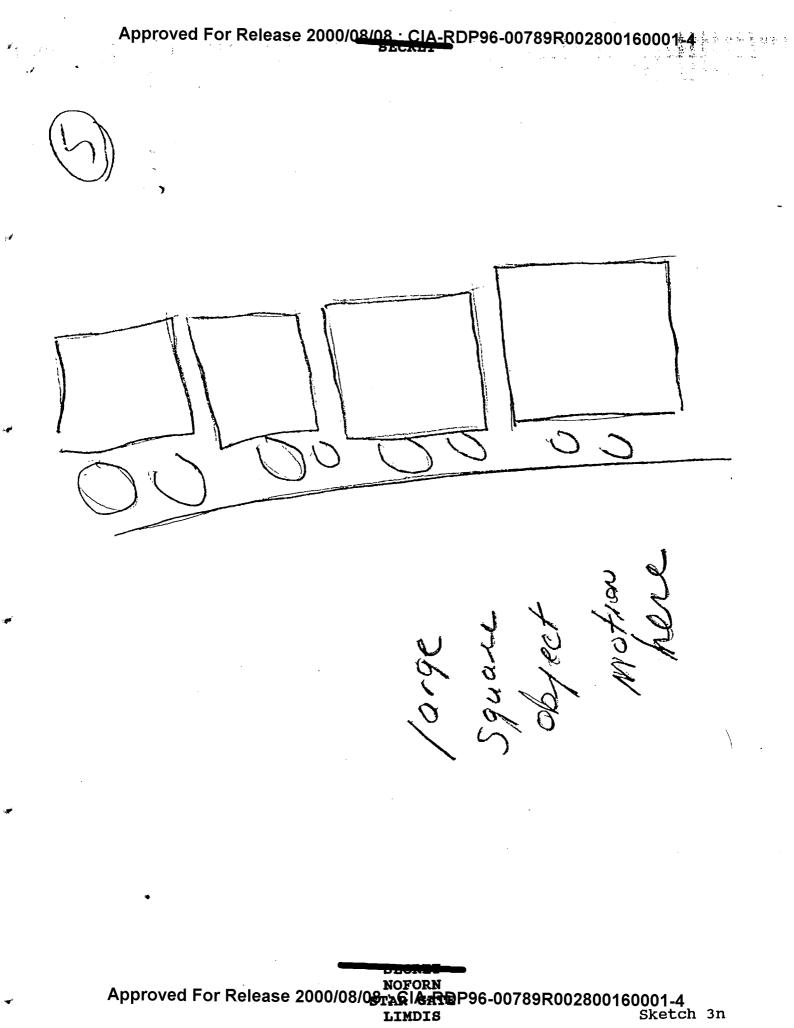





Approved For Release 2000/08/@TAICIGARDP96-00789R002800160001-4 LIMDIS Sketch 3k






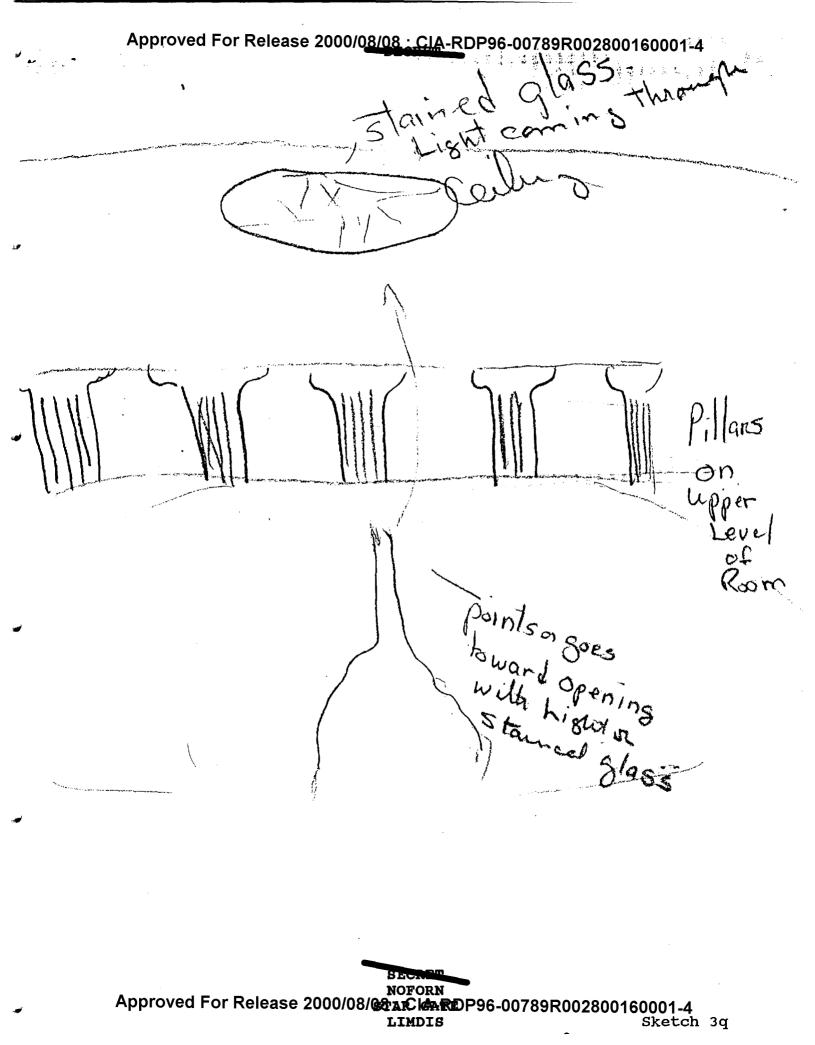


 \cap





Approved For Release 2000/08/68 AFC KARDP96-00789R002800160001-4 LIMDIS Sketch 3p



APPENDIX A

TASKING SHEET

- 12

TASKING SHEET

SOURCE	NO:		
SOURCE	NO:		

DATE: 16 Nov 93

SUSPENSE: 16 Nov 93

<u>1600 Hrs.</u>

1. PROJECT NUMBER: _____93-215-P

2. METHOD/TECHNIQUE: <u>Method of Choice</u>

3. BACKGROUND:

4. ESSENTIAL ELEMENTS OF INFORMATION: ______Access and describe target.

5. COMMENTS: _____

APPENDIX B

TARGET

Approved For Release 2000/08

IMAGE MESSAGE TRANSMISSION

DATE: 93	31	11	6
----------	----	----	---

TIME: 0900-0930

DAY : Tuesday

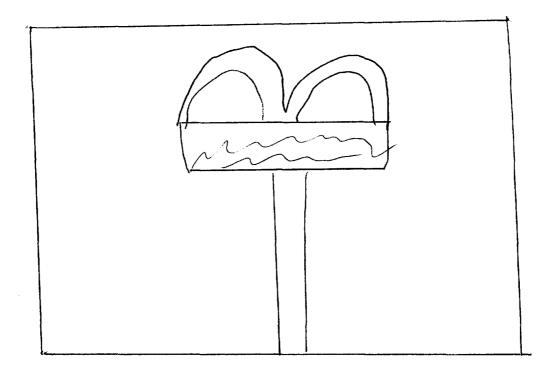
LOCATION: Highway Interchange 85%0 in Crestview Florida

WEATHER: 70 deg, 0 Wind, and Cloudy

CONDITIONS: A lot of traffic going and coming, had just eaten breakfast

PHOTOGRAPH: Two were taken, Numbers 6 & 7


SUBJECT: A large MCDONALD"s sign



SG1I



TELECOMMUNICATIONS SPECIALIST



NOFORN Approved For Release 2000/08/08 GATE: Approved For Release 2000/08/08 GATE:

APPENDIX C

EVALUATION FEEDBACK

SHORES

PROJECT EVALUATION FEEDBACK

PROJEC	T NO.	<u>43-</u>	215-93	5
DATE C	OF PROJECT	16	NOU 93	_
EVALUA	ATOR _			
		-		

SG1J The following is an evaluation form for the project you reviewed. Ficase complete this form and return to Chief, Technology Assessment SG1 and Support Activity.

A. Is the information accurate? (Circle response)

<u>Cate</u>	gories	Source <u>A</u>	Source <u>B</u>	Source <u>C</u>	Control <u>Person</u>
(5)	Yes (true)	(5)	(5)	(5)	(5)
(4)	May be true	(4)	((4))	(A)AI	(4)
(3)	Possibly true	(3)	(3)	(3)	(3)
(2)	Possibly not true	(2)	(2)	(2)	(2)
(1	No	(1)	(1)	(1)	(1)
(0)	Unsure	(0)	(0)	(0)	(0)

.

в.	What is value of the	Source(s)'	information?	(Circle resp	onse)
(5)	Major significance	(5)	(5)	(5)	(5)
(4)	High value	(4)	((4))	(4)	(4)
(3)	Of value	(3)	(3)	(3)	(3)
(2)	Low value	(2)	(2)	(2)	(2)
(1)	No value	(1)	(1)	(1)	(1)

NOT RELEASABLE TO FOREIGN NATIONALS LIMITED DISSEMINATION Approved For Release 2000/08/00ARCFATEDP96-00789R002800160001_4 (CLASSIFIED WHEN FILLED IN) SG1H

PROJECT EVALUATION FEEDBACK

PROJECT NO. DATE OF PROJECT 19 EVALUATOR

The following is an evaluation form for the project you reviewed. PleaseSG1 complete this form and return to Chief, Technology Assessment and Support Activity.

Is the information accurate? (Circle response) Α.

<u>Catego</u>	<u>ories</u>	Source <u>A</u>	Source <u>B</u>	Source <u>C</u>	Control <u>Person</u>
(5) Y	Yes (true)	(15)	(5)	(5)	(5)
(4) M	May be true	(4)	((4))	(4)	(4)
(3) E	Possibly true	(3)	(3)	(3)	(3)
(2) H	Possibly not true	(2)	(2)	(2)	(2)
(1 1	•	(1)	(1)	(1)	
(0) t	Unsure	(0)	(0)	(0)	(0)

В.

What is value of the Source(s)' information? (Circle response)

(5)	Major significance	(5)	(5)	(5)	(5)
(4)	High value	(4)	(4)	(4)	(4)
(3)	Of value	(3)	(3)	(3)	(3)
(2)	Low value	(2)	(2)	(2)	(2)
(1)	No value	(1)	(1)	(1)	(1)

s m NOT RELEASABLE TO FOREIGN NATIONALS LIMITED DISSEMINATION Approved For Release 2000/08 00 ARCIATED P96-00789R002800160001-4 SG1H

FEGRET

PROJECT EVALUATION FEEDBACK

PROJECT NO. 93-215-PDATE OF PROJECT <u>1610093</u> EVALUATOR

The following is an evaluation form for the project you reviewed. PleaseSG11 complete this form and return to **second complete** Chief, Technology Assessment and Support Activity.

A. Is the information accurate? (Circle response)

Cate	<u>egories</u>	Source <u>A</u>	Source <u>B</u>	Source <u>C</u>	Control <u>Person</u>
(5)	Yes (true)	(5)	(5)	(5)	(5)
(4)	May be true	((4))	(4)	(4)	(4)
(3)	Possibly true	(3)	(3)	(3)	(3)
(2)	Possibly not true	(2)	(2)	(2)	(2)
(1	No	(1)	(1)	(1)	(1)
(0)	Unsure	(0)	(0)	(0)	(0)

B. What is value of the Source(s)' information? (Circle response)

د

(5) Major significance (5) (5) (5)(5) High value (4)(4)(4 (4 (3) (3) Of value (3)(3)(3) (2)Low value (2) (2)(2) (2)(1)No value (1)(1)(1)(1)

> ABORET NOT RELEASABLE TO FOREIGN NATIONALS LIMITED DISSEMINATION Approved For Release 2000/08/08 TARC CATE DP96-00789R002800160001-4 (CLASSIFIED WHEN FILLED IN)

SG1H



.

-SEGNET-NOT RELEASABLE TO FOREIGN NATIONALS STAR GATE LIMDIS

.